U.S. DEPARTMENT OF HOMELAND SECURITY Federal Emergency Management Agency National Flood Insurance Program



OMB No. 1660-0008 Expiration Date: November 30, 2022

ELEVATION CERTIFICATE Important: Follow the instructions on pages 1–9.

Copy all pages of this Elevation Certificate and all attachments for (1) community official, (2) insurance agent/company, and (3) building owner.

SECTION A - PROPERTY INFO	FOR INSURANCE	CE COMPANY USE		
A1. Building Owner's Name Kimberly R Lawrence	Policy Number:			
A2. Building Street Address (including Apt., Unit, Suite, an Box No. 145 Black Harbor Dr	Company NAIC	Number:		
City	State		ZIP Code	
Conway	South Car	rolina	29526	
A3. Property Description (Lot and Block Numbers, Tax Pa TMS: 113-20-01-053 / PIN: 320-02-04-0008 Black Water (D	al Description, etc	i.)	
A4. Building Use (e.g., Residential, Non-Residential, Addit	ion, Accessory, et	tc.) residential	l.	
A5. Latitude/Longitude: Lat. N 33° 53' 3.37" Long	, W 78° 54' 7.41"	Horizonta	Datum: NAD 1927	NAD 1983
A6. Attach at least 2 photographs of the building if the Cer	tificate is being us	(2)		=
A7. Building Diagram Number 1B				
A8. For a building with a crawlspace or enclosure(s):				
	16	319.00 sq ft		41
b) Number of permanent flood openings in the crawlsp			above adjacent grade	N/A
c) Total net area of flood openings in A8.b	N/A sq in			
d) Engineered flood openings? Yes No				
A9. For a building with an attached garage:				
a) Square footage of attached garage	441.00 sq ft			
b) Number of permanent flood openings in the attache	d garage within 1	0 foot above adj	acent grade N/A	
c) Total net area of flood openings in A9.b	N/A sqi	n		
d) Engineered flood openings?				
SECTION B - FLOOD INSU	RANCE RATE N	MAP (FIRM) INF	ORMATION	
B1. NFIP Community Name & Community Number	B2. County N	STREET WAS ADDRESSED BY STREET	SCHOOL STATE	State
Horry County 450104	Horry	County	So	uth Carolina
		B8. Flood Zone(s)	B9. Base Flood Eleva (Zone AO, use Ba	tion(s) se Flood Depth)
CONTRACTOR OF THE PROPERTY OF	23-1999	AE	17	
B10. Indicate the source of the Base Flood Elevation (BFE FIS Profile FIRM Community Determined B11. Indicate elevation datum used for BFE in Item B9: B12. Is the building located in a Coastal Barrier Resources	Other/Source	ce:	Other/Source:	
THE PART OF THE PA	S DOPA	vaeutiose v.M.C.5255155173175455	ersen val 200 oktober er strukter (1921) 1930 (1931) (1932) (1932)	<u></u>
FEMA Form 086-0-33 (12/19) Replac	es all previous en	litions		Form Page 1 of 6

MPORTANT: In these spaces, copy the corresponding information from Section A. Building Street Address (including Apt., Unit, Suite, and/or Bldg. No.) or P.O. Route and Box No. 145 Black Harbor Dr			FOR INSURANCE COMPANY US Policy Number:		
SECTION	C - BUILDING ELEVATION INFORMAT	TION (SURVEY RE	QUIR	ED)	
C1. Building elevations are based of		ding Under Constru	ction*	X Finish	hed Construction
C2. Elevations - Zones A1-A30, A	I be required when construction of the buildi E, AH, A (with BFE), VE, V1–V30, V (with B according to the building diagram specified eal-Time Network Vertical Datum:	FE), AR, AR/A, AR/A in Item A7. In Puerto	AE, AR	/A1-A30, A	AR/AH, AR/AO. meters.
	for the elevations in items a) through h) belo	w.			
	VD 1988 Other/Source:	N==			
Datum used for building elevati	ons must be the same as that used for the E	SFE.	Ch	eck the me	asurement used
a) Top of bottom floor (including	g basement, crawlspace, or enclosure floor)	18.2	x feet	meters
b) Top of the next higher floor			N/A	☐ feet	meters
c) Bottom of the lowest horizon	ntal structural member (V Zones only)	6	N/A	☐ feet	meters
d) Attached garage (top of sla	ALL THE PROPERTY OF THE PARTY O		17.0	X feet	meters
e) Lowest elevation of machine	ery or equipment servicing the building t and location in Comments)	0	N/A	☐ feet	☐ meters
f) Lowest adjacent (finished) of	71 U.S. N. CRID. 6: 255-4	-	16.7	X feet	meters
A 888 H W 5	Proposed Sec. 11. Interest Characteristic Control of the Control o	X	17.0	⊠ feet	meters
 g) Highest adjacent (finished) h) Lowest adjacent grade at lo structural support 	west elevation of deck or stairs, including	Ti .	17.2	⊠ feet	☐ meters
	TWO A CONTROLLED TO A STREET OF THE CASE O	T			
This certification is to be signed and	N D – SURVEYOR, ENGINEER, OR ARC sealed by a land surveyor, engineer, or arc	hitect authorized by	law to	certify elev	ation information
This certification is to be signed and I certify that the information on this statement may be punishable by fin Were latitude and longitude in Secti	U G MX W E	hitect authorized by rpret the data availa- tion 1001.	law to ble. I ui	certify elev	that any false
This certification is to be signed and I certify that the information on this statement may be punishable by fin Were latitude and longitude in Secti Certifier's Name	sealed by a land surveyor, engineer, or arc Certificate represents my best efforts to inter e or imprisonment under 18 U.S. Code, Sec	hitect authorized by rpret the data availa- tion 1001.	law to ble. I ui	certify elev	that any false
This certification is to be signed and I certify that the information on this statement may be punishable by fin Were latitude and longitude in Secti Certifier's Name Kenneth D. Jordan	sealed by a land surveyor, engineer, or arc Certificate represents my best efforts to inter e or imprisonment under 18 U.S. Code, Sec on A provided by a licensed land surveyor? License Number	hitect authorized by rpret the data availa- tion 1001.	law to ble. I ui	certify elev	that any false
This certification is to be signed and a certify that the information on this istatement may be punishable by fin Were latitude and longitude in Section Certifier's Name Kenneth D. Jordan Title President	sealed by a land surveyor, engineer, or arc Certificate represents my best efforts to inter e or imprisonment under 18 U.S. Code, Sec on A provided by a licensed land surveyor? License Number	hitect authorized by rpret the data availa- tion 1001.	law to ble. I ui	certify elevenderstand to	that any false
This certification is to be signed and a certify that the information on this statement may be punishable by fin Were latitude and longitude in Section Certifier's Name Kenneth D. Jordan Title President Company Name	sealed by a land surveyor, engineer, or arc Certificate represents my best efforts to inter e or imprisonment under 18 U.S. Code, Sec on A provided by a licensed land surveyor? License Number	hitect authorized by rpret the data availa- tion 1001.	law to ble. I ui	certify elevenderstand to	that any false e if attachments.
This certification is to be signed and a certify that the information on this is statement may be punishable by fin Were latitude and longitude in Section Certifier's Name Kenneth D. Jordan Title President Company Name K & R Land Surveyors Inc	sealed by a land surveyor, engineer, or arc Certificate represents my best efforts to inter e or imprisonment under 18 U.S. Code, Sec on A provided by a licensed land surveyor? License Number	hitect authorized by rpret the data availa- tion 1001.	law to ble. I ui	certify elevenderstand to	that any false e if attachments.
This certification is to be signed and a certify that the information on this statement may be punishable by fin Were latitude and longitude in Section Certifier's Name Kenneth D. Jordan Title President Company Name	sealed by a land surveyor, engineer, or arc Certificate represents my best efforts to inter e or imprisonment under 18 U.S. Code, Sec on A provided by a licensed land surveyor? License Number	hitect authorized by rpret the data availa- tion 1001.	law to ble. I ui	certify elevenderstand to	that any false e if attachments.
This certification is to be signed and a certify that the information on this istatement may be punishable by fin Were latitude and longitude in Section Certifier's Name Kenneth D. Jordan Title President Company Name K & R Land Surveyors Inc	sealed by a land surveyor, engineer, or arc Certificate represents my best efforts to inter e or imprisonment under 18 U.S. Code, Sec on A provided by a licensed land surveyor? License Number	hitect authorized by rpret the data availa- tion 1001.	law to ble. I ui	certify elevenderstand to	that any false e if attachments.
This certification is to be signed and a certify that the information on this istatement may be punishable by fin Were latitude and longitude in Section Certifier's Name Kenneth D. Jordan Title President Company Name K & R Land Surveyors Inc Address 312 Laurel Street	sealed by a land surveyor, engineer, or arc Certificate represents my best efforts to intere e or imprisonment under 18 U.S. Code, Sec on A provided by a licensed land surveyor? License Number 21936	thitect authorized by rpret the data availa- tion 1001. Yes	law to ble. I ui	certify elevenderstand to	that any false e if attachments.
This certification is to be signed and I certify that the information on this istatement may be punishable by fin Were latitude and longitude in Section Certifier's Name Kenneth D. Jordan Title President Company Name K & R Land Surveyors Inc Address 312 Laurel Street City	Sealed by a land surveyor, engineer, or arc Certificate represents my best efforts to interest or imprisonment under 18 U.S. Code, Secon A provided by a licensed land surveyor? License Number 21936	thitect authorized by repret the data availation 1001. Yes No	law to ble. I ui	certify elevenderstand to	that any false e if attachments.
This certification is to be signed and a certify that the information on this istatement may be punishable by fin Were latitude and longitude in Section Certifier's Name Kenneth D. Jordan Title President Company Name K & R Land Surveyors Inc Address 312 Laurel Street City Conway Signature	State South Carolina Date 09-10-2021	ZIP Code 29526 Telephone (843) 488-1804	law to ble. I un	certify elevenderstand to	e if attachments.
This certification is to be signed and a certify that the information on this statement may be punishable by fin Were latitude and longitude in Section Certifier's Name Kenneth D. Jordan Title President Company Name K & R Land Surveyors Inc Address 312 Laurel Street City Conway Signature Copy all pages of this Elevation Certifier Copy all pages of this Elevation Certifier Control of the certifier of the certifi	State South Carolina Date 09-10-2021 icate and all attachments for (1) community of	ZIP Code 29526 Telephone (843) 488-1804	law to ble. I un	certify elevenderstand to	e if attachments.
This certification is to be signed and a certify that the information on this istatement may be punishable by fin Were latitude and longitude in Section Certifier's Name Kenneth D. Jordan Title President Company Name K & R Land Surveyors Inc Address 312 Laurel Street City Conway Signature Copy all pages of this Elevation Certification Comments (including type of equipments)	State South Carolina Date 09-10-2021	ZIP Code 29526 Telephone (843) 488-1804	Ext.	certify elevenderstand to Check here	e if attachments.
This certification is to be signed and a certify that the information on this istatement may be punishable by fin Were latitude and longitude in Section Certifier's Name Kenneth D. Jordan Title President Company Name K & R Land Surveyors Inc Address 312 Laurel Street City Conway Signature Copy all pages of this Elevation Certification Comments (including type of equipments)	State South Carolina Date 09-10-2021 icate and all attachments for (1) community of enert and location, per C2(e), if applicable)	ZIP Code 29526 Telephone (843) 488-1804	Ext.	certify elevenderstand to Check here	e if attachments.
This certification is to be signed and a certify that the information on this istatement may be punishable by fin Were latitude and longitude in Section Certifier's Name Kenneth D. Jordan Title President Company Name K & R Land Surveyors Inc Address 312 Laurel Street City Conway Signature Copy all pages of this Elevation Certifications were determined using Research and the signature of the sig	State South Carolina Date 09-10-2021 icate and all attachments for (1) community of enert and location, per C2(e), if applicable)	ZIP Code 29526 Telephone (843) 488-1804	Ext.	certify elevenderstand to Check here	e if attachments.
This certification is to be signed and a certify that the information on this istatement may be punishable by fin Were latitude and longitude in Section Certifier's Name Kenneth D. Jordan Title President Company Name K & R Land Surveyors Inc Address 312 Laurel Street City Conway Signature Copy all pages of this Elevation Certifications were determined using Research and the signature of the sig	State South Carolina Date 09-10-2021 icate and all attachments for (1) community of enert and location, per C2(e), if applicable)	ZIP Code 29526 Telephone (843) 488-1804	Ext.	certify elevenderstand to Check here	e if attachments.

MOODTANT: In these cases are the common	anding information t	and Carllen A	ESS WOUR	
MPORTANT: In these spaces, copy the corresp Building Street Address (including Apt., Unit, Suite		DATE OF THE PERSON NAMED IN THE PERSON NAMED I	Charles and the control of the contr	NCE COMPANY US
145 Black Harbor D	r			>
Conway	State South Carolina	ZIP Code 29526	Company NA	IC Number
2			NOT RECUIRED	
SECTION E – BUILDING FOR 2	ZONE AO AND ZONE		NOT REQUIRED)	
For Zones AO and A (without BFE), complete Item complete Sections A, B,and C. For Items E1–E4, enter meters.				
 Provide elevation information for the following the highest adjacent grade (HAG) and the lov 	g and check the appropri vest adjacent grade (LA	riate boxes to show wh G).	ether the elevation	is above or below
 Top of bottom floor (including basement, crawlspace, or enclosure) is 	S	feet r	meters above	or Delow the HAC
 Top of bottom floor (including basement, crawlspace, or enclosure) is 	s 	feet [] r	neters 🔲 above	or below the LAG
2. For Building Diagrams 6–9 with permanent flo	ood openings provided	in Section A Items 8 a	nd/or 9 (see pages	1–2 of Instructions).
the next higher floor (elevation C2.b in the diagrams) of the building is		[] feet [] r	(A)	or below the HAG
E3. Attached garage (top of slab) is	>	feetr	neters above	or below the HAG
E4. Top of platform of machinery and/or equipme servicing the building is	nt	[] feet [] r	notors 🗆 above	or Delow the HAG
Section Committee Committe	1		and to be supported in the support of the support o	ACT IN THE PARTY OF THE PARTY OF THE SHOP
E5. Zone AO only: If no flood depth number is av- floodplain management ordinance? Yes	allable, is the top of the			
SECTION F - PROPERTY	OWNED (OD OWNED	'S DEDDESENTATIVE	EL CERTIFICATION	
Address	C	ity	State	ZIP Code
Signature	D	ate	Telephone	
Signature	D	ate	relephone	
Comments				
			☐ Check	here if attachments.
	1979 III 1971 1977	ue aditione		TOTAL PROPERTY OF THE

			Expiration bate. November 30, 202
MPORTANT: In these spaces, copy the co	orresponding information f	rom Section A.	FOR INSURANCE COMPANY US
Building Street Address (including Apt., Unit 145 Black Har	[P.O. Route and Box No.	Policy Number:
City	State	ZIP Code	Company NAIC Number
Conway	South Carolina	29526	
SEC	TION G - COMMUNITY INF	ORMATION (OPTIONAL)	
	ion Certificate. Complete the enter meters. taken from other documental	applicable item(s) and significant that has been signed	in below. Check the measurement and sealed by a licensed surveyor,
data in the Comments area below)		he source and date of the elevation MA-issued or community-issued BFE)
or Zone AO.			BANKANA BERTAMBAN KATANIAN AND PENDERANGAN PANDER PENDANGAN PENDANGAN PENDANGAN PENDANGAN PENDANGAN PENDANGAN
33. The following information (Items C	64–G10) is provided for comi	nunity floodplain manager	nent purposes.
G4. Permit Number	G5. Date Permit Issued	G6.	Date Certificate of Compliance/Occupancy Issued
G7. This permit has been issued for:	☐ New Construction ☐ S	ubstantial Improvement	
G8. Elevation of as-built lowest floor (included of the building:	ding basement)	fee	et meters Datum
S9. BFE or (in Zone AO) depth of flooding	at the building site:	fee	et meters Datum
G10. Community's design flood elevation:		fee	et meters Datum
ocal Official's Name		Title	
Community Name	7	Telephone	
Signature	Į.	Date	
Comments (including type of equipment and	location, per C2(e), if applica	able)	
			☐ Check here if attachments
EMA Form 086-0-33 (12/19)	Replaces all previo	us editions.	Form Page 4 o

BUILDING PHOTOGRAPHS

See Instructions for Item A6.

ELEVATION CERTIFICATE

OMB No. 1660-0008 Expiration Date: November 30, 2022

IMPORTANT: In these spaces, copy the corresponding information from Section A. FOR INSURANCE COMPANY USE Building Street Address (including Apt., Unit, Suite, and/or Bldg. No.) or P.O. Route and Box No. Policy Number: 145 Black Harbor Dr Company NAIC Number City State ZIP Code Conway South Carolina 29526

If using the Elevation Certificate to obtain NFIP flood insurance, affix at least 2 building photographs below according to the instructions for Item A6. Identify all photographs with date taken; "Front View" and "Rear View"; and, if required, "Right Side View" and "Left Side View." When applicable, photographs must show the foundation with representative examples of the flood openings or vents, as indicated in Section A8. If submitting more photographs than will fit on this page, use the Continuation Page.



Photo One Caption





FEMA Form 086-0-33 (12/19)

Photo Two Caption

Replaces all previous editions.

Clear Photo Two Form Page 5 of 6

BUILDING PHOTOGRAPHS

Continuation Page

OMB No. 1660-0008 Expiration Date: November 30, 2022

IMPORTANT: In these spaces, copy the corresponding information from Section A. FOR INSURANCE COMPANY USE Building Street Address (including Apt., Unit, Suite, and/or Bldg. No.) or P.O. Route and Box No. Policy Number: 145 Black Harbor Dr City State ZIP Code Company NAIC Number Conway South Carolina 29526


If submitting more photographs than will fit on the preceding page, affix the additional photographs below. Identify all photographs with: date taken; "Front View" and "Rear View"; and, if required, "Right Side View" and "Left Side View." When applicable, photographs must show the foundation with representative examples of the flood openings or vents, as indicated in Section A8.



Photo Three Caption

Right

Clear Photo Three



FEMA Form 086-0-33 (12/19)

Photo Four Caption

Left Replaces all previous editions.

Form Page 6 of 6

Clear Photo Four

U.S. DEPARTMENT OF HOMELAND SECURITY Federal Emergency Management Agency National Flood Insurance Program

OMB No. 1660-0008 Expiration Date: November 30, 2022

ELEVATION CERTIFICATEImportant: Follow the instructions on pages 1–9.

Copy all pages of this Elevation Certificate and all attachments for (1) community official, (2) insurance agent/company, and (3) building owner.

SECTION A - PROPERTY IN	FOR INSUF	RANCE COMPANY USE				
A1. Building Owner's Name	Policy Numl	per:				
Kimberly R Lawrence						
A2. Building Street Address (including Apt., Unit, Suite, a Box No.	Route and Company N	AIC Number:				
145 Black Harbor Dr						
City	ZIP Code					
Conway South Carolina 29526						
A3. Property Description (Lot and Block Numbers, Tax Parcel Number, Legal Description, etc.) TMS: 113-20-01-053 / PIN: 320-02-04-0008 Black Water Cove Lot 38						
A4. Building Use (e.g., Residential, Non-Residential, Addition, Accessory, etc.) residential						
A5. Latitude/Longitude: Lat. N 33° 53' 3.37" Lor	ng. W 78° 54' 7.41"	Horizontal Datum: 🔲 NAD 1	1927 🗵 NAD 1983			
A6. Attach at least 2 photographs of the building if the Ce	ertificate is being used to	obtain flood insurance.				
A7. Building Diagram Number1B						
A8. For a building with a crawlspace or enclosure(s):	ı					
a) Square footage of crawlspace or enclosure(s)	1619.0	00 sq ft	· ·			
b) Number of permanent flood openings in the crawls	space or enclosure(s) w	– ithin 1.0 foot above adjacent gra	ade N/A			
c) Total net area of flood openings in A8.b	N/A sq in					
d) Engineered flood openings? Yes X No	· ·					
A9. For a building with an attached garage:	441.00					
a) Square footage of attached garage	441.00 sq ft					
b) Number of permanent flood openings in the attach	ned garage within 1.0 foo	ot above adjacent grade N/A	.			
c) Total net area of flood openings in A9.b	N/A sq in					
d) Engineered flood openings? Yes No						
SECTION B - FLOOD INS	URANCE RATE MAP	(FIRM) INFORMATION				
B1. NFIP Community Name & Community Number	B2. County Name		B3. State			
Horry County 450104	Horry Co	unty	South Carolina			
B4. Map/Panel B5. Suffix B6. FIRM Index Date B7	Effective/ Zone	Flood B9. Base Flood E e(s) (Zone AO, use	levation(s) e Base Flood Depth)			
45051C 0370 H 09-17-2003 08	Revised Date 3-23-1999	AE 17	,			
B10. Indicate the source of the Base Flood Elevation (BFE) data or base flood depth entered in Item B9:						
☐ FIS Profile 区 FIRM ☐ Community Determine	· <u> </u>	·				
B11. Indicate elevation datum used for BFE in Item B9: [X NGVD 1929 ☐ NA	AVD 1988				
B12. Is the building located in a Coastal Barrier Resources System (CBRS) area or Otherwise Protected Area (OPA)? ☐ Yes 区 No						
Designation Date: CBRS OPA						
	_					

OMB No. 1660-0008 **ELEVATION CERTIFICATE** Expiration Date: November 30, 2022 IMPORTANT: In these spaces, copy the corresponding information from Section A. FOR INSURANCE COMPANY USE Building Street Address (including Apt., Unit, Suite, and/or Bldg. No.) or P.O. Route and Box No. Policy Number: 145 Black Harbor Dr City State ZIP Code Company NAIC Number Conway South Carolina 29526 SECTION C - BUILDING ELEVATION INFORMATION (SURVEY REQUIRED) ☐ Construction Drawings* ☐ Building Under Construction* C1. Building elevations are based on: Finished Construction *A new Elevation Certificate will be required when construction of the building is complete. C2. Elevations - Zones A1-A30, AE, AH, A (with BFE), VE, V1-V30, V (with BFE), AR, AR/A, AR/AE, AR/A1-A30, AR/AH, AR/AO. Complete Items C2.a-h below according to the building diagram specified in Item A7. In Puerto Rico only, enter meters. Benchmark Utilized: GPS on Real-Time Network Vertical Datum: NGVD29 Indicate elevation datum used for the elevations in items a) through h) below. X NGVD 1929 NAVD 1988 Other/Source: Datum used for building elevations must be the same as that used for the BFE. Check the measurement used. 18.2 |X | feet a) Top of bottom floor (including basement, crawlspace, or enclosure floor) ☐ meters N/A ☐ feet meters b) Top of the next higher floor N/A ☐ feet meters c) Bottom of the lowest horizontal structural member (V Zones only) 17.0 |X | feet meters d) Attached garage (top of slab) e) Lowest elevation of machinery or equipment servicing the building N/A ☐ feet meters (Describe type of equipment and location in Comments) 16.7 meters f) Lowest adjacent (finished) grade next to building (LAG) 17.0 |X | feet □ meters g) Highest adjacent (finished) grade next to building (HAG) h) Lowest adjacent grade at lowest elevation of deck or stairs, including 17.2 x feet ☐ meters structural support SECTION D - SURVEYOR, ENGINEER, OR ARCHITECT CERTIFICATION This certification is to be signed and sealed by a land surveyor, engineer, or architect authorized by law to certify elevation information. I certify that the information on this Certificate represents my best efforts to interpret the data available. I understand that any false statement may be punishable by fine or imprisonment under 18 U.S. Code, Section 1001. Were latitude and longitude in Section A provided by a licensed land surveyor?

☑ Yes ☐ No Check here if attachments. Certifier's Name License Number Kenneth D. Jordan 21936 Title President Company Name K & R Land Surveyors Inc Address 312 Laurel Street City State ZIP Code 29526 Conway South Carolina Date Telephone Signature 09-10-2021 (843) 488-1804 Copy all pages of this Elevation Certificate and all attachments for (1) community official, (2) insurance agent/company, and (3) building owner.

Elevations were determined using Real-Time Network GPS and converted to NGVD29 Datum using NGS software

Comments (including type of equipment and location, per C2(e), if applicable)

No HVAC at this time

ELEVATION CERTIFICATE ^(c)

	<u> </u>	<u> </u>	tion from Section A		FOR INSURAN	CE COMPANY USE
Building Street Address (incl	uding Apt., Unit, Su 145 Black Harbor	· ·		l Box No.	Policy Number:	
City Conway		State South Carolin	ZIP Code na 29526		Company NAIC	Number
SECTION E – BUILDING ELEVATION INFORMATION (SURVEY NOT REQUIRED) FOR ZONE AO AND ZONE A (WITHOUT BFE)						
For Zones AO and A (withou complete Sections A, B,and enter meters.						
E1. Provide elevation inform the highest adjacent gra	ide (HAG) and the le	owest adjacent grad		show whethe	r the elevation is	above or below
a) Top of bottom floor (i crawlspace, or enclo	osure) is		[] fe	eet 🗌 meter	s 🔲 above or	below the HAG.
 b) Top of bottom floor (i crawlspace, or enclo 		· · · · · · · · · · · · · · · · · · ·	_ fe	eet 🗌 meter	s 🔲 above or	below the LAG.
E2. For Building Diagrams 6		flood openings prov	vided in Section A Ite	ems 8 and/or	9 (see pages 1-	2 of Instructions),
the next higher floor (ele the diagrams) of the buil			fe	eet 🗌 meter	s 🔲 above or	below the HAG.
E3. Attached garage (top of	slab) is			eet 🗌 meter	s 🔲 above or	☐ below the HAG.
E4. Top of platform of mach servicing the building is	inery and/or equipm	nent 		et Tmeter	s □above or	below the HAG.
E5. Zone AO only: If no floor			of the bottom floor e	— elevated in ac	cordance with the	e community's
SECT	ION F - PROPERT	Y OWNER (OR OV	WNER'S REPRESE	NTATIVE) CE	RTIFICATION	
SECTION F - PROPERTY OWNER (OR OWNER'S REPRESENTATIVE) CERTIFICATION The property owner or owner's authorized representative who completes Sections A, B, and E for Zone A (without a FEMA-issued or						
community issued REE) or 7	one AO must sign b	sentative who comp	Dietes Sections A, B,	and E are cor	reat to the heet o	f my knowledge
community-issued BFE) or Z	one AO must sign h	nere. The statement	ts in Sections A, B, a	and E are con	rect to the best o	f my knowledge.
community-issued BFE) or Z Property Owner or Owner's A	one AO must sign h	nere. The statement	ts in Sections A, B,	and E loi 20	rect to the best o	f my knowledge.
community-issued BFE) or Z	one AO must sign h	nere. The statement	City	and E are con	rect to the best o	f my knowledge. ZIP Code
community-issued BFE) or Z Property Owner or Owner's A	one AO must sign h	nere. The statement	ts in Sections A, B, a	and E are con	rect to the best o	f my knowledge.
community-issued BFE) or Z Property Owner or Owner's A Address	one AO must sign h	nere. The statement	city	and E are con	rect to the best o	f my knowledge.
community-issued BFE) or Z Property Owner or Owner's A Address Signature	one AO must sign h	nere. The statement	city	and E are con	rect to the best o	f my knowledge.
community-issued BFE) or Z Property Owner or Owner's A Address Signature	one AO must sign h	nere. The statement	city	and E are con	rect to the best o	f my knowledge.
community-issued BFE) or Z Property Owner or Owner's A Address Signature	one AO must sign h	nere. The statement	city	and E are con	rect to the best o	f my knowledge.
community-issued BFE) or Z Property Owner or Owner's A Address Signature	one AO must sign h	nere. The statement	city	and E are con	rect to the best o	f my knowledge.
community-issued BFE) or Z Property Owner or Owner's A Address Signature	one AO must sign h	nere. The statement	city	and E are con	rect to the best o	f my knowledge.
community-issued BFE) or Z Property Owner or Owner's A Address Signature	one AO must sign h	nere. The statement	city	and E are con	rect to the best o	f my knowledge.
community-issued BFE) or Z Property Owner or Owner's A Address Signature	one AO must sign h	nere. The statement	city	and E are con	rect to the best o	f my knowledge.
community-issued BFE) or Z Property Owner or Owner's A Address Signature	one AO must sign h	nere. The statement	city	and E are con	rect to the best o	f my knowledge.
community-issued BFE) or Z Property Owner or Owner's A Address Signature	one AO must sign h	nere. The statement	city	and E are con	rect to the best o	f my knowledge.
community-issued BFE) or Z Property Owner or Owner's A Address Signature	one AO must sign h	nere. The statement	city	and E are con	rect to the best o	f my knowledge.
community-issued BFE) or Z Property Owner or Owner's A Address Signature	one AO must sign h	nere. The statement	city	and E are con	rect to the best o	f my knowledge.

MPORTANT: in these spaces, copy the corre	FOR INSURANCE COMPANY USE		
Building Street Address (including Apt., Unit, St 145 Black Harbon	Policy Number:		
City Conway	State South Carolina	ZIP Code 29526	Company NAIC Number
SECTIO	N G - COMMUNITY INFOR	MATION (OPTIONAL)	
The local official who is authorized by law or or Sections A, B, C (or E), and G of this Elevation used in Items G8–G10. In Puerto Rico only, en	Certificate. Complete the ap		
G1. The information in Section C was tak engineer, or architect who is authoriz data in the Comments area below.)			
G2. A community official completed Section Zone AO.	on E for a building located in	Zone A (without a FEMA	A-issued or community-issued BFE)
G3. The following information (Items G4–	G10) is provided for commur	ity floodplain manageme	ent purposes.
G4. Permit Number	G5. Date Permit Issued		Date Certificate of Compliance/Occupancy Issued
G7. This permit has been issued for:	New Construction Subs	tantial Improvement	·
G8. Elevation of as-built lowest floor (including of the building:	g basement)	feet	meters Datum
G9. BFE or (in Zone AO) depth of flooding at	the building site:	feet	meters Datum
G10. Community's design flood elevation:		feet	meters Datum
Local Official's Name	Title		,
Community Name	Tele	phone	
Signature	Date		
Comments (including type of equipment and loc	cation, per C2(e), if applicable	<u> </u>	
•			
	•		
•			
			·
	•		
			☐ Check here if attachments.

BUILDING PHOTOGRAPHS

ELEVATION CERTIFICATE

See Instructions for Item A6.

OMB No. 1660-0008 Expiration Date: November 30, 2022

IMPORTANT: In these spaces, copy th	FOR INSURANCE COMPANY USE		
Building Street Address (including Apt., Unit, Suite, and/or Bldg. No.) or P.O. Route and Box No. 145 Black Harbor Dr			Policy Number:
City	State	ZIP Code	Company NAIC Number
Conway	South Carolina	29526	

If using the Elevation Certificate to obtain NFIP flood insurance, affix at least 2 building photographs below according to the instructions for Item A6. Identify all photographs with date taken; "Front View" and "Rear View"; and, if required, "Right Side View" and "Left Side View." When applicable, photographs must show the foundation with representative examples of the flood openings or vents, as indicated in Section A8. If submitting more photographs than will fit on this page, use the Continuation Page.



Photo One

Photo One Caption

Front

Clear Photo One



Photo Two

Photo Two Caption

Rear

Clear Photo Two

BUILDING PHOTOGRAPHS

ELEVATION CERTIFICATE

Continuation Page

OMB No. 1660-0008 Expiration Date: November 30, 2022

IMPORTANT: In these spaces, copy the corresponding information from Section A.				FOR INSURANCE COMPANY USE
Building S	treet Address (including Apt., Unit, Suite, a 145 Black Harbor Dr	Policy Number:		
City	Conway	State South Carolina	ZIP Code 29526	Company NAIC Number

If submitting more photographs than will fit on the preceding page, affix the additional photographs below. Identify all photographs with: date taken; "Front View" and "Rear View"; and, if required, "Right Side View" and "Left Side View." When applicable, photographs must show the foundation with representative examples of the flood openings or vents, as indicated in Section A8.




Photo Three

Photo Three Caption

Right

Clear Photo Three




Photo Four

Photo Four Caption

Left

Clear Photo Four