U.S. DEPARTMENT OF HOMELAND SECURITY Federal Emergency Management Agency National Flood Insurance Program

OMB No. 1660-0008 Expiration Date: November 30, 2018

## **ELEVATION CERTIFICATE**

Important: Follow the instructions on pages 1-9.

SECTION A - PROPERTY INFORM	MATION		FOR INSURANCE COMPANY L	
1. Building Owner's Name The Bishop of Charleston			Policy Number:	
<ol> <li>Building Street Address (including Apt., Unit, Suite, and/or Box No.</li> <li>Carolina Forest Boulevard</li> </ol>	Bldg. No.) or P.O. Rout	e and	Company NAIC Number:	
City Myrtle Beach	State South Carolina		ZIP Code 29579	
3. Property Description (Lot and Block Numbers, Tax Parcel lorry County PIN 398-00-00-0011	Number, Legal Descript	ion, etc.)		
4. Building Use (e.g., Residential, Non-Residential, Addition,	Accessory, etc.) Non	Residential -	Catholic High School	
5. Latitude/Longitude: Lat. 33-45-30.3 Long7	8-55-36.8 Hor	izontal Datum:	☐ NAD 1927 ⊠ NAD 1983	
6. Attach at least 2 photographs of the building if the Certifica	ate is being used to obta	in flood insurar	nce.	
7. Building Diagram Number				
8. For a building with a crawlspace or enclosure(s):				
a) Square footage of crawlspace or enclosure(s)	0 sq ft			
b) Number of permanent flood openings in the crawlspace	e or enclosure(s) within 1	.0 foot above a	adjacent grade 0	
c) Total net area of flood openings in A8.b 0 so	q in			
d) Fraincead flood coordings?				
d) Engineered flood openings? Yes X No				
9. For a building with an attached garage:	sa ft			
a) Square footage of attached garage0 s	sq ft	we adjacent or	ade 0	
a) Square footage of attached garage	arage within 1.0 foot abo	ve adjacent gr	ade 0	
a) Square footage of attached garage		ove adjacent gr	ade 0	
9. For a building with an attached garage:  a) Square footage of attached garage  b) Number of permanent flood openings in the attached garage.	arage within 1.0 foot abo	ve adjacent gr	ade 0	
9. For a building with an attached garage:  a) Square footage of attached garage0 s  b) Number of permanent flood openings in the attached garage  c) Total net area of flood openings in A9.b  d) Engineered flood openings? Yes No	arage within 1.0 foot abo			
a) Square footage of attached garage  b) Number of permanent flood openings in the attached garage  c) Total net area of flood openings in A9.b  d) Engineered flood openings?   Yes   No  SECTION B – FLOOD INSURAL	arage within 1.0 foot abo			
A9. For a building with an attached garage:  a) Square footage of attached garage0s  b) Number of permanent flood openings in the attached garage  c) Total net area of flood openings in A9.b  d) Engineered flood openings? Yes No	arage within 1.0 foot abo		TION	
A9. For a building with an attached garage:  a) Square footage of attached garage	sq in  NCE RATE MAP (FIRM B2. County Name Horry		TION B3. State	
a) Square footage of attached garage	sq in  NCE RATE MAP (FIRM B2. County Name Horry  RM Panel fective/evised Date 1999  A	Flood Zone(s)	B3. State South Carolina  B9. Base Flood Elevation(s) (Zone AO, use Base Flood Depth) 28.8	
a) Square footage of attached garage	sq in  NCE RATE MAP (FIRM B2. County Name Horry  RM Panel fective/ evised Date 1999 A	Flood Zone(s)	B3. State South Carolina  B9. Base Flood Elevation(s) (Zone AO, use Base Flood Depth) 28.8	
9. For a building with an attached garage:  a) Square footage of attached garage	sq in  NCE RATE MAP (FIRM B2. County Name Horry  RM Panel fective/ evised Date 1999  A  A  A  Other/Source: Letter	Flood Zone(s)	B3. State South Carolina  B9. Base Flood Elevation(s) (Zone AO, use Base Flood Depth) 28.8	
9. For a building with an attached garage:  a) Square footage of attached garage	sq in  NCE RATE MAP (FIRM B2. County Name Horry  RM Panel fective/ evised Date 1999  A  A  Sta or base flood depth exits of base flood depth exits o	Flood Zone(s)  Intered in Item I of Map Amend	B3. State South Carolina  B9. Base Flood Elevation(s) (Zone AO, use Base Flood Depth) 28.8  B9: ment	
9. For a building with an attached garage:  a) Square footage of attached garage	sq in  NCE RATE MAP (FIRM B2. County Name Horry  RM Panel fective/ evised Date 1999  A  A  Sta or base flood depth exits of base flood depth exits o	Flood Zone(s)  Intered in Item I of Map Amend	B3. State South Carolina  B9. Base Flood Elevation(s) (Zone AO, use Base Flood Depth) 28.8  B9: ment	

# **ELEVATION CERTIFICATE**

OMB No. 1660-0008 Expiration Date: November 30, 2018

IMPORTANT: In these spaces, copy the corres	oonding information f	rom Section A.		FOR INSURA	NCE COMPANY USE
Building Street Address (including Apt., Unit, Suite 1300 Carolina Forest Boulevard	e, and/or Bldg. No.) or F	P.O. Route and Bo	ox No.	Policy Number	
City Myrtle Beach	State South Carolina	ZIP Code 29579		Company NAI	Number
SECTION E - BUILDING	G ELEVATION INFOR			REQUIRED)	
For Zones AO and A (without BFE), complete Iten complete Sections A, B,and C. For Items E1–E4, enter meters.					
E1. Provide elevation information for the following the highest adjacent grade (HAG) and the low			w whether	the elevation is	above or below
<ul> <li>Top of bottom floor (including basement, crawlspace, or enclosure) is</li> </ul>		leet	meters	above or	below the HAG
<ul> <li>Top of bottom floor (including basement, crawlspace, or enclosure) is</li> </ul>		feet	meters	above or	below the LAG.
E2. For Building Diagrams 6–9 with permanent flo the next higher floor (elevation C2.b in the diagrams) of the building is	ood openings provided	in Section A Item			-2 of Instructions),
E3. Attached garage (top of slab) is		feet	meters		below the HAG
E4. Top of platform of machinery and/or equipme servicing the building is	nt	feet	meters	☐ above or	below the HAG
E5. Zone AO only: If no flood depth number is available floodplain management ordinance?		bottom floor elev		ordance with th	e community's
noodpan management ordinance:		vii. The local oill	ciai must co	artify tries innom	ation in dection o.
Property Owner or Owner's Authorized Represent		ity	Stat	e	ZIP Code
Signature	D	ate	Tele	phone	
Comments					
				Check I	nere if attachments.

#### **BUILDING PHOTOGRAPHS**

See Instructions for Item A6.

OMB No. 1660-0008

Expiration Date: November 30, 2018

IMPORTANT: In these spaces, copy the corresponding information from Section A. FOR INSURANCE COMPANY USE

Building Street Address (including Apt., Unit, Suite, and/or Bldg. No.) or P.O. Route and Box No. 1300 Carolina Forest Boulevard

Policy Number:

ZIP Code City State 29579 Myrtle Beach South Carolina

Company NAIC Number

If using the Elevation Certificate to obtain NFIP flood insurance, affix at least 2 building photographs below according to the instructions for Item A6. Identify all photographs with date taken; "Front View" and "Rear View"; and, if required, "Right Side View" and "Left Side View." When applicable, photographs must show the foundation with representative examples of the flood openings or vents, as indicated in Section A8. If submitting more photographs than will fit on this page, use the Continuation Page.




Photo One

Photo One Caption Front View 9/19/2016

**ELEVATION CERTIFICATE** 




Photo Two

Photo Two Caption Side View 9/19/2016

### **ELEVATION CERTIFICATE**

OMB No. 1660-0008 Expiration Date: November 30, 2018

MPORTANT: In these spaces, copy the corresponding information from Section A.  Building Street Address (including Apt., Unit, Suite, and/or Bldg. No.) or P.O. Route and Box No.					FOR INSURANCE COMPANY U		
	et Address (including Apt., U Forest Boulevard	Jnit, Suite, and/or Bldg. N	o.) or P.O. Rou	te and Box No.	Policy	Number:	
ity		State	ZIP	Code	Comp	any NAIC I	Number
lyrtle Beach		South Carol	lina 295	79			
	SECTION C	- BUILDING ELEVATIO	N INFORMAT	ION (SURVEY I	REQUIR	EP	
	g elevations are based on: Elevation Certificate will be	Construction Drawi			ruction*	⊠ Finisi	ned Constructio
C2. Elevation	ons – Zones A1–A30, AE, A ete Items C2.a–h below acc	NH, A (with BFE), VE, V1- ording to the building diag	V30, V (with Bl gram specified i	FE), AR, AR/A, AF in Item A7. In Pue	R/AE, AR erto Rico	AA1-A30, A	AR/AH, AR/AO. meters.
Benchm	nark Utilized: Loblolly		Vertical Datum:	1929		3-1-	
	elevation datum used for the NGVD 1929 NAVD		hrough h) below	w.			
_	used for building elevations		t used for the B	FE.	Ch	eck the me	easurement use
a) Top	of bottom floor (including ba	asement crawlspace or	enclosure floor)	35, 47		× feet	meters
	of the next higher floor			n/a	11	x feet	meters
	om of the lowest horizontal	structural member (V 7or	nes only)	n/a	11	x feet	meters
	ched garage (top of slab)	structural member (v 201	les offiy)	n/a	1	X feet	meters
	est elevation of machinery of scribe type of equipment and	or equipment servicing the	e building	35. 4	4	X feet	meters
	est adjacent (finished) grad		* 4	34, 3	1,	x feet	☐ meters
	nest adjacent (finished) grad			34.7	1/	x feet	☐ meters
h) Low	est adjacent grade at lowes		rs, including	n/a		x feet	meters
struc	ctural support						18.
	SECTION D	- SURVEYOR, ENGIN	EER, OR ARC	HITECT CERTI	FICATIO	N	
certify that	ition is to be signed and sea the information on this Cert ay be punishable by fine or	ificate represents my besi	t efforts to inter-	pret the data avail tion 1001.	by law to lable. I ui	certify elev nderstand t	ation informatio that any false
Were latitude	e and longitude in Section A	A provided by a licensed la	and surveyor?			Check here	e if attachments
			se Number				
Certifier's Na	ime			,		18.7	
Michael D. C		Licens SC 13		/			
Michael D. C Title				/		٨	100
Michael D. C Title PLS	Dliver					<b>↓</b>	
Michael D. C Fitle PLS Company Na Castles Engi	Dliver						eal
Michael D. C Title PLS Company Na Castles Engi Address	Dliver	SC 13				A STATE OF THE STA	eal
Michael D. C Title PLS Company Na Castles Engi Address 2024 Corpora	oliver  ame ineering  ate Centre Drive, Suite 102	SC 13	520	ZIP Code		Se	eal
City Myrtle Beach	oliver  ame ineering  ate Centre Drive, Suite 102	SC 13		29577		Se	eal
Michael D. C Fitle PLS Company Na Castles Engi Address 2024 Corpora City Myrtle Beach	oliver  ame ineering  ate Centre Drive, Suite 102	SC 13	Carolina			Se	eal
Michael D. C Title PLS Company Na Castles Engi Address 2024 Corpora City Myrtle Beach	oliver  ame ineering  ate Centre Drive, Suite 102	State South Date 09/19/	Carolina	29577 Telephone (843) 448-0910	e agent/cc	Se He	eal
Michael D. C Title PLS Company Na Castles Engi Address 2024 Corpora City Myrtle Beach Signature Copy all page	ame ineering ate Centre Drive, Suite 102	State South Date 09/19/ e and all attachments for (1	Carolina /2016	29577 Telephone (843) 448-0910	e agent/co	Se He	eal
Michael D. C Title PLS Company Na Castles Engi Address 2024 Corpora City Myrtle Beach Signature Copy all page	ame ineering ate Centre Drive, Suite 102	State South Date 09/19/ e and all attachments for (1	Carolina /2016	29577 Telephone (843) 448-0910	e agent/co	Se He	eal
Michael D. C Title PLS Company Na Castles Engi Address 2024 Corpora City Myrtle Beach Signature Copy all page	ame ineering ate Centre Drive, Suite 102	State South Date 09/19/ e and all attachments for (1	Carolina /2016	29577 Telephone (843) 448-0910	e agent/co	Se He	eal
Michael D. C Title PLS Company Na Castles Engi Address 2024 Corpora City Myrtle Beach Signature Copy all page	ame ineering ate Centre Drive, Suite 102	State South Date 09/19/ e and all attachments for (1	Carolina /2016	29577 Telephone (843) 448-0910	e agent/co	Se He	eal

### **ELEVATION CERTIFICATE**

OMB No. 1660-0008 Expiration Date: November 30, 2018

	corresponding information from Section	
Building Street Address (including Apt., U 1300 Carolina Forest Boulevard	nit, Suite, and/or Bldg. No.) or P.O. Route a	nd Box No. Policy Number:
City	State ZIP Cod	e Company NAIC Number
Myrtle Beach	South Carolina 29579	
SI	ECTION G - COMMUNITY INFORMATION	(OPTIONAL)
Sections A, B, C (or E), and G of this Ele- used in Items G8–G10. In Puerto Rico or G1. The information in Section C wa engineer, or architect who is au	vation Certificate. Complete the applicable in ally, enter meters.  as taken from other documentation that has attachmized by law to certify elevation informati	s floodplain management ordinance can complete rem(s) and sign below. Check the measurement been signed and sealed by a licensed surveyor, on. (Indicate the source and date of the elevation
data in the Comments area belong.  A community official completed or Zone AO.		without a FEMA-issued or community-issued BFE)
G3.   The following information (Items	s G4-G10) is provided for community floodp	olain management purposes.
G4. Permit Number	G5. Date Permit Issued	G6. Date Certificate of Compliance/Occupancy Issued
G7. This permit has been issued for:	☐ New Construction ☐ Substantial Im	provement
G8. Elevation of as-built lowest floor (incof the building:	cluding basement)	feet meters
39. BFE or (in Zone AO) depth of flooding	ng at the building site:	feet meters
G10. Community's design flood elevation		feet _ meters
Local Official's Name	Title	
Community Name	Telephone	
Signature	Date	
Comments (including type of equipment a	and location, per C2(e), if applicable)	
		Check here if attachments.

#### **BUILDING PHOTOGRAPHS**

Continuation Page

OMB No. 1660-0008

Expiration Date: November 30, 2018

IMPORTANT: In these spaces, copy the corresponding information from Section A. FOR INSURANCE COMPANY USE Building Street Address (including Apt., Unit, Suite, and/or Bldg. No.) or P.O. Route and Box No. Policy Number: 1300 Carolina Forest Boulevard City State ZIP Code Company NAIC Number

29579

South Carolina

If submitting more photographs than will fit on the preceding page, affix the additional photographs below. Identify all photographs with: date taken; "Front View" and "Rear View"; and, if required, "Right Side View" and "Left Side View." When applicable, photographs must show the foundation with representative examples of the flood openings or vents, as indicated in Section A8.



Photo One

Photo One Caption Rear view 9/19/2016

**ELEVATION CERTIFICATE** 

Myrtle Beach




Photo Two

Photo Two Caption Side View 9/19/2016