U.S. DEPARTMENT OF HOMELAND SECURITY Federal Emergency Management Agency National Flood Insurance Program

83336 12-5-2014 Rm Levizz

OMB No. 1660-0008 Expiration Date: November 30, 2018

**ELEVATION CERTIFICATE** Important: Follow the instructions on pages 1–9.



			•	2
1		1	1	0
2	٧,	1		
1	· · ·			

Copy all pages of this	s Elevation Ce	ertificate and all attachr	ments for	(1) commun	ity official, (2) insur	ance agent/compar	ny, and (3) building owner.	
SECTION A - PROPERTY INFORMATION						FOR INSU	FOR INSURANCE COMPANY US	
A1. Building Owner's Name CK Holding, LLC						Policy Num	iber:	
A2. Building Stree Box No. 134 Marblehead D	- 1	cluding Apt., Unit, Suit	te, and/o	r Bldg. No.) o	or P.O. Route and	Company I	NAIC Number:	
City	1			State		ZIP Code		
Little River	/			South C	arolina 🥢	29566 🦟		
		nd Block Numbers, Ta Marker 350 Pin# 350					act)	
A4. Building Use	(e.g., Resider	ntial, Non-Residential,	Addition	, Accessory,	etc.) Residenti	al		
A5. Latitude/Long	itude: Lat. 3	3.8532	Long7	8.6566	Horizonta	I Datum: 🗌 NAD	1927 X NAD 1983	
A6. Attach at leas	st 2 photograp	hs of the building if th	e Certific	ate is being	used to obtain floo	d insurance.		
A7. Building Diag	ram Number	7						
A8. For a building	with a crawls	space or enclosure(s):						
a) Square for	otage of craw	Ispace or enclosure(s)	)	1	1056.00 sq ft			
b) Number of	permanent fl	ood openings in the cr	rawlspace	e or enclosur	e(s) within 1.0 foo	t above adjacent gr	rade 5 🦟	
		penings in A8.b						
		ngs? 🛛 Yes 🗌 I	25 1 W W					
u) Engineere	a nood openn							
A9. For a building	with an attac	hed garage:						
a) Square for	otage of attack	ned garage	-	N/A sq f	t			
b) Number of	permanent fl	ood openings in the at	ttached g	arage within	1.0 foot above ad	jacent grade N/A	×	
		penings in A9.b						
d) Engineere	a flood openir	ngs? 🗌 Yes 🔀 I	No					
	S	ECTION B - FLOOD	INSURA		MAP (FIRM) INF	ORMATION		
B1. NFIP Commu		Community Number		B2. County			B3. State	
Horry County 450				Horry	-		South Carolina	
B4. Map/Panel Number	B5. Suffix	B6. FIRM Index Date	Eff	RM Panel ective/ vised Date	B8. Flood Zone(s)	B9. Base Flood (Zone AO, us	Elevation(s) se Base Flood Depth)	
45051C0 581	н	09-17-2003	08-23-		AE	12		
-	-		-	-	-	-		
		Base Flood Elevation				d in Item B9:		
B11. Indicate ele	vation datum	used for BFE in Item I	B9: 🗙 N	IGVD 1929	NAVD 1988	Other/Source		
B12. Is the buildi	ng located in	a Coastal Barrier Res	ources S	ystem (CBR	S) area or Otherwi	se Protected Area	(OPA)? 🗌 Yes 🕱 No	
Designation			CBRS					
Congriction			1 02.10					

		83336	4	
ELEVATION CERTIFICATE		RMLOUI	OMB No. 1660-0008 Expiration Date: November 30,	
IMPORTANT: In these spaces, copy the corresp	onding information from S	action A	- Participant - and -	
Building Street Address (including Apt., Unit, Suite	Contraction of the second s		FOR INSURANCE COMPANY Policy Number:	
134 Marblehead Drive				
ity State ZIP Code South Carolina 29566			Company NAIC Number	
SECTION C - BUILDI	NG ELEVATION INFORM	TION (SURVEY	REQUIRED)	
<ul> <li>C1. Building elevations are based on: Cor</li> <li>*A new Elevation Certificate will be required</li> <li>C2. Elevations – Zones A1–A30, AE, AH, A (with Complete Items C2.a–h below according to the Benchmark Utilized: 9.19'</li> </ul>	BFE), VE, V1–V30, V (with he building diagram specified	ding is complete. BFE), AR, AR/A, A	R/AE, AR/A1-A30, AR/AH, AR/AC	
Indicate elevation datum used for the elevation				
NGVD 1929 NAVD 1988		U 44.		
Datum used for building elevations must be t	The second s	BFE.		
			Check the measurement us	
<ul> <li>Top of bottom floor (including basement,</li> </ul>	crawlspace, or enclosure floc	or)	10.40 X feet meters	
b) Top of the next higher floor		-	20.60 X feet meters	
Bottom of the lowest horizontal structural	member (V Zones only)		N/A feet meters	
d) Attached garage (top of slab)			N/A feet meters	
e) Lowest elevation of machinery or equipm (Describe type of equipment and location	ent servicing the building in Comments)		16.50 🗙 feet 🗌 meters	
Provest adjacent (finished) grade next to building (LAG)			9.90 X feet meters	
g) Highest adjacent (finished) grade next to	10.10 X feet meters			
<ul> <li>H) Lowest adjacent grade at lowest elevation structural support</li> </ul>	n of deck or stairs, including		10.40 🗙 feet 🗌 meters	
SECTION D - SURV	EYOR, ENGINEER, OR AF	CHITECT CERTI	FICATION	
This certification is to be signed and sealed by a l I certify that the information on this Certificate rep statement may be punishable by fine or imprison	resents my best efforts to inte	erpret the data ava	by law to certify elevation informati ilable. I understand that any false	
Were latitude and longitude in Section A provided	by a licensed land surveyor	? XYes No	Check here if attachmen	
Certifier's Name	License Number	de la sport de construction de la section		
Harry F. Bruton, III	24275		UNITED CAD	
Title Professional Land Surveyor			OU PROFESSION	
Company Name Harry F. Bruton & Associates	$\checkmark$		110 24275	
Address 905-2 Sea Mountain Highway			THE SURVE OF OT	
City North Myrtle Beach	State South Carolina	ZIP Code 29582	HO 24275	
Signature HIEZA	Date 11-30-2018	Telephone (843) 281-8822	Ext.	
Copy all pages of this Elevation Certificate and all a	ttachments for (1) community	official, (2) insuranc	e agent/company, and (3) building c	
Comments (including type of equipment and locat This is a final-construction elevation certificate. beneath for parking & storage. Finish floor of resi engineered food vents totaling 1,100 sq.in. of ven Lowest mechanicals (HVAC) located at rear of ho	Residence is a two story fra dence (1st) at 20.60'. Full er t space for 1,056 sq.ft of encl	osure beneath a osure. Flood Flap	t 10.40' and is equipped with 5	

£

		833:		
		Ruch	evi 22	
ELEVATION CERTIFICATE			OMB No. 166 Expiration Da	te: November 30, 2018
IMPORTANT: In these spaces, copy the correspon	nding information from	Section A.	FOR INSUR	ANCE COMPANY USE
Building Street Address (including Apt., Unit, Suite, a 134 Marblehead Drive	and/or Bldg. No.) or P.O.	Route and Box No.	Policy Numb	er:
City Little River		ZIP Code 29566	Company NA	NC Number
SECTION E – BUILDING I FOR ZO	ELEVATION INFORMA		OT REQUIRED)	
For Zones AO and A (without BFE), complete Items complete Sections A, B,and C. For Items E1–E4, use enter meters.				
<ul><li>E1. Provide elevation information for the following a the highest adjacent grade (HAG) and the lowes</li><li>a) Top of bottom floor (including basement,</li></ul>		boxes to show whe	ther the elevation	is above or below
crawlspace, or enclosure) is		feet _ m	eters 🗌 above	or 🗌 below the HAG.
<li>b) Top of bottom floor (including basement, crawlspace, or enclosure) is</li>	<u> </u>	feet m	eters 🗌 above	or Delow the LAG.
E2. For Building Diagrams 6–9 with permanent floor the next higher floor (elevation C2.b in	d openings provided in Se	ection A Items 8 and	d/or 9 (see pages	1-2 of Instructions),
the diagrams) of the building is		feet _ m	eters 🗌 above	or below the HAG.
E3. Attached garage (top of slab) is		feet _ m	eters above	or below the HAG.
E4. Top of platform of machinery and/or equipment servicing the building is		feet _ m	eters above	or below the HAG.
E5. Zone AO only: If no flood depth number is availa floodplain management ordinance? Yes	able, is the top of the bott			
SECTION F - PROPERTY O	WNER (OR OWNER'S R	EPRESENTATIVE	) CERTIFICATION	N
The property owner or owner's authorized representa community-issued BFE) or Zone AO must sign here.	ative who completes Sect The statements in Section	ions A, B, and E fo ons A, B, and E are	r Zone A (without correct to the bes	a FEMA-issued or t of my knowledge.
Property Owner or Owner's Authorized Representation	ve's Name		1.0	
Address	City		State	ZIP Code
Signature	Date	19 10 1	Telephone	
Comments				
			Chec	k here if attachments.

**ELEVATION CERTIFICATE** 

83336
12-5-2018 RMLevi22
OMB

OMB No. 1660-0008 Expiration Date: November 30, 2018

IMPORTANT: In these spaces, copy th	FOR INSURANCE COMPANY USE		
Building Street Address (including Apt., 1 134 Marblehead Drive	Jnit, Suite, and/or Bldg. No.) or P	.O. Route and Box No.	Policy Number:
City	State	ZIP Code	Company NAIC Number
Little River	South Carolina	29566	
S	ECTION G - COMMUNITY INFO	RMATION (OPTIONAL)	)
engineer, or architect who is a data in the Comments area be	evation Certificate. Complete the a nly, enter meters. vas taken from other documentatio uthorized by law to certify elevatio low.)	applicable item(s) and sig on that has been signed a on information. (Indicate t	anagement ordinance can complete gn below. Check the measurement and sealed by a licensed surveyor, the source and date of the elevation MA-issued or community-issued BFE)
	ns G4–G10) is provided for comm	unity floodplain manager	nent purposes.
G4. Permit Number	G5. Date Permit Issued		Date Certificate of Compliance/Occupancy Issued
<ul> <li>G7. This permit has been issued for:</li> <li>G8. Elevation of as-built lowest floor (in of the building:</li> <li>G9. BFE or (in Zone AO) depth of flood</li> <li>G10. Community's design flood elevation</li> </ul>	ing at the building site:	[] fee	et in meters Datum et in meters Datum et in meters Datum
Local Official's Name	Tit	le	
Community Name	Te	elephone	
Signature	Da	ate	
Comments (including type of equipment a	and location, per C2(e), if applicat	ile)	

Check here if attachments.

## **ELEVATION CERTIFICATE**

## **BUILDING PHOTOGRAPHS**

See Instructions for Item A6.

83336 12-5-2019 32MC-EV:22 OMB No. 1660-0008 Expiration Date: November 30, 2018

IMPORTANT: II	n these spaces, copy t	FOR INSURANCE COMPANY USE		
Building Street 134 Marblehea	Address (including Apt., d Drive	Policy Number:		
City Little River	/	State South Carolina	ZIP Code 29566	Company NAIC Number

If using the Elevation Certificate to obtain NFIP flood insurance, affix at least 2 building photographs below according to the instructions for Item A6. Identify all photographs with date taken; "Front View" and "Rear View"; and, if required, "Right Side View" and "Left Side View." When applicable, photographs must show the foundation with representative examples of the flood openings or vents, as indicated in Section A8. If submitting more photographs than will fit on this page, use the Continuation Page.



Photo One Caption

Front 11/30/2018

Clear Photo One



## **ELEVATION CERTIFICATE**

## **BUILDING PHOTOGRAPHS**

Continuation Page

83336 2-5-2018 OMB No. 1660-0008 Expiration Date: November 30, 2018

IMPORTANT: In these spaces, c	FOR INSURANCE COMPANY USE Policy Number:		
Building Street Address (including 134 Marblehead Drive			
City Little River	State South Carolina	ZIP Code 29566	Company NAIC Number

If submitting more photographs than will fit on the preceding page, affix the additional photographs below. Identify all photographs with: date taken; "Front View" and "Rear View"; and, if required, "Right Side View" and "Left Side View." When applicable, photographs must show the foundation with representative examples of the flood openings or vents, as indicated in Section A8.




Photo Three Caption

Rear 11/30/2018

Clear Photo Three




Photo Four Caption Left 11/30/2018

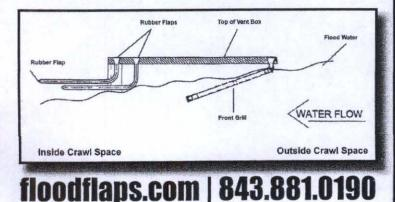
Replaces all previous editions.

Clear Photo Four

83336
12-5-2018
BMLEU122

Sealed Vent Seri	es Model # 1 Model # 8 Model # 5	<u>":</u> FFWF08	Flood			
INTERNATIONAL						
CERTIFICATION PENDING Model #	FFWF12	FFWF08	FFWF05			
Depth	12"	8"	5"			
Dimensions	15 5/8" x 7 3/4"	15 5/8" x 7 3/4"	15 5/8" x 7 3/4"			
Rough Opening	16" x 8"	16" x 8"	16" x 8"			
Enclosed Area Covered	220 sq. ft.	220 sq. ft.	220 sq. ft.			
Installation Type	Block w/ Brick Skirt	Block or Masonry wall	Stud Wall			
Material	U	V resistent black ABS plasti	c			
Components	Plastic grill with anodized metal screen, two rubber flaps					
Color	Black (Stan	dard), Others Available Upo	Black (Standard), Others Available Upon Request			

As flood waters rise, hydrostatic pressure builds around the home's foundation. Flood Flaps® patented grill and rubber flaps give way to the pressure of the flood waters, allowing water to enter or exit the enclosed area as necessary. Unlike other flood vents or traditional air vents, our collapsing components allow yard debris and/ or trash (up to 5.75") to pass through as well. This is extremely important. As flood waters tend to rise rapidly, clogged flood vents or traditional air vents will often clog with debris and trash, thus preventing water from entering the enclosed area and subjecting it to potential collapse. When not subjected to rising water, it takes roughly 15 lbs. of pressure to force the grill out of its secured position.



Additional Benefits:

Flood Flaps® flood vents help home owners maintain an aesthetically pleasing look by protecting almost 4 times the amount of enclosed area that non-compliant vents protect. Each Flood Flaps® engineered flood vent covers 220 sq. ft. of enclosed area. Flood Flaps® flood vents are also stackable, another feature preserving the home's elegance.

Flood Flaps® Sealed Series engineered flood vents can contribute toward achievement of credits for LEED-NC certification. Our flood vents use two rubber flaps to seal out air and moisture to ensure the enclosure remains conditioned and airtight. Make sure to specify and install Flood Flaps® Sealed Series engineered flood vents into residential or commercial new construction plans.

Unlike other certified flood vents, our vents don't require any rinsing, lubricating or other routine maintenance tasks. Flood Flaps® flood vents are easy to install and prevent debris and pests from accessing enclosed areas.