U.S. DEPARTMENT OF HOMELAND SECURITY ELEVATION CERTIFICATE 941-19-1

OMB No. 1660-0008 Expires March 31, 2012

National Flood Insurance Program Important	: Read the instruction	ns on pages 1-9.			
SEC	TION A - PROPERTY I	NFORMATION	For Insurance Company Use:		
A1. Building Owner's Name Scott Emery			Policy Number		
A2. Building Street Address (including Apt., Unit, Suite, and/or 1394 Lovestone Drive	Bldg. No.) of P.O. Route a	ind Box No.	Company NAIC Number.		
City Myrtle Beach State SC ZIP Code 29577		Oho.	9		
A3. Property Description (Lot and Block Numbers, Tax Parcel I Site #1394 Ocean Lakes Campground	Number, Legal Description	(, etc.) MOS	-10		
A4. Building Use (e.g., Residential, Non-Residential, Addition, A5. Latitude/Longitude: Lat. 33° 37' 14.5" N Long. 78° 57' 43. A6. Attach at least 2 photographs of the building if the Certifical A7. Building Diagram Number 6 A8. For a building with a crawispace or enclosure(s): a) Square footage of crawispace or enclosure(s) b) No. of permanent flood openings in the crawispace or enclosure(s) within 1.0 foot above adjacent grade c) Total net area of flood openings in A8.b d) Engineered flood openings? Yes No	1" W te is being used to obtain t	Horizontal Datu flood insurance. For a building with an att. Square footage of att	tached garage <u>0</u> sq ft od openings in the attached garage adjacent grade <u>0</u> d openings in A9.b <u>0</u> sq in		
SECTION B - FLOOD	INSURANCE RATE M	AP (FIRM) INFORMATIO	ON		
B1. NFIP Community Name & Community Number Horry County 450104	B2. County Name Horry County		B3. State SC		
B4. Map/Panel Number B5. Suffix B6. FIRM Index Date 9-17-03	B7. FIRM Par Effective/Revised 8-23-99		B9. Base Flood Elevation(s) (Zone AO, use base flood depth) 15		
B11. Indicate elevation datum used for BFE in Item B9: NGVD 1929 \ NAVD 1988 \ Other (Describe) \ Designation Date \ Designatio					
Benchmark Utilized <u>SCCC 5200B</u> Vertical Datum <u>NGVD 19</u> Conversion/Comments					
		Check the measur			
 a) Top of bottom floor (including basement, crawlspace, o b) Top of the next higher floor c) Bottom of the lowest horizontal structural member (V Zo d) Attached garage (top of slab) e) Lowest elevation of machinery or equipment servicing to (Describe type of equipment and location in Comments 	22.5 / ones only)	☐ feet ☐ meters (Pur	erto Rico only) erto Rico only) erto Rico only)		
 f) Lowest adjacent (finished) grade next to building (LAG) g) Highest adjacent (finished) grade next to building (HAG) h) Lowest adjacent grade at lowest elevation of deck or st structural support 	10.3 / 10.8	☐ feet ☐ meters (Pui ☐ feet ☐ meters (Pui ☐ feet ☐ meters (Pui	erto Rico oniy)		
SECTION D - SURVEYOR, ENGINEER, OR ARCHITECT CERTIFICATION					
This certification is to be signed and sealed by a land surveyor, information. I certify that the information on this Certificate reprint understand that any false statement may be punishable by fine Check here if comments are provided on back of form. Certifier's Name Ira Hardwick	esents my best efforts to in or imprisonment under 18 Were latitude and longitu licensed land surveyor?	nterpret (be etalle sivelleble //	No. 2504		
	Nelson L. Hardwick & Ass	No. 1032	To the provide the second seco		
Address 1010 5th Avenue N. Saite 102 City Surfside Bea		The same	AROWICH THE		
Signature Date	1-18-10 Telepho	ne 843-238-1142			


Building Street Address (including Apt., Unit, 5	se corresponding information from tuite, and/or Bidg. No.) or P.O. Route and		Followskinder Coddogry (1883)
1394 Lovestone Drive			
City Myrtle Beach State SC ZIP Code 29577			Company NAIC Number
SECTION D - SL	JRVEYOR, ENGINEER, OR ARCHIT	ECT CERTIFICATION (CO	
Copy both sides of this Elevation Certificate fo	r (1) community official, (2) insurance age	nt/company, and (3) building ow	ner.
Comments 1)C2s refers to an unfinished stor	rage enclosure. 2)C2e refers to the water h	eater located in the storage end	dosure
Ja fa d			
Signature	Date 1	-18-10	□ Check here if attachment
SECTION E - BUILDING ELEVATION	N INFORMATION (SURVEY NOT RE	QUIRED) FOR ZONE AO A	
For Zones AO and A (without BFE), complete	Items E1-E5. If the Certificate is intended	to support a LOMA or LOMR-F	request complete Sections A. B.
and C. For Items E1-E4, use natural grade, if	available. Check the measurement used.	In Puerto Rico only, enter met	ars.
 Provide elevation information for the folk grade (HAG) and the lowest adjacent grade 		show whether the elevation is a	bove or below the highest adjacent
a) Top of bottom floor (including baseme	nt, crawispace, or enclosure) is	feet meters	above or 🔲 below the HAG.
 b) Top of bottom floor (including baseme E2. For Building Diagrams 6-9 with permane 	ent, crawispace, or enclosure) is		above or below the LAG.
(elevation C2:b in the diagrams) of the b		ers Sandvor 9 (see pages 6-9 c	
E3. Attached garage (top of slab) is	feet		
E4. Top of platform of machinery and/or equi			-
E5. Zone AO only: If no flood depth number ordinance? T Yes T No T Unknown	wn. The local official must certify this info		community's noocplain managemen
	OPERTY OWNER (OR OWNER'S R		ICATION
he property owner or owner's authorized repri	· · · · · · · · · · · · · · · · · · ·		
Zone AO must sign here. The statements in	Sections A, B, and E are correct to the be		·····
roperty Owner's or Owner's Authorized Repre	esentative's Name		
ddress	City	State	ZIP Code
ignature	Date	Telephor	N O
Comments		_	
comments			Check have if attachma
		ATION (OPTIONAL)	☐ Check here if attachme
e local official who is authorized by law or ordi	SECTION G - COMMUNITY INFORM	plain management ordinance co	an complete Sections A, B, C (or E),
e local official who is authorized by law or ordi d G of this Elevation Certificate. Complete the	SECTION G - COMMUNITY INFORM. nance to administer the community's flood applicable item(s) and sign below. Check	plain management ordinance of the measurement used in Item	on complete Sections A, B, C (or E). s G8 and G9.
e local official who is authorized by law or ordid G of this Elevation Certificate. Complete the	SECTION G - COMMUNITY INFORM nance to administer the community's flood applicable item(s) and sign below. Check n from other documentation that has been	plain management ordinance co the measurement used in Item signed and sealed by a license	on complete Sections A, B, C (or E), is G8 and G9. It surveyor, engineer, or architect wh
e local official who is authorized by law or ordid G of this Elevation Certificate. Complete the . The information in Section C was taken is authorized by law to certify elevation.	SECTION G - COMMUNITY INFORM nance to administer the community's flood applicable item(s) and sign below. Check in from other documentation that has been information. (Indicate the source and date	plain management ordinance co the measurement used in item signed and sealed by a license s of the elevation data in the Co	on complete Sections A, B, C (or E), is G8 and G9. If surveyor, engineer, or architect wh imments area below.)
e local official who is authorized by law or ordid G of this Elevation Certificate. Complete the The information in Section C was taken is authorized by law to certify elevation. A community official completed Section	SECTION G - COMMUNITY INFORM nance to administer the community's flood applicable item(s) and sign below. Check n from other documentation that has been	plain management ordinance or the measurement used in Item signed and sealed by a license e of the elevation data in the Co tt a FEMA-issued or community	on complete Sections A, B, C (or E), is G8 and G9. If surveyor, engineer, or architect wh imments area below.)
e local official who is authorized by law or ordid G of this Elevation Certificate. Complete the The information in Section C was taken is authorized by law to certify elevation. A community official completed Section. The following information (Items C4-C):	SECTION G - COMMUNITY INFORM, nance to administer the community's flood applicable item(s) and sign below. Check in from other documentation that has been information. (Indicate the source and dat in E for a building located in Zone A (without the course and country in E for a building located in Zone A (without the course and country in E for a building located in Zone A (without the course in E for a building located in Zone A (without the course in E for a building located in Zone A (without the course in E for a building located in Zone A (without the course in E for a building located in Zone A (without the community is provided in Experience in E	plain management ordinance or the measurement used in Item signed and sealed by a license e of the elevation data in the Co tt a FEMA-issued or community	an complete Sections A, B, C (or E), is G8 and G9. If surveyor, engineer, or architect whomments area below.) Indicate the section of the sec
e local official who is authorized by law or ordid G of this Elevation Certificate. Complete the The information in Section C was taken is authorized by law to certify elevation A community official completed Section The following information (Items G4-G:	SECTION G - COMMUNITY INFORM, nance to administer the community's flood applicable item(s) and sign below. Check in from other documentation that has been information. (Indicate the source and dat in E for a building located in Zone A (withough) is provided for community floodplain mate Permit Issued	plain management ordinance con the measurement used in item signed and sealed by a license sof the elevation data in the Co at a FEMA-issued or community magement purposes.	an complete Sections A, B, C (or E), is G8 and G9. If surveyor, engineer, or architect whomments area below.) Identification of the section o
e local official who is authorized by law or ordid G of this Elevation Certificate. Complete the . The information in Section C was taken is authorized by law to certify elevation . A community official completed Section . The following information (Items G4-G: 4. Permit Number . G5. D	SECTION G - COMMUNITY INFORM. nance to administer the community's flood applicable item(s) and sign below. Check in from other documentation that has been information. (Indicate the source and dat in E for a building located in Zone A (withou g) is provided for community floodplain ma ate Permit Issued aw Construction Substantial impr	plain management ordinance of the measurement used in Item signed and sealed by a license sof the elevation data in the Co at a FEMA-issued or community magement purposes. G6. Date Certificate Of Comp	an complete Sections A, B, C (or E), is G8 and G9. If surveyor, engineer, or architect whomments area below.) Issued BFE) or Zone AO. Issued/Occupancy Issued
e local official who is authorized by law or ordid G of this Elevation Certificate. Complete the The information in Section C was taken is authorized by law to certify elevation. A community official completed Section. The following information (Items G4-G: 4. Permit Number G5. D This permit has been is sued for: Ne Elevation of as-built lowest floor (Including I	SECTION G - COMMUNITY INFORM. nance to administer the community's flood applicable item(s) and sign below. Check in from other documentation that has been information. (Indicate the source and dat in E for a building located in Zone A (withou g) is provided for community floodplain ma ate Permit Issued aw Construction Substantial Impropagement) of the building:	plain management ordinance continued in item signed and sealed by a license of the elevation data in the Cout a FEMA-issued or community magement purposes. G6. Date Certificate Of Compowement feet meters (PR) Datum	an complete Sections A, B, C (or E), is G8 and G9. If surveyor, engineer, or architect whomments area below.) Indicate BFE) or Zone AO. Issued BFE) ar Sone AO. Issued Secupancy Issued
e local official who is authorized by law or ordid G of this Elevation Certificate. Complete the . The information in Section C was taken is authorized by law to certify elevation . A community official completed Section . The following information (Items G4-G: 4. Permit Number G5. D This permit has been issued for: Ne Elevation of as-built lowest floor (Including Items G4) depth of flooding at the	SECTION G - COMMUNITY INFORM. nance to administer the community's flood applicable item(s) and sign below. Check in from other documentation that has been information. (Indicate the source and dat in E for a building located in Zone A (without g) is provided for community floodplain material information. ate Permit Issued aw Construction Substantial Impropagement) of the building: building site:	plain management ordinance conthe measurement used in Item signed and sealed by a license of the elevation data in the Cout a FEMA-issued or community magement purposes. G6. Date Certificate Of Compovement feet meters (PR) Datum	an complete Sections A, B, C (or E), is G8 and G9. If surveyor, engineer, or architect whomments area below.) Indicate BFE) or Zone AO. Issued BFE) saved
e local official who is authorized by law or ordid G of this Elevation Certificate. Complete the The information in Section C was taken is authorized by law to certify elevation A community official completed Section The following information (Items G4-G: 4. Permit Number G5. D This permit has been issued for: Ne Elevation of as-built lowest floor (Including I BFE or (in Zone AO) depth of flooding at the	SECTION G - COMMUNITY INFORM. nance to administer the community's flood applicable item(s) and sign below. Check in from other documentation that has been information. (Indicate the source and dat in E for a building located in Zone A (without g) is provided for community floodplain material information. ate Permit Issued aw Construction Substantial Impropagement) of the building: building site:	plain management ordinance continued in item signed and sealed by a license of the elevation data in the Cout a FEMA-issued or community magement purposes. G6. Date Certificate Of Compowement feet meters (PR) Datum	an complete Sections A, B, C (or E), is G8 and G9. If surveyor, engineer, or architect whomments area below.) Indicate BFE) or Zone AO. Issued BFE) saved
e local official who is authorized by law or ordid G of this Elevation Certificate. Complete the The information in Section C was taken is authorized by law to certify elevation. A community official completed Section. The following information (items G4-G5). A Permit Number G5. D This permit has been is for [] Ne Elevation of as-built lowest floor (including items G4-G6). BFE or (in Zone AO) depth of flooding at the O. Community's design flood elevation.	SECTION G - COMMUNITY INFORM. nance to administer the community's flood applicable item(s) and sign below. Check in from other documentation that has been information. (Indicate the source and dat in E for a building located in Zone A (without g) is provided for community floodplain material information. ate Permit Issued aw Construction Substantial Impropagement) of the building: building site:	plain management ordinance conthe measurement used in Item signed and sealed by a license of the elevation data in the Cout a FEMA-issued or community magement purposes. G6. Date Certificate Of Compovement feet meters (PR) Datum	an complete Sections A, B, C (or E), is G8 and G9. If surveyor, engineer, or architect whomments area below.) Indicate BFE) or Zone AO. Issued BFE) saved
e local official who is authorized by law or ordid G of this Elevation Certificate. Complete the	SECTION G - COMMUNITY INFORM nance to administer the community's flood applicable item(s) and sign below. Check in from other documentation that has been information. (Indicate the source and dat in E for a building located in Zone A (withou g) is provided for community floodplain ma ate Permit Issued aw Construction Substantial Impropasement) of the building: building site:	plain management ordinance conthe measurement used in Item signed and sealed by a license of the elevation data in the Cout a FEMA-issued or community magement purposes. G6. Date Certificate Of Compovement feet meters (PR) Datum	is G8 and G9. If surveyor, engineer, or architect whomments area below.) Issued BFE) or Zone AO. Isance/Occupancy Issued
e local official who is authorized by law or ordid G of this Elevation Certificate. Complete the . The information in Section C was taken is authorized by law to certify elevation . A community official completed Section . The following information (Items C4-C: 64. Permit Number . G5. D	SECTION G - COMMUNITY INFORM nance to administer the community's flood applicable item(s) and sign below. Check in from other documentation that has been information. (Indicate the source and dat in E for a building located in Zone A (withou g) is provided for community floodplain ma ate Permit Issued aw Construction Substantial Impropasement) of the building: building site:	plain management ordinance conthe measurement used in Item signed and sealed by a license of the elevation data in the Contra FEMA-issued or community magement purposes. G6. Date Certificate Of Compovement	an complete Sections A, B, C (or E), is G8 and G9. If surveyor, engineer, or architect whomments area below.) Indicate the section of the sec
e local official who is authorized by law or ordid G of this Elevation Certificate. Complete the The Information in Section C was taken is authorized by law to certify elevation A community official completed Section The following information (Items C4-Cist.) The following information (Items C4-Cist.) This permit Number G5. D This permit has been is sued for: New Section of as-built lowest floor (Including Sist.) BFE or (in Zone AO) depth of flooding at the Community's design flood elevation ocal Official a Name	SECTION G - COMMUNITY INFORM. nance to administer the community's flood applicable item(s) and sign below. Check in from other documentation that has been information. (Indicate the source and dat in E for a building located in Zone A (without g) is provided for community floodplain mate ate Permit Issued aw Construction Substantial Impropagament) of the building: building site:	plain management ordinance conthe measurement used in Item signed and sealed by a license of the elevation data in the Contra FEMA-issued or community magement purposes. G6. Date Certificate Of Compovement	an complete Sections A, B, C (or E), is G8 and G9. If surveyor, engineer, or architect whomments area below.) Indicate the section of the sec
e local official who is authorized by law or ordid G of this Elevation Certificate. Complete the The information in Section C was taken is authorized by law to certify elevation A community official completed Section The following information (Items G4-G54. Permit Number G5. D This permit has been issued for: Note the permit has been issued for: Note that has	SECTION G - COMMUNITY INFORM. nance to administer the community's flood applicable item(s) and sign below. Check in from other documentation that has been information. (Indicate the source and dat in E for a building located in Zone A (without g) is provided for community floodplain mate ate Permit Issued aw Construction Substantial Impropagament) of the building: building site:	plain management ordinance conthe measurement used in Item signed and sealed by a license of the elevation data in the Contra FEMA-issued or community magement purposes. G6. Date Certificate Of Compovement	an complete Sections A, B, C (or E), is G8 and G9. If surveyor, engineer, or architect whomments area below.) Indicate the section of the sec
e local official who is authorized by law or ordid G of this Elevation Certificate. Complete the The information in Section C was taken is authorized by law to certify elevation A community official completed Section The following information (Items G4-G: 4. Permit Number G5. D This permit has been issued for: Ne Elevation of as-built lowest floor (Including I BFE or (in Zone AO) depth of flooding at the 0. Community's design flood elevation ocal Official's Name	SECTION G - COMMUNITY INFORM. nance to administer the community's flood applicable item(s) and sign below. Check in from other documentation that has been information. (Indicate the source and dat in E for a building located in Zone A (without g) is provided for community floodplain mate ate Permit Issued aw Construction Substantial Impropagament) of the building: building site:	plain management ordinance conthe measurement used in Item signed and sealed by a license of the elevation data in the Contra FEMA-issued or community magement purposes. G6. Date Certificate Of Compovement	an complete Sections A, B, C (or E), is G8 and G9. If surveyor, engineer, or architect whomments area below.) Indicate BFE) or Zone AO. Issued BFE) saved

Building Photographs


See Instructions for Item A6.

	For Insurance Company Use:
Building Street Address (including Apt., Unit, Suite, and/or Bldg. No.) or P.O. Route and Box No. 1394 Lovestone Drive	Policy Number
City Myrtle Beach State SC ZIP Code 29577	Company NAIC Number


If using the Elevation Certificate to obtain NFIP flood insurance, affix at least two building photographs below according to the instructions for Item A6. Identify all photographs with: date taken; "Front View" and "Rear View"; and, if required, "Right Side View" and "Left Side View." If submitting more photographs than will fit on this page, use the Continuation Page, following.




Front View (1-18-10)



Left Side View (1-18-10)



Rear View (1-18-10)



Storage Enclosure (1-18-10)