U.S. DEPARTMENT OF HOMELAND SECURITY Federal Emergency Management Agency National Flood Insurance Program



OMB No. 1660-0008 Expiration Date: November 30, 2022

ELEVATION CERTIFICATE

Important: Follow the instructions on pages 1-9.

Copy all pages of this Elevation Certificate and all attachments for (1) community official, (2) insurance agent/company, and (3) building owner.

	SEC 1	ION A - PROPERTY	INFORMATION		FOR INSURA	NCE COMPANY US
A1. Building Own Har	er's Name rold D Mishoe	a comparison	din dan		Policy Number	er:
Box No.	et Address (inc 33 Hwy 66	cluding Apt., Unit, Suit	te, and/or Bldg. No.)	or P.O. Route and	Company NA	IC Number:
City Loris			State South (Carolina	ZIP Code 29569	
	cription (Lot ar ty Pin: 253-00	nd Block Numbers, Ta -00-0031	ax Parcel Number, Le	egal Description, e	tc.)	
A4. Building Use	(e.g., Residen	tial, Non-Residential,	Addition, Accessory	etc.) Accessor	у	
A5. Latitude/Long	jitude: Lat	33.96753	Long. 78.89232	Horizont	al Datum: NAD 19	27 × NAD 1983
A6. Attach at leas	st 2 photograpi	hs of the building if th	e Certificate is being	used to obtain floo	od insurance.	
A7. Building Diag	ram Number	1A				
A8. For a building	with a crawls	pace or enclosure(s):				
a) Square for	otage of crawls	space or enclosure(s))	N/A sq ft		
b) Number of	permanent flo	ood openings in the cr	rawlspace or enclosu	re(s) within 1.0 foo	ot above adjacent grad	le 0
c) Total net a	rea of flood or	penings in A8.b	0.00 sq	in		
d) Engineere	ed flood openin	ngs? Yes X	No			
	B					
A9 For a building	with an attach	ed darage				
			N/A ca	4		
a) Square foo	otage of attach	ned garage	N/A sq			
a) Square for b) Number of	otage of attach	ned garage	ttached garage withir	1.0 foot above ac	ljacent grade 0	
a) Square for b) Number of	otage of attach	ned garage		1.0 foot above ac	ljacent grade 0	
a) Square foo b) Number of c) Total net a	otage of attach	ned garageood openings in the at	ttached garage within 0.00 s	1.0 foot above ac	djacent grade 0	
a) Square foo b) Number of c) Total net a	otage of attach f permanent flo area of flood op d flood openin	ned garage ood openings in the at penings in A9.b gs?	ttached garage withir 0.00 s	n 1.0 foot above ad q in		
a) Square foo b) Number of c) Total net a d) Engineere	otage of attach f permanent flo area of flood op d flood openin	ned garage bod openings in the at penings in A9.b gs?	ttached garage withir 0.00 s	n 1.0 foot above ac q in E MAP (FIRM) IN	FORMATION	B3. State
a) Square foo b) Number of c) Total net a d) Engineere	otage of attach f permanent flo area of flood op d flood openin SE unity Name & C	ned garage ood openings in the at penings in A9.b gs?	ttached garage within 0.00 s No INSURANCE RATI	q in MAP (FIRM) IN y Name	FORMATION	B3. State South Carolina
b) Number of c) Total net a d) Engineere B1. NFIP Commu Horry County	otage of attach f permanent flo area of flood op d flood openin SE unity Name & C	ned garage bod openings in the at penings in A9.b gs?	ttached garage within 0.00 s No INSURANCE RATI	q in MAP (FIRM) IN y Name	FORMATION B9. Base Flood Ele	South Carolina
a) Square foo b) Number of c) Total net a d) Engineere B1. NFIP Commu Horry County 34. Map/Panel Number	otage of attach f permanent flo area of flood op d flood openin SE inity Name & C 450104	pod openings in the attended garage	No INSURANCE RATI B2. Count Horry C	q in EMAP (FIRM) IN y Name county B8. Flood	FORMATION B9. Base Flood Ele	South Carolina evation(s)
a) Square foo b) Number of c) Total net a d) Engineere B1. NFIP Commu Horry County 34. Map/Panel Number 45051C0360 B10. Indicate the □ FIS Prof	otage of attach f permanent flo area of flood op d flood openin SE Inity Name & C 450104 B5. Suffix H source of the file FIRM	pod openings in the attention and openings in A9.b gs? Yes I ECTION B – FLOOD Community Number B6 FIRM Index Date 09-17-2003 Base Flood Elevation Community Determined In Item Between Item Betwee	B2. Count Horry C 87. FIRM Panel Effective/ Revised Date 09-23-1999 n (BFE) data or base rmined Other/Sc B9: NGVD 1929	n 1.0 foot above acq in E MAP (FIRM) IN y Name County B8. Flood Zone(s) A flood depth entered	B9. Base Flood Ele (Zone AO, use N/A d in Item B9:	South Carolina evation(s) Base Flood Depth)
a) Square foo b) Number of c) Total net a d) Engineere B1. NFIP Commu Horry County 34. Map/Panel Number 45051C0360 B10. Indicate the □ FIS Prof	otage of attach f permanent flo area of flood op d flood openin SE Inity Name & C 450104 B5. Suffix H source of the file FIRM	pod openings in the attention and openings in A9.b gs? Yes I ECTION B – FLOOD Community Number B6 FIRM Index Date 09-17-2003 Base Flood Elevation Community Determined In Item Between Item Betwee	B2. Count Horry C 87. FIRM Panel Effective/ Revised Date 09-23-1999 n (BFE) data or base rmined Other/Sc B9: NGVD 1929	n 1.0 foot above acq in E MAP (FIRM) IN y Name County B8. Flood Zone(s) A flood depth entered	B9. Base Flood Ele (Zone AO, use N/A	South Carolina evation(s) Base Flood Depth)

ELEVATION CERTIFICATE

OMB No. 1660-0008 Expiration Date: November 30, 2022

IMPORTANT: In these spaces, copy the correspon	ding information from Se	ction A.	FOR IN	SURANC	E COMPANY USE			
Building Street Address (including Apt., Unit, Suite, a 2583 Hwy 66	nd/or Bldg. No.) or P.O. Rou	ite and Box No.	Policy N	lumber:				
City	State ZIP	Code	Compa	ny NAIC N	Number			
Loris South Carolina 29569				1846				
SECTION C - BUILDING	G ELEVATION INFORMA	TION (SURVEY R	EQUIRE	D)				
*A new Elevations are based on: ☐ Const *A new Elevation Certificate will be required wh *C2. Elevations – Zones A1–A30, AE, AH, A (with E Complete Items C2.a–h below according to the Benchmark Utilized: SC RTN GPS Indicate elevation datum used for the elevation ▼ NGVD 1929 ☐ NAVD 1988 ☐ O	nen construction of the build FE), VE, V1–V30, V (with E building diagram specified Vertical Datum s in items a) through h) belo	FE), AR, AR/A, AR in Item A7. In Puer NAVD 88	/AE, AR/	A1-A30, A				
Datum used for building elevations must be the		BFF		1 7 7				
Datum used for building elevations must be the same as that used for the BFE.					Check the measurement used.			
 Top of bottom floor (including basement, cr. 	awlspace, or enclosure floor)	47.3	X feet	meters			
b) Top of the next higher floor		-	N/A	☐ feet	meters			
c) Bottom of the lowest horizontal structural m	ember (V Zones only)		N/A	feet	meters			
d) Attached garage (top of slab)	4.		N/A	☐ feet	meters			
e) Lowest elevation of machinery or equipmer (Describe type of equipment and location in	nt servicing the building Comments)		N/A	feet	meters			
f) Lowest adjacent (finished) grade next to bu	ilding (LAG)		44.8	X feet	meters			
g) Highest adjacent (finished) grade next to be	uilding (HAG)		45.1		meters			
h) Lowest adjacent grade at lowest elevation of structural support	of deck or stairs, including		N/A	_ feet	☐ meters			
SECTION D - SURVE	YOR, ENGINEER, OR AR	CHITECT CERTIF	ICATION	J				
This certification is to be signed and sealed by a lar I certify that the information on this Certificate repre statement may be punishable by fine or imprisonme Were latitude and longitude in Section A provided by	nd surveyor, engineer, or are sents my best efforts to inte ent under 18 U.S. Code, Sec	chitect authorized b rpret the data availa- ction 1001.	y law to c able. I un	ertify elev derstand	vation information. that any false e if attachments,			
Certifier's Name Sean T Williams	License Number 23577			HIIIIIIII	CARO			
Title Professional Land Surveyor			IIIIIIII	SOUTH	LIMB LAND			
Company Name N/A	V		WIIIIII	No.	CAROL AND STATE OF THE PARTY OF			
Address					1.			
1480 Alford RD				Sie	ANIM			
City Conway	State South Carolina	ZIP Code 29526		MAN	WILL WILLIAM			
Signature Sean T. Williams	Date 08-23-2021	Telephone (843) 365-1975	Ext.					
Copy all pages of this Elevation Certificate and all atta	achments for (1) community of	official, (2) insurance	agent/co	mpany, ar	nd (3) building owner.			
Comments (including type of equipment and location Elevation observations were taken with an RTK GP Elevations were converted from NAVD 88 to NGVD	S system with corrections fr		Network S	System (R	TN GPS).			
NOTE: This property is shown in an Zone X OUT zo 2021. These Pending FIRMs reference the NAVD 8		NDING FIRM #450	41C0385	K dated	December 16,			

ELEVATION CERTIFICATE

OMB No. 1660-0008 Expiration Date: November 30, 2022

MPORTANT: In thes	se spaces, copy the correspon	ding information from S	ection A.	AND THE	FOR INSURAL	NCE COMPANY USE
Building Street Addres 2583 H	ess (including Apt., Unit, Suite, and	nd/or Bldg. No.) or P.O. R	oute and B	ox No.	Policy Number	
City		State ZI	IP Code	-	Company NAIG	C Number
Loris			9569	4	All de - 1	
	SECTION E - BUILDING E FOR ZOI	LEVATION INFORMAT NE AO AND ZONE A (W			REQUIRED)	
	(without BFE), complete Items E	E1–E5. If the Certificate is	intended to	support a		
complete Sections A, enter meters.	B,and C. For Items E1–E4, use	natural grade, if available	. Check the	e measuren	nent used. In P	uerto Rico only,
the highest adjac	n information for the following an cent grade (HAG) and the lowes		oxes to sho	ow whether	the elevation is	s above or below
	n floor (including basement, or enclosure) is	2.3	2 N feet	meters	e 🕅 ahove o	or below the HAG
	n floor (including basement,		= [7] 1001	motore) M apose of	Delow the live
	or enclosure) is	2.5	5 ✓ feet	meters	s 🛛 above o	or below the LAG.
E2. For Building Diag	grams 6-9 with permanent flood	openings provided in Ser	ction A Item	s 8 and/or	9 (see pages 1	-2 of Instructions),
the next higher flo the diagrams) of	loor (elevation C2.b in	N/A	A ☐ feet	meters	s □ above o	or Delow the HAG
					_	
E3. Attached garage	Maria de la companya	N//	1 L teet	meters	s	or below the HAG
E4. Top of platform o servicing the buil	of machinery and/or equipment ilding is	N//	A ☐ feet	meters	s above o	or below the HAG
	no flood depth number is availa					
floodplain manag	gement ordinance? Yes	☐ No ☐ Unknown. T	he local off	ficial must o	certify this inform	nation in Section G.
	SECTION F - PROPERTY OF	WNER (OR OWNER'S RE	PRESENT	ATIVE) CE	RTIFICATION	
The property owner o community-issued BF	or owner's authorized representa FE) or Zone AO must sign here.	tive who completes Section The statements in Section	ons A, B, an	nd E for Zon	ne A (without a rect to the best	FEMA-issued or of my knowledge.
Property Owner or Ov	wner's Authorized Representativ	ve's Name				
Address		City		Sta	ata	ZIP Code
Audiess					outh Carolina	ZII OOGO
Signature		Date			lephone	
Comments						
	Control of N					
	· 是明末的智慧区 65					
					☐ Check	here if attachments

ELEVATION CERTIFICATE

OMB No. 1660-0008 Expiration Date: November 30, 2022

MPORTANT: In these spaces, copy the corresponding infor	mation from Section A.	FOR INSURANCE COMPANY USE
Building Street Address (including Apt., Unit, Suite, and/or Bldg. 2583 Hwy 66	No.) or P.O. Route and Box	No. Policy Number:
City State	ZIP Code	Company NAIC Number
Loris South Ca	arolina 29569	
SECTION G - COMMUI	NITY INFORMATION (OPTIC	DNAL)
The local official who is authorized by law or ordinance to admir Sections A, B, C (or E), and G of this Elevation Certificate. Comused in Items G8–G10. In Puerto Rico only, enter meters.		
G1. The information in Section C was taken from other do engineer, or architect who is authorized by law to cert data in the Comments area below.)		
G2. A community official completed Section E for a buildir or Zone AO.	ng located in Zone A (without	a FEMA-issued or community-issued BFE)
G3. The following information (Items G4–G10) is provided	d for community floodplain ma	nagement purposes.
G4. Permit Number G5. Date Perm	nit Issued	G6. Date Certificate of Compliance/Occupancy Issued
G7. This permit has been issued for: New Construct	tion Substantial Improvem	nent
G8. Elevation of as-built lowest floor (including basement) of the building:		feet meters Datum
G9. BFE or (in Zone AO) depth of flooding at the building site:		feet meters Datum
G10. Community's design flood elevation:		feet meters Datum
Local Official's Name	Title	
Community Name	Telephone	
Signature	Date	
Comments (including type of equipment and location, per C2(e)), if applicable)	
		☐ Check here if attachments.

BUILDING PHOTOGRAPHS

ELEVATION CERTIFICATE

See Instructions for Item A6.

OMB No. 1660-0008 Expiration Date: November 30, 2022

IMPORTANT: In these space	FOR INSURANCE COMPANY USE Policy Number:		
Building Street Address (included 2583 Hwy 66			
City	State	ZIP Code	Company NAIC Number
Loris	South Carolina	29569	

If using the Elevation Certificate to obtain NFIP flood insurance, affix at least 2 building photographs below according to the instructions for Item A6. Identify all photographs with date taken; "Front View" and "Rear View"; and, if required, "Right Side View" and "Left Side View." When applicable, photographs must show the foundation with representative examples of the flood openings or vents, as indicated in Section A8. If submitting more photographs than will fit on this page, use the Continuation Page.




Photo One

Photo One Caption

Clear Photo One




Photo Two Caption

Clear Photo Two

BUILDING PHOTOGRAPHS

ELEVATION CERTIFICATE

Continuation Page

OMB No. 1660-0008 Expiration Date: November 30, 2022

IMPORTANT: In these spaces, of	FOR INSURANCE COMPANY USE Policy Number:		
Building Street Address (including 2583 Hwy 66			
City	State	ZIP Code	Company NAIC Number
Loris	South Carolina	29569	

If submitting more photographs than will fit on the preceding page, affix the additional photographs below. Identify all photographs with: date taken; "Front View" and "Rear View"; and, if required, "Right Side View" and "Left Side View." When applicable, photographs must show the foundation with representative examples of the flood openings or vents, as indicated in Section A8.




Photo Three Caption

Clear Photo Three

Photo Four