U.S. DEPARTMENT OF HOMELAND SECURITY Federal Emergency Management Agency National Flood Insurance Program

OMB No. 1660-0008 Expiration Date: November 30, 2018

ELEVATION CERTIFICATE

Important: Follow the instructions on pages 1-9.

Copy all pages of this Elevation Certificate and all attachments for (1) community official, (2) insurance agent/company, and (3) building owner.

SECTION A - PROPERTY INFORMATION					FOR INSUF	FOR INSURANCE COMPANY USE		
A1. Building Own Russell Greene	er's Name					Policy Num	ber:	
A2. Building Stree Box No. 6001 South Kings		cluding Apt., Unit, Suit	e, and/or	Bldg. No.) o	r P.O. Route and	Company N	AIC Number:	
City Myrtle Beach				State South C	arolina	ZIP Code 29575		
A3. Property Des Site #6031 Ocean		nd Block Numbers, Ta ground	ax Parcel	Number, Le	gal Description, e	etc.)		
A4. Building Use	(e.g., Residen	tial, Non-Residential,	Addition,	Accessory,	etc.) Resident	tial		
		3° 37′ 51.3″ N					927 × NAD 1983	
		hs of the building if the				od insurance.		
A7. Building Diag								
		pace or enclosure(s):						
		space or enclosure(s)			130.00 sq ft			
		ood openings in the cr		or enclosur		ot above adjacent gra	ade 2	
		penings in A8.b					A THE STATE OF	
				210.00 3411				
d) Engineere	ed flood openir	gs? Yes XI	No					
A9. For a building	with an attach	ned garage:						
a) Square for	otage of attach	ned garage		N/A sq f	t			
b) Number of	f permanent flo	ood openings in the at	ttached g	arage within	1.0 foot above a	djacent grade N/A		
		penings in A9.b		N/A so				
		gs? Yes 🖂 I	No					
			INCLID A	NOT DATE	MAD (FIDM) IN	FORMATION	100	
D. 1 11510 0		ECTION B - FLOOD		B2. County		IFORMATION	B3. State	
Horry County	inity Name & C	Community Number 450104				South Carolina		
	Number Date E		Effe	RM Panel B8. Flood Zone(s)		B9. Base Flood B (Zone AO, us	B9. Base Flood Elevation(s) (Zone AO, use Base Flood Depth)	
B4. Map/Panel Number		Date	Rev	rised Date				
B4. Map/Panel Number 45051C0694	Н	09-17-2003	08-23-1		AE	14		
Number 45051C0694	н		08-23-1	1999				
Number 45051C0694 B10. Indicate the	H source of the	09-17-2003	08-23-	1999	flood depth entere			
Number 45051C0694 B10. Indicate the	H e source of the	09-17-2003 Base Flood Elevation	08-23-1 n (BFE) di rmined [ata or base f	lood depth entere	ed in Item B9:		
Number 45051C0694 B10. Indicate the FIS Prof	H e source of the file FIRM	09-17-2003 Base Flood Elevation Community Dete	08-23- n (BFE) do rmined [ata or base f Other/So	flood depth enteredurce: NAVD 1988	ed in Item B9:	THE ARREST	
Number 45051C0694 B10. Indicate the FIS Prof	H source of the file X FIRM evation datum	09-17-2003 Base Flood Elevation Community Dete	08-23- n (BFE) do rmined [ata or base f Other/So	flood depth enteredurce: NAVD 1988	ed in Item B9:	OPA)? ☐ Yes ⊠ No	



OMB No. 1660-0008 Expiration Date: November 30, 2018

IMPORTANT: In these spaces, copy the correspond	ing information from Se	ection A.	FOR IN	SURANC	E COMPANY USE
Building Street Address (including Apt., Unit, Suite, and 6001 South Kings Hwy, Site #6031	d/or Bldg. No.) or P.O. Ro	ute and Box No.	Policy	Number:	
City Myrtle Beach	Code 575	Company NAIC Number			
SECTION C - BUILDING	ELEVATION INFORMA	TION (SURVEY R	EQUIRE	D)	
 C1. Building elevations are based on: Construction *A new Elevation Certificate will be required when C2. Elevations – Zones A1–A30, AE, AH, A (with BF Complete Items C2.a–h below according to the Benchmark Utilized: SCCC 5210B 	en construction of the build (E), VE, V1–V30, V (with	BFE), AR, AR/A, AR I in Item A7. In Puer	/AE, AR/	/A1–A30, A	R/AH, AR/AO.
Indicate elevation datum used for the elevations	in items a) through h) bel	ow.			
NGVD 1929					
Datum used for building elevations must be the	same as that used for the	BFE.	Ch	al the see	
a) Top of bottom floor (including basement, crav	ulenaco, or analogura flos		16.1	ix feet	asurement used. meters
	wispace, or enclosure not	")	27.3	⊠ feet	meters
b) Top of the next higher floor		- 1111 X.A.	N/A	=	
c) Bottom of the lowest horizontal structural me	mber (V Zones only)				meters
d) Attached garage (top of slab)			N/A	× feet	meters
 e) Lowest elevation of machinery or equipment (Describe type of equipment and location in 0 	servicing the building Comments)		18.1		meters
f) Lowest adjacent (finished) grade next to build	ding (LAG)		14.0	× feet	meters
g) Highest adjacent (finished) grade next to buil	ding (HAG)		15.5	× feet	meters
 h) Lowest adjacent grade at lowest elevation of structural support 	deck or stairs, including		N/A		meters
SECTION D - SURVEY	OR, ENGINEER, OR AF	CHITECT CERTIF	ICATIO	N	r O
This certification is to be signed and sealed by a land I certify that the information on this Certificate repres statement may be punishable by fine or imprisonmen Were latitude and longitude in Section A provided by	ents my best efforts to int at under 18 U.S. Code, Se	erpret the data availantion 1001.	able. I un	nderstand t	ation information. hat any false e if attachments.
Certifier's Name	License Number	WHATH CAROL			ent.
Ira Hardwick	25085	TH CAROLA	1/4	HTUTH C	AROLINA
Title Professional Engineer		NELSON L.	MARTINIA	SO PROFES	ade
Company Name Nelson L. Hardwick & Associates, Inc.	William III	ASSOCIATES No. 1033	A STATE OF THE PARTY OF THE PAR	No. 2	ad 5085 Ha
Address		To do	STATE OF THE PARTY		ere /
PO Box 15909		THE OF AUTH	THE STATE OF	HAF	DWCHILL
City Surfside Beach	State South Carolina	ZIP Code	18	min	minim
Signature #	Date 08-24-2019	Telephone (843) 238-1142	Ext.		
Copy all pages of this Elevation Certificate and all attack	hments for (1) community	official, (2) insurance	agent/co	mpany, an	d (3) building owner.
Comments (including type of equipment and location 1) A8 & C2(a) refer to a non-structural, unfinished sto 2) C2(e) refers to the A/C unit.					

ELEVATION CERTIFICATE

OMB No. 1660-0008 Poly 1/69 Expiration Date: November 30, 2018

IMPORTANT: In these spaces, copy the correspond	Act als	FOR INSURANCE COMPANY USE			
Building Street Address (including Apt., Unit, Suite, and 6001 South Kings Hwy, Site #6031			ox No.	Policy Number:	DU 32
	State	ZIP Code		Company NAIC N	umber
MACON CONTRACTOR OF THE PROPERTY OF THE PROPER	South Carolina	29575	/EV NOT	DEOLUBED)	
SECTION E – BUILDING EL FOR ZONI	E AO AND ZONE	A (WITHOUT E	SFE)	REQUIRED)	
For Zones AO and A (without BFE), complete Items E1 complete Sections A, B,and C. For Items E1–E4, use nenter meters.	natural grade, if av	ailable. Check the	measurer	nent used. In Puert	to Rico only,
E1. Provide elevation information for the following and the highest adjacent grade (HAG) and the lowest a a) Top of bottom floor (including basement,	check the appropadjacent grade (LA	riate boxes to sho AG).	w whether	the elevation is ab	ove or below
crawlspace, or enclosure) is			meters	above or	below the HAG.
 Top of bottom floor (including basement, crawlspace, or enclosure) is 		feet	meters	above or	below the LAG.
E2. For Building Diagrams 6–9 with permanent flood of	penings provided	in Section A Item	s 8 and/or	9 (see pages 1–2 c	of Instructions),
the next higher floor (elevation C2.b in the diagrams) of the building is		feet	meter	s above or	below the HAG.
E3. Attached garage (top of slab) is		feet	meters	s above or	below the HAG.
E4. Top of platform of machinery and/or equipment		feet	meters	a Dahaya ar D	below the HAG.
servicing the building is E5. Zone AO only: If no flood depth number is available floodplain management ordinance? Yes	le, is the top of the	bottom floor elev	ated in acc		community's
SECTION F - PROPERTY OW	NER (OR OWNER	'S REPRESENT	ATIVE) CE	RTIFICATION	
The property owner or owner's authorized representati community-issued BFE) or Zone AO must sign here. T	ve who completes	Sections A. B. ar	nd E for Zo	ne A (without a FEI	MA-issued or ny knowledge.
Property Owner or Owner's Authorized Representative	's Name				
Address	C	ity	Sta	ate	ZIP Code
Signature	D	ate	Te	lephone	
Comments		118			
				☐ Check her	e if attachments.



OMB No. 1660-0008 Expiration Date: November 30, 2018

IMPORTANT: In these spaces, copy the corr	FOR INSURANCE COMPANY USE		
Building Street Address (including Apt., Unit, S 6001 South Kings Hwy, Site #6031	uite, and/or Bldg. No.) or P.	O. Route and Box No.	Policy Number:
City Myrtle Beach	State South Carolina	ZIP Code 29575	Company NAIC Number
SECTION	ON G - COMMUNITY INFO	RMATION (OPTIONAL)	7-1-1-1
The local official who is authorized by law or or Sections A, B, C (or E), and G of this Elevation used in Items G8–G10. In Puerto Rico only, end G1. The information in Section C was taken engineer, or architect who is authorized ata in the Comments area below.) G2. A community official completed Section Zone AO. G3. The following information (Items G4–	en from other documentation by law to certify elevation of the for a building located in	on that has been signed an information. (Indicate to Zone A (without a FEM)	and sealed by a licensed surveyor, the source and date of the elevation MA-issued or community-issued BFE)
G4. Permit Number	G5. Date Permit Issued		Date Certificate of Compliance/Occupancy Issued
G7. This permit has been issued for: G8. Elevation of as-built lowest floor (including of the building: G9. BFE or (in Zone AO) depth of flooding at the G10. Community's design flood elevation: Local Official's Name		fee	
	, 110	е	
Community Name	Te	lephone	
Signature	Da	te	
Comments (including type of equipment and loc	ation, per C2(e), if applicab	le)	
			Check here if attachments.

BUILDING PHOTOGRAPHS


See Instructions for Item A6.

OMB No. 1660-0008 Expiration Date: November 30, 20

ELEVATION CERTIFICATE

IMPORTANT: In these spaces, c	opy the corresponding information for	rom Section A.	FOR INSURANCE C	OMPANY USE
Building Street Address (including 6001 South Kings Hwy, Site #603	Apt., Unit, Suite, and/or Bldg. No.) or F 1	P.O. Route and Box No.	Policy Number:	BUJ
City	State	ZIP Code	Company NAIC Num	ber
Myrtle Beach	South Carolina	29575		The state of the state of

If using the Elevation Certificate to obtain NFIP flood insurance, affix at least 2 building photographs below according to the instructions for Item A6. Identify all photographs with date taken; "Front View" and "Rear View"; and, if required, "Right Side View" and "Left Side View." When applicable, photographs must show the foundation with representative examples of the flood openings or vents, as indicated in Section A8. If submitting more photographs than will fit on this page, use the Continuation Page.



Front View Photo One Caption

08/24/2019

Clear Photo One




Photo Two

Front & Right Side View Photo Two Caption

08/24/2019

Clear Photo Two



BUILDING PHOTOGRAPHS

Continuation Page

OMB No. 1660-0008

Expiration Date: November 30, 2018

	9	Expiration Date. November 30, 2016
ne corresponding information for	rom Section A.	FOR INSURANCE COMPANY USE
Building Street Address (including Apt., Unit, Suite, and/or Bldg. No.) or P.O. Route and Box No. 6001 South Kings Hwy, Site #6031		
State	ZIP Code	Company NAIC Number
South Carolina	29575	The state of the s
	Unit, Suite, and/or Bldg. No.) or F State	State ZIP Code

If submitting more photographs than will fit on the preceding page, affix the additional photographs below. Identify all photographs with: date taken; "Front View" and "Rear View"; and, if required, "Right Side View" and "Left Side View." When applicable, photographs must show the foundation with representative examples of the flood openings or vents, as indicated in Section A8.




Photo Three Caption Left Side View

08/24/2019

Clear Photo Three



Photo Four

Photo Four Caption Enclosure

08/24/2019

Clear Photo Four