Horry County Government

Code Enforcement Department www.horrycounty.org



88960

Horry County Government & Justice Center 1301 Second Avenue / Suite 1D09 Conway, South Carolina 29526 Phone 843.915.5090 || Fax 843.915.6090

### MEMO OF REVIEW FOR CORRECTNESS AND COMPLETION

In accordance with this community's participation in the National Flood Insurance Program's Community Rating System, all FEMA Elevation Certificates must be correct and complete. The attached Certificate has some incorrect items which are noted here.

Ad Duilding			SECTIO	NA-PROPERT	Y INFORM	ATION	For Insurance Company Use:	
A1. Building	Owner's Name						Policy Number	
A2. Building	Street Address	(including Apt., I	Unit, Suite, and/or Bldg	g. No.) or P.O. Rout	e and Box No	р.	Company NAIC Number	
City	State	ZIP Code			x			
A3. Property	Description (Lo	t and Block Num	bers, Tax Parcel Num	ber, Legal Descript	ion, etc.)			
<ul> <li>A5. Latitude/</li> <li>A6. Attach at</li> <li>A7. Building</li> <li>A8. For a bui</li> <li>a) Squa</li> <li>b) No. c</li> <li>enclosion</li> </ul>	/Longitude: Lat. t least 2 photog Diagram Numb ilding with a cra are footage of c of permanent flo osure(s) walls w	Long raphs of the builder will space or encl rawl space or en ood openings in f ithin 1.0 foot abo	the crawl space or ove adjacent grade		A9. For a b a) Sq b) No wa	rance. building with an atta uare footage of atta of permanent floo ills within 1.0 foot at	d openings in the attached garage	
	I net area of floo neered flood op	od openings in A	.8.b ⊡Yes ⊡No	sq in		tal net area of flood		
u) Liigii						ngineered flood ope		
			ION B - FLOOD INS		MAP (FIR	M) INFORMATIO		
B1. NFIP Cor	mmunity Name	& Community N	umber B2	2. County Name			B3. State	
B4. Map/Pa	nel Number	B5. Suffix	B6. FIRM Index Date	B7. FIRM Effective/Revi	The The Second Second	B8. Flood Zone(s)	B9. Base Flood Elevation(s) (Zo AO, use base flood depth)	
			vation (BFE) data or ba		er (Describe)	53.		
11. Indicate e 12. Is the built	elevation datum	used for BFE in a Coastal Barrie	r Resources System (C	D 1929 INAN CBRS) area or Othe	/D 1988	Other/Source: ted Area (OPA)?	□Yes □	
11. Indicate e 12. Is the build	elevation datum	used for BFE in a Coastal Barrie	Item B9: INGVE r Resources System (C	D 1929 INAN CBRS) area or Othe CBRS I	/D 1988 erwise Protec   OPA	ted Area (OPA)?		
<ol> <li>Indicate e</li> <li>Is the built</li> <li>Designation</li> <li>Building electronstruction</li> <li>*A new Electrons</li> <li>2. Elevations</li> </ol>	elevation datum Iding located in on Date evations are base evation Certificat – Zones A1-A3 a-h below accord	used for BFE in a Coastal Barrie SECTIO sed on: E te will be require 0, AE, AH, A (wi	Item B9: ONGVE r Resources System (C	D 1929 NAV CBRS) area or Othe CBRS C EVATION INFOI gs* Bu f the building is corr V (with BFE), AR, /	/D 1988 erwise Protect OPA RMATION ( ilding Under aplete. AR/A, AR/AE,	SURVEY REQUI	RED)	
11. Indicate e 12. Is the build Designation C1. Building electronstruction *A new Electrons Items C2.a Benchmark	elevation datum Iding located in on Date evations are base evation Certifical – Zones A1-A3 a-h below accord k Utilized	used for BFE in a Coastal Barrie SECTIO sed on: [] te will be require 0, AE, AH, A (wi ding to the buildi	Item B9: NGVE r Resources System (C N C - BUILDING EL Construction Drawing d when construction of ith BFE), VE, V1-V30, V	D 1929       NAV         CBRS) area or Othe       CBRS         CBRS       D         EVATION INFOI       D         gs*       D         f the building is corr       V (with BFE), AR, And         n Item A7.       Vertical Date	/D 1988 erwise Protect OPA RMATION ( ilding Under aplete. AR/A, AR/AE,	SURVEY REQUI Construction* AR/A1-A30, AR/A	RED)	
<ol> <li>Indicate e</li> <li>Is the build</li> <li>Designation</li> <li>Designation</li> <li>Building electrons</li> <li>A new Electrons</li> <li>Elevations</li> <li>Items C2.a</li> <li>Benchmark</li> <li>Indicate electrons</li> </ol>	elevation datum Iding located in on Date evations are base evation Certifica – Zones A1-A3 a-h below accord k Utilized evation datum u	used for BFE in a Coastal Barrie SECTIO sed on: [] te will be require 0, AE, AH, A (wi ding to the buildi	Item B9: NGVE r Resources System (C N C - BUILDING EL Construction Drawing d when construction of ith BFE), VE, V1-V30, ng diagram specified in ations in items a) throu	D 1929       NAV         CBRS) area or Othe       CBRS         CBRS       D         EVATION INFOI       D         gs*       D         f the building is corr       V (with BFE), AR, And         n Item A7.       Vertical Date	/D 1988 erwise Protect   OPA RMATION ( ilding Under ( inplete. AR/A, AR/AE, um IGVD 1929	SURVEY REQUI Construction* AR/A1-A30, AR/A	RED)	
<ol> <li>Indicate e</li> <li>Is the build</li> <li>Designation</li> <li>Designation</li> <li>Building electrons</li> <li>A new Electrons</li> <li>Elevations</li> <li>Items C2.a</li> <li>Benchmark</li> <li>Indicate electrons</li> </ol>	elevation datum Iding located in on Date evations are base evation Certifical – Zones A1-A3 a-h below accord k Utilized evation datum u  S:	used for BFE in a Coastal Barrie SECTIO sed on: [] te will be require 0, AE, AH, A (wi ding to the buildi	Item B9: NGVE r Resources System (C N C - BUILDING EL Construction Drawing d when construction of ith BFE), VE, V1-V30, ng diagram specified in ations in items a) throu	D 1929 O NAV CBRS) area or Othe CBRS O EVATION INFOI gs* O Bu f the building is corr V (with BFE), AR, / n Item A7. Vertical Datu ugh h) below. N	/D 1988 erwise Protect   OPA RMATION ( ilding Under ( inplete. AR/A, AR/AE, um IGVD 1929	SURVEY REQUI Construction* AR/A1-A30, AR/Af	RED)	
<ol> <li>Indicate e</li> <li>Is the build</li> <li>Designation</li> <li>Designation</li> <li>Building electrons</li> <li>A new Electrons</li> <li>Elevations</li> <li>Items C2.a</li> <li>Benchmark</li> <li>Indicate electrons</li> </ol>	elevation datum Iding located in on Date evations are base evation Certifican – Zones A1-A3 a-h below accord k Utilized evation datum u S: Y LCHEC	used for BFE in a Coastal Barrie SECTIO sed on: [] te will be require 0, AE, AH, A (wi ding to the buildi	Item B9: NGVE r Resources System (C N C - BUILDING EL Construction Drawing d when construction of ith BFE), VE, V1-V30, ng diagram specified in ations in items a) throu	D 1929 O NAV CBRS) area or Othe CBRS O EVATION INFOI gs* O Bu f the building is corr V (with BFE), AR, / n Item A7. Vertical Datu ugh h) below. N	AD 1988 erwise Protect I OPA RMATION ( ilding Under of ilding Under of aplete. AR/A, AR/AE, am IGVD 1929	SURVEY REQUI Construction* AR/A1-A30, AR/Af	RED)	

U.S. DEPARTMENT OF HOMELAND SECURITY Federal Emergency Management Agency National Flood Insurance Program

119/63 -

OMB No. 1660-0008 Expiration Date: November 30, 2018

# **ELEVATION CERTIFICATE**

Important: Follow the instructions on pages 1-9.

Copy	all	pages	of this	Elevation	Certificate a	nd al	I attachments	for (	1)	community	official.	(2)	insurance ad	ent/company	, and (3	) building ow	vner.

SECTION A – PROPERTY INFORMATION	FOR INSURANCE COMPANY USE
A1. Building Owner's Name RONALD RAYMOND CWIKLINSKI	Policy Number:
<ul> <li>A2. Building Street Address (including Apt., Unit, Suite, and/or Bldg. No.) or P.O. Route and Box No.</li> <li>225 AVENUE OF THE PALMS </li> </ul>	Company NAIC Number:
City State MYRTLE BEACH South Carolina	ZIP Code 29579
A3. Property Description (Lot and Block Numbers, Tax Parcel Number, Legal Description, etc.) LOT 32, PHASE 1, THE BLUFFS ON THE WATERWAY; PIN# 420-03-03-0002	)
A4. Building Use (e.g., Residential, Non-Residential, Addition, Accessory, etc.) RESIDENTI	IAL
A5. Latitude/Longitude: Lat. 33°44'40.46" Long78°51'45.85" Horizontal I	Datum: 🔲 NAD 1927 🛛 NAD 1983
A6. Attach at least 2 photographs of the building if the Certificate is being used to obtain flood	insurance.
A7. Building Diagram Number 1A	
A8. For a building with a crawlspace or enclosure(s):	
a) Square footage of crawlspace or enclosure(s) N/A sq ft	
b) Number of permanent flood openings in the crawlspace or enclosure(s) within 1.0 foot a	above adjacent grade N/A
c) Total net area of flood openings in A8.b N/A sq in	2
d) Engineered flood openings? Yes No	
A9. For a building with an attached garage:	
a) Square footage of attached garage 762.00 sq ft	-
b) Number of permanent flood openings in the attached garage within 1.0 foot above adjac	cent grade N/A
c) Total net area of flood openings in A9.b N/A sq in	
d) Engineered flood openings?  Yes X No	
SECTION B - FLOOD INSURANCE RATE MAP (FIRM) INFO	RMATION
B1. NFIP Community Name & Community Number HORRY COUTNY 450104	B3. State South Carolina
Number Date Effective/ Zone(s) critical Revised Date	<ul> <li>B9. Base Flood Elevation(s) (Zone AO, use Base Flood Depth)</li> <li>9</li> </ul>
B10. Indicate the source of the Base Flood Elevation (BFE) data or base flood depth entered in         Image: B10. Indicate the source of the Base Flood Elevation (BFE) data or base flood depth entered in         Image: B12. Indicate elevation datum used for BFE in Item B9: Image: System (CBRS) area or Otherwise	] Other/Source:
Designation Date:	
EMA Form 086-0-33 (7/15) Replaces all previous editions.	Form Page 1 of

ELEVATION CERTIFICATE			o. 1660-0 on Date:	November 30, 20
IMPORTANT: In these spaces, copy the co	prresponding information from Section A.	FOR	SURAN	CE COMPANY U
Building Street Address (including Apt., Unit 225 AVENUE OF THE PALMS	. Policy	Policy Number:		
City MYRTLE BEACH	Compa	any NAIC	Number	
SECTION C - B	UILDING ELEVATION INFORMATION (SURVE	YREQUIRE	D)	
and the second	And the second statement of the se			had Canadauation
	Construction Drawings* Building Under Co guired when construction of the building is complete	and a second	X FIDE	shed Construction
			44 400	
Complete Items C2.a-h below accord	A (with BFE), VE, V1–V30, V (with BFE), AR, AR/A ing to the building diagram specified in Item A7. In I	Puerto Rico o	nlv. enter	meters.
Benchmark Utilized: SC VRS	Vertical Datum: CONVERTED			
Indicate elevation datum used for the	elevations in items a) through h) below.			
X NGVD 1929 NAVD 198	8 Other/Source:			
Datum used for building elevations mu	st be the same as that used for the BFE.	Cha	als the as	
(a) Top of bothom floor (industing boo	mont oroudonooo or ondoowo floor)	30.45	IX feet	easurement used
<ul> <li>Top of bottom floor (including base</li> </ul>	ment, crawispace, or enclosure floor)	40.45	-	
b) Top of the next higher floor			X feet	meters
c) Bottom of the lowest horizontal stru	ctural member (V Zones only)	N/A	[] feet	meters
<ul> <li>Attached garage (top of slab)</li> </ul>		29.85	× feet	meters
<ul> <li>Lowest elevation of machinery or e (Describe type of equipment and lo</li> </ul>	quipment servicing the building	30.00	X feet	meters
f) Lowest adjacent (finished) grade no	ext to building (LAG)	29.30	X feet	meters
g) Highest adjacent (finished) grade n		29.60	X feet	meters
h) Lowest adjacent grade at lowest ele			6.00	
structural support		N/A	feet	meters
SECTION D - S	SURVEYOR, ENGINEER, OR ARCHITECT CER	TIFICATION	١	
I certify that the information on this Certifica statement may be punishable by fine or imp	by a land surveyor, engineer, or architect authorize the represents my best efforts to interpret the data a prisonment under 18 U.S. Code, Section 1001. povided by a licensed land surveyor?	vailable. I un	derstand	vation information that any false e if attachments.
	License Number			
Certifier's Name ERIC N. WILSON, PLS	29524		WITH	CARO
Title REGISTERED PROFESSIONAL LAND SU	RVEYOR	Inn	OUSIONA	HAND SUNT
Company Name ROBERT A. WARNER & ASSOCIATES, IN	с.	"IIIIIIIIIIIIIIIIIIIIIIIIIIIIIIIIIIIII	No.	29824
Address 726 8TH AVENUE NORTH			10	A
City MYRTLE BEACH	StateZIP CodeSouth Carolina29577		TILL N	WILS
Signature - 2/1	Date 11/18/2019 Telephone (843) 626-660	Ext.		
Copy all pages of this Elevation Certificate and	d all attachments for (1) community official, (2) insurate	nce agent/con	npany, an	d (3) building own
Comments (including type of equipment and C2a. FINISHED FLOOR C2b. SECOND STORY C2d. ATTACHED GARAGE C2e. PAD MOUNTED HVAC	l location, per C2(e), if applicable)			
JOB No. 190546				
		1		
EMA Form 086-0-33 (7/15)	Replaces all previous editions.	1.1		Form Page 2

123

ŝ

ELEVATION CERTIFICATE			E	Expiration Date:	November 30, 201
IMPORTANT: In these spaces, copy th	ne corresponding information fro	om Section A.		FOR INSURAN	ICE COMPANY US
Building Street Address (including Apt., 225 AVENUE OF THE PALMS	Unit, Suite, and/or Bldg. No.) or P.	O. Route and Bo	ox No.	Policy Number:	
City MYRTLE BEACH	State South Carolina	ZIP Code 29579		Company NAIC	Number
SECTION E -	BUILDING ELEVATION INFORI FOR ZONE AO AND ZONE	MATION (SURV A (WITHOUT B	EY NOT F	REQUIRED)	
For Zones AO and A (without BFE), con complete Sections A, B,and C. For Items enter meters.					
<ul> <li>E1. Provide elevation information for the the highest adjacent grade (HAG) a</li> <li>a) Top of bottom floor (including based)</li> </ul>	and the lowest adjacent grade (LAC	ate boxes to sho 3).	w whether	the elevation is	above or below
crawlspace, or enclosure) is b) Top of bottom floor (including ba		[] feet	meters	above or	below the HAG
crawlspace, or enclosure) is			meters		below the LAG
E2. For Building Diagrams 6–9 with per the next higher floor (elevation C2.t the diagrams) of the building is			8 and/or 9		2 of Instructions),
E3. Attached garage (top of slab) is			meters		below the HAG
E4. Top of platform of machinery and/or servicing the building is	r equipment		meters		below the HAG
our riving the balloning to	nhor is available, is the top of the b		-		
floodplain management ordinance? SECTION F – PR		n. The local offices <b>REPRESENTA</b>	cial must ce TIVE) CEF	ertify this inform	ation in Section G.
floodplain management ordinance? SECTION F – PR The property owner or owner's authorize community-issued BFE) or Zone AO mu Property Owner or Owner's Authorized F	Yes No Unknown	a. The local offices of the local office of the local offices of the local offices of the local office of the local offices offices of the local offices offices offices of the local offices of the local offices offic	cial must ce TIVE) CEF d E for Zon	ertify this inform <b>RTIFICATION</b> e A (without a F ect to the best o	ation in Section G.
floodplain management ordinance? SECTION F – PR The property owner or owner's authorized community-issued BFE) or Zone AO mu Property Owner or Owner's Authorized F Address	Yes No Unknown	n. The local offices <b>REPRESENTA</b> ections A, B, and ctions A, B, and	cial must ce <b>ATIVE) CEP</b> d E for Zon E are corre Stat	ertify this inform <b>RTIFICATION</b> e A (without a For bect to the best of e	ation in Section G. EMA-issued or f my knowledge.
SECTION F – PR The property owner or owner's authorized community-issued BFE) or Zone AO mu Property Owner or Owner's Authorized F Address Signature	Yes No Unknown	n. The local offices <b>REPRESENTA</b> ections A, B, and ctions A, B, and	cial must ce <b>ATIVE) CEP</b> d E for Zon E are corre Stat	ertify this inform <b>RTIFICATION</b> e A (without a F ect to the best o	ation in Section G. EMA-issued or f my knowledge.
floodplain management ordinance? SECTION F – PR The property owner or owner's authorized community-issued BFE) or Zone AO mu Property Owner or Owner's Authorized F Address	Yes No Unknown	n. The local offices <b>REPRESENTA</b> ections A, B, and ctions A, B, and	cial must ce <b>ATIVE) CEP</b> d E for Zon E are corre Stat	ertify this inform <b>RTIFICATION</b> e A (without a For bect to the best of e	ation in Section G. EMA-issued or f my knowledge.
floodplain management ordinance? SECTION F – PR The property owner or owner's authorized community-issued BFE) or Zone AO mu Property Owner or Owner's Authorized F Address Signature	Yes No Unknown	n. The local offices <b>REPRESENTA</b> ections A, B, and ctions A, B, and	cial must ce <b>ATIVE) CEP</b> d E for Zon E are corre Stat	ertify this inform <b>RTIFICATION</b> e A (without a For bect to the best of e	ation in Section G. EMA-issued or f my knowledge.

Building Street Address (including Apt., Unit, Suite, and/or Bidg, No.) or P.O. Route and Box No.         Policy Number:           225 AVENUE OF THE PALMS         Company NAIC Number           City         State         2J979           Company NAIC Number         Sectrio O G - COMMUNITY INFORMATION (OPTIONAL)           The local official two is authorized by law or ordinance to administer the community's floodplain management ordinance can complete Sections A, B, C (or E), and G of this Elevation Cartificate. Complete the applicable item(s) and sign below. Check the measurement used in Items 36-010. In Puert Roice only, enter meters.           G1         The Information in Section C was taken from other documentation that has been signed and sealed by a licensed surveyor, argineer, or architect who is authorized by law to certify elevation information. (Indicate the source and date of the elevation data in the Comments area below.)           G2         A community official completed Section E for a building located in Zone A (without a FEMA-Issued or community-issued BFE) or Zone AO.           G3         The following information (Items G4–G10) is provided for community floodplain management purposes.           G4. Permit Number         G5. Date Permit Issued         G6. Date Certificate of Compliance/Occupancy Issued           G7. This permit has been issued for:         Inever Social Social Compliance/Occupancy Issued         G6. Date Certificate of Compliance/Occupancy Issued           G7. This permit has been issued for:         Inever Social Soc	ELEVATION CERTIFICATE			OMB No. 1660-0008 Expiration Date: November 30, 2018
City       State       ZIP Code       Company NAIC Number         MYRTLE BEACH       South Cardina       29579       Company NAIC Number         SECTON G - COMMUNITY INFORMATION (OPTIONAL)       Image: Company NAIC Number       Sections A, B, C (or E), and G of this Elevation Cardinates the community's floodplain management ordinance can complete Sections A, B, C (or E), and G of this Elevation Cardinates the community's floodplain management ordinance can complete Sections A, B, C (or E), and G of this Elevation Cardinates the community's floodplain management ordinance can complete sections A, B, C (or E), and G of this Elevation Cardinates the community floodplain management ordinance and card of the elevation data in the Commonsta rare abdow.         G1       The Information in Section C was taken from other documentation that has been signed and sealed by a licensed surveyor, engineer, or architect who is subtracted by law to certify elevation information. (Indicate the source and Gate of the elevation data in the Commonsta rare abdow.)         G2       A community official completed Section E for a building located in Zone A (without a FEMA-issued or community-issued BFE)         G3.       The following information (Items 64–610) is provided for community floodplain management purposes.         G4.       Permit Number       G5. Date Permit Issued       G6. Date Cartificate of Compliance/Occupancy Issued         G7.       This permit has been issued for:       Invert Construction Substantial Improvement       G8. Elevation of as-built lowest floor (including basement)       Interest Datum       G10         <	Building Street Address (including Apt.,			FOR INSURANCE COMPANY USE o. Policy Number:
MNRTLE BEACH     South Cardina     29579       SECTION 5 – COMMUNITY INFORMATION (OPTIONAL)       The bad official who is authorade by law of continents. Complete the applicabile filter(s) and sign below. Check the measurement used in hems Ge-G10. In Puerto Rice only, enter meters.       G1.     In Information in Section C was taken from other documentation that has been signed and sealed by a licensed surveyor, engineer, or architect who is authorized by law to certify elevation information. (Indicate the source and date of the elevation date in the Comments area below.)       G2.     A community official completed Section E for a building located in Zone A (without a FEMA-Issued or community-Issued BFE) or Zone AO.       G3.     The following information (Items G4—G10) is provided for community floodplain management purposes.       G4.     Fermit Number     G5. Date Permit Issued     G6. Date Certificate of Compliance/Occupancy Issued       G7.     This permit has been issued for:     In New Construction [ Substantial Improvement]       G8.     BFE or (in Zone AO) depth of flooding at the building site:     Image: maters is batum       G10.     Community's design flood elevation:     Title       G20.     Date     Title				
The local official who is authorized by law or ordinance to administer the community's floodplain management ordinance can complete Sections A, B, C (or E), and G of this Elevation Cartificate. Complete the applicable item(s) and sign below. Check the measurement used in items GS-G10. In Pured Rice only, enter meters.         G1       The information in Section C was taken from other documentation that has been signed and sealed by a licensed surveyor, engineer, or architect who is authorized by law to certify elevation information. (Indicate the source and date of the elevation data in the Community area below.)         G2       A community official completed Section E for a building located in Zone A (without a FEMA-Issued or community-issued BFE) or Zone AO.         G3.       The following information (Items G4–G10) is provided for community floodplain management purposes.         G4.       Permit Number       G5. Date Permit Issued       G6. Date Cartificate of Compliance/Occupancy Issued         G7.       This permit has been issued for:       New Construction   Substantial Improvement       G8.       BFE or (in Zone AO) depth of flooding at the building site:				Company NAIC Number
Sections A, B, C (or E), and C of this Elevation Cartificate. Complete the applicable item(s) and sign below. Check the measurement used in Items 65–610. In Puerto Rico only, enter meters.         G1.       The information in Section C was taken from other documentation that has been signed and sealed by a licensed surveyor, engineer, or architect who is a subtorized by law to certify elevation information. (Indicate the source and date of the elevation data in the Comments area below.)         G2.       A community official completed Section E for a building located in Zone A (without a FEMA-issued or community-issued BFE) or Zone AO.         G3.       The following information (Items 64–610) is provided for community floodplain management purposes.         G4.       Permit Number       G5. Date Permit Issued       G6. Date Cartificate of Compliance/Occupancy Issued         G7.       This permit has been issued for:       New Construction       Substantial Improvement         G8.       Elevation of as-built lowest floor (including basement)       effect       meters       Datum         G10.       Community's design flood elevation:       if feet       meters       Datum         G10.       Community's design flood elevation:       if elephone       Signature       Date         Comments (including type of equipment and location, per C2(e), If applicable)       Comments (including type of equipment and location, per C2(e), If applicable)		SECTION G - COMMUNITY INFO	ORMATION (OPTION	AL)
engineer, or architect who is authorized by law to certify elevation information. (Indicate the source and date of the elevation data in the Community area below.)	Sections A, B, C (or E), and G of this El	evation Certificate. Complete the		
Canage       or Zone AO.         G3.       The following information (Items 64–610) is provided for community floodplain management purposes.         G4.       Permit Number       G5. Date Permit Issued       G6. Date Certificate of Compliance/Occupancy Issued         G7.       This permit has been issued for:       Inversion Issued stabulation (Items 64–610) is provided for community floodplain management purposes.         G7.       This permit has been issued for:       Inversion Issued	engineer, or architect who is a	uthorized by law to certify elevati	on that has been sign on information. (Indica	ned and sealed by a licensed surveyor, ate the source and date of the elevation
G4. Permit Number       G5. Date Permit Issued       G6. Date Certificate of Compliance/Occupancy Issued         G7. This permit has been issued for:         New Construction   Substantial Improvement         G8. Elevation of as-built lowest floor (including basement)         feet   meters Datum         G9. BFE or (in Zone AO) depth of flooding at the building site:         feet   meters Datum         G10. Community's design flood elevation:         feet   meters Datum         Local Official's Name       Title         Community Name       Telephone         Signature       Date         Comments (including type of equipment and location, per C2(e), if applicable)	or Zone AO.		AU-	
G7. This permit has been issued for:       New Construction       Substantial Improvement         G8. Elevation of as-built lowest floor (including basement)       Ifeet       meters       Datum         G9. BFE or (in Zone AO) depth of flooding at the building site:       Ifeet       meters       Datum         G10. Community's design flood elevation:       Ifeet       meters       Datum         Community Name       Telephone         Signature       Date         Comments (including type of equipment and location, per C2(e), if applicable)		is 64-610) is provided for comm	iunity noouplain mana	agement purposes.
G8.       Elevation of as-built lowest floor (including basement) of the building:	G4. Permit Number	G5. Date Permit Issued	(	
Signature Date Comments (including type of equipment and location, per C2(e), if applicable)			a series	and the second se
Comments (including type of equipment and location, per C2(e), if applicable)	Community Name	т	elephone	
	Signature	D	ate	
	Berlin and Andrews		1.	Albert
Check here if attachments				
Check here if attachments				
Check here if attachments				
				Check here if attachments.

#### **ELEVATION CERTIFICATE**

#### **BUILDING PHOTOGRAPHS**

See Instructions for Item A6.

OMB No. 1660-0008 Expiration Date: November 30, 2018

	ss (including Apt., Uni	corresponding information t, Suite, and/or Bldg. No.) or		FOR INSURANCE COMPANY USE Policy Number:
City MYRTLE BEACH	/	State South Carolina	ZIP Code 29579	Company NAIC Number

If using the Elevation Certificate to obtain NFIP flood insurance, affix at least 2 building photographs below according to the instructions for Item A6. Identify all photographs with date taken; "Front View" and "Rear View"; and, if required, "Right Side View" and "Left Side View." When applicable, photographs must show the foundation with representative examples of the flood openings or vents, as indicated in Section A8. If submitting more photographs than will fit on this page, use the Continuation Page.





Photo One Caption FRONT

Clear Photo One



FEMA Form 086-0-33 (7/15)

Replaces all previous editions.

## **BUILDING PHOTOGRAPHS**

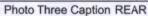
Continuation Page

OMB No. 1660-0008 Expiration Date: November 30, 2018

Building Street Address	(including Apt., Unit,	rresponding information fro Suite, and/or Bldg. No.) or P.C		x No.	FOR INSURANCE COMPANY USE Policy Number:
225 AVENUE OF THE F	ALMS				
City MYRTLE BEACH	/	State South Carolina	ZIP Code 29579	/	Company NAIC Number

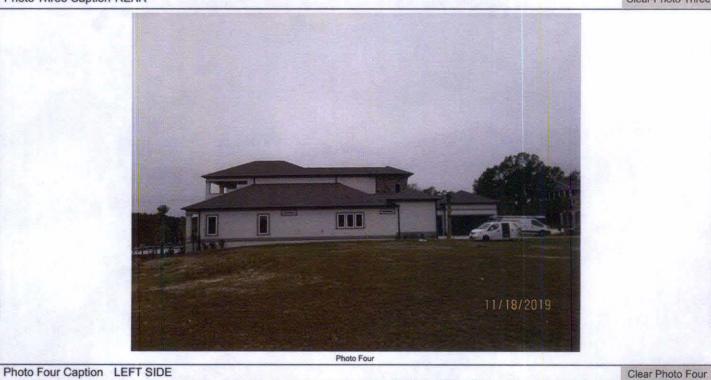
If submitting more photographs than will fit on the preceding page, affix the additional photographs below. Identify all photographs with: date taken; "Front View" and "Rear View"; and, if required, "Right Side View" and "Left Side View." When applicable, photographs must show the foundation with representative examples of the flood openings or vents, as indicated in Section A8.





**ELEVATION CERTIFICATE** 

**Clear Photo Three** 



FEMA Form 086-0-33 (7/15)

Replaces all previous editions.