I.S. DEPARTMENT OF HOMELAND SECURITY ederal Emergency Management Agency lational Flood Insurance Program		OMB No. 1660-00 Expiration Date: N	08 lovember 30, 20
ELEVATION CERTI Important: Follow the instructions or	All All and the second second second	23He	1-17
copy all pages of this Elevation Certificate and all attachments for (1) community of	ficial, (2) insurance a	agent/company, and	(3) building own
SECTION A – PROPERTY INFORMATION		FOR INSURANCI	E COMPANY US
A1. Building Owner's Name HABITAT FOR HUMANITY OF HORRY COUNTY, INC.		Policy Number:	
 A2. Building Street Address (including Apt., Unit, Suite, and/or Bldg. No.) or P.C Box No. 1048 MISTLETOE COURT 	D. Route and	Company NAIC N	lumber:
City State MYRTLE BEACH South Carolin	na	ZIP Code 29579	
A3. Property Description (Lot and Block Numbers, Tax Parcel Number, Legal D LOT 26, PHASE 2-B ADDITION, VILLAGE OF DREAMS SUBDIVISION PIN# 4	and the second se		
A4. Building Use (e.g., Residential, Non-Residential, Addition, Accessory, etc.)	RESIDENTIAL		
A5. Latitude/Longitude: Lat. 33.739437 Long78.940767		m: 🗌 NAD 1927	NAD 1983
A8. For a building with a crawlspace or enclosure(s):			
 A8. For a building with a crawlspace or enclosure(s): a) Square footage of crawlspace or enclosure(s) b) Number of permanent flood openings in the crawlspace or enclosure(s) c) Total net area of flood openings in A8.b 0 sq in d) Engineered flood openings? □ Yes X No A9. For a building with an attached garage: a) Square footage of attached garage 0 sq ft b) Number of permanent flood openings in the attached garage within 1.0 ft c) Total net area of flood openings? □ Yes X No 	within 1.0 foot abov		0
 a) Square footage of crawlspace or enclosure(s)	within 1.0 foot abov	grade	0
 a) Square footage of crawlspace or enclosure(s) <u>0</u> sq ft b) Number of permanent flood openings in the crawlspace or enclosure(s) c) Total net area of flood openings in A8.b <u>0</u> sq in d) Engineered flood openings? <u>Yes</u> <u>No</u> A9. For a building with an attached garage: a) Square footage of attached garage <u>0</u> sq ft b) Number of permanent flood openings in the attached garage within 1.0 ft c) Total net area of flood openings in A9.b <u>0</u> sq in 	within 1.0 foot abov	grade	0 0 State th Carolina
 a) Square footage of crawlspace or enclosure(s) b) Number of permanent flood openings in the crawlspace or enclosure(s) c) Total net area of flood openings in A8.b d) Engineered flood openings? Yes No A9. For a building with an attached garage: a) Square footage of attached garage a) Square footage of attached garage b) Number of permanent flood openings in the attached garage within 1.0 flood c) Total net area of flood openings in A9.b d) Engineered flood openings? Yes No B1. NFIP Community Name & Community Number B2. County Name	within 1.0 foot abov	grade ATION B3. Sout s) B9. Base Floo	State th Carolina od Elevation(s)
a) Square footage of crawlspace or enclosure(s) 0 sq ft b) Number of permanent flood openings in the crawlspace or enclosure(s) c) Total net area of flood openings in A8.b 0 sq in d) Engineered flood openings? Yes X No A9. For a building with an attached garage: a) Square footage of attached garage 0 sq ft b) Number of permanent flood openings in the attached garage within 1.0 f c) Total net area of flood openings in A9.b 0 sq in d) Engineered flood openings? Yes X No SECTION B – FLOOD INSURANCE RATE MAI B1. NFIP Community Name & Community Number B2. County Name HORRY B5. Suffix B6. FIRM Index B7. FIRM Panel B4. Map/Panel B5. Suffix B6. FIRM Index B7. FIRM Panel	foot above adjacent P (FIRM) INFORM B8. Flood Zone(s X & AE depth entered in Iter	grade ATION S) B9. Base Flood (Zone AO Flood Der 24	State th Carolina od Elevation(s)
a) Square footage of crawlspace or enclosure(s) 0 sq ft b) Number of permanent flood openings in the crawlspace or enclosure(s) c) Total net area of flood openings in A8.b 0 sq in d) Engineered flood openings? Yes No A9. For a building with an attached garage: a) Square footage of attached garage 0 sq ft b) Number of permanent flood openings in the attached garage within 1.0 ft c) Total net area of flood openings in A9.b 0 sq in d) Engineered flood openings? Yes No c) Total net area of flood openings in A9.b 0 sq in d) Engineered flood openings? Yes No Section B – FLOOD INSURANCE RATE MAI B1. NFIP Community Name & Community Number B2. County Nam HORRY COUNTY, 450104 B7. FIRM Panel B4. Map/Panel B5. Suffix B6. FIRM Index B7. FIRM Panel Number H 09/17/2003 B7. FIRM Panel Effective/ Revised Date B10. Indicate the source of the Base Flood Elevation (BFE) data or base flood of B10. Indicate the source of the Base Flood Elevation (BFE)	foot above adjacent P (FIRM) INFORM B8. Flood Zone(s X & AE depth entered in Iter	grade ATION S) B9. Base Flood (Zone AO Flood Der 24	State th Carolina od Elevation(s)

SECTION C – BUILDING ELL C1. Building elevations are based on: □ Construction *A new Elevation Certificate will be required when cartificate will be be be and the build be been cartificated will be be any state of the build be been cartificated will be be be any state of the build be been cartificated will be be be any state of the build be been cartificated will be be be any state of the build be been cartificated will be be been cartificated will be be be been car	Bldg. No.) or P.O. Rou te ZIP th Carolina 295 EVATION INFORMAT on Drawings* Build Drawings* Build Draw	Code 79 TION (SURVEY R Iding Under Constru- ing is complete. FE), AR, AR/A, AR in Item A7. In Puer : CONVERTED WIT	Policy Compa EQUIRE Inction*	A1–A30, AR/AH, AR/A nly, enter meters.	tion
1048 MISTLETOE COURT City Stat MYRTLE BEACH Sou SECTION C – BUILDING ELL C1. Building elevations are based on: Construction *A new Elevation Certificate will be required when car C2. Elevations – Zones A1–A30, AE, AH, A (with BFE), Complete Items C2.a–h below according to the build Benchmark Utilized: SC VRS Indicate elevation datum used for the elevations in it X NGVD 1929 NAVD 1988 Other/S Datum used for building elevations must be the sam a) Top of bottom floor (including basement, crawlsp	te ZIP th Carolina 295 EVATION INFORMA on Drawings* Build Destruction of the build VE, V1–V30, V (with B ding diagram specified Vertical Datum ems a) through h) belo Source:	Code 79 TION (SURVEY R Iding Under Constru- ing is complete. 0FE), AR, AR/A, AR in Item A7. In Puer : CONVERTED WIT	Compa EQUIRE Inction*	Any NAIC Number	
MYRTLE BEACH Sou SECTION C – BUILDING ELL C1. Building elevations are based on: Construction *A new Elevation Certificate will be required when colspan="2">Construction *A new Elevation Certificate will be required when colspan="2">Construction *A new Elevation Certificate will be required when colspan="2">Construction *A new Elevation Certificate will be required when colspan="2">Construction *A new Elevation Certificate will be required when colspan="2">C2. Elevations – Zones A1–A30, AE, AH, A (with BFE), Complete Items C2.a–h below according to the build Benchmark Utilized: SC VRS Indicate elevation datum used for the elevations in it NGVD 1929 NAVD 1988 Other/S Datum used for building elevations must be the same a) Top of bottom floor (including basement, crawlsp)	th Carolina 295 EVATION INFORMATION INFORMATION INFORMATION INFORMATION OF the build on Drawings* Build bonstruction of the build VE, V1–V30, V (with B ding diagram specified Vertical Datum ems a) through h) below Source:	TION (SURVEY R Iding Under Constru- ing is complete. SFE), AR, AR/A, AR in Item A7. In Puer : CONVERTED WIT	EQUIRE Iction* AE, AR/ o Rico o	D) Finished Construct A1–A30, AR/AH, AR/A nly, enter meters.	
 C1. Building elevations are based on: ☐ Construction *A new Elevation Certificate will be required when cards. C2. Elevations – Zones A1–A30, AE, AH, A (with BFE), Complete Items C2.a–h below according to the build Benchmark Utilized: <u>SC VRS</u> Indicate elevation datum used for the elevations in it ⊠ NGVD 1929 ☐ NAVD 1988 ☐ Other/S Datum used for building elevations must be the same a) Top of bottom floor (including basement, crawlsp) 	on Drawings*	Iding Under Constru- ing is complete. SFE), AR, AR/A, AR in Item A7. In Puer : CONVERTED WIT	AE, AR/	A1–A30, AR/AH, AR/A nly, enter meters.	
 *A new Elevation Certificate will be required when cartility of the second s	Dinstruction of the build VE, V1–V30, V (with B ding diagram specified Vertical Datum ems a) through h) belo Source:	ing is complete. BFE), AR, AR/A, AR in Item A7. In Puer CONVERTED WIT	AE, AR/ o Rico o	A1–A30, AR/AH, AR/A nly, enter meters.	
 NGVD 1929 NAVD 1988 Other/S Datum used for building elevations must be the sam a) Top of bottom floor (including basement, crawlsp 	Source:	ow.			
a) Top of bottom floor (including basement, crawlsp	e as that used for the I				
		BFE.	Che	eck the measurement u	sed
	ace, or enclosure floor	r) <u>26</u> . 82	-	🗙 feet 🗌 meters	
 b) Top of the next higher floor 		N/A	-	x feet meters	
c) Bottom of the lowest horizontal structural member	er (V Zones only)	<u>N/A</u>	-	X feet meters	
d) Attached garage (top of slab)		<u> </u>	-	X feet meters	
 e) Lowest elevation of machinery or equipment service (Describe type of equipment and location in Com 	vicing the building ments)	26, 44 🧸	-	X feet meters	
f) Lowest adjacent (finished) grade next to building	(LAG)	26. 14	_	X feet meters	
g) Highest adjacent (finished) grade next to building	g (HAG)	26. 20 <	-	X feet meters	
 h) Lowest adjacent grade at lowest elevation of dec structural support 	k or stairs, including	<u>N/A</u> .		X feet I meters	
SECTION D - SURVEYOR,	ENGINEER, OR AR	CHITECT CERTIF	ICATIO	N	
This certification is to be signed and sealed by a land sur I certify that the information on this Certificate represents statement may be punishable by fine or imprisonment ur	my best efforts to inte	rpret the data availa	/ law to o able. I un	certify elevation information information of the second seco	tior
Were latitude and longitude in Section A provided by a lie		XYes No	X	Check here if attachme	nts.
Certifier's Name ERIC N. WILSON	License Number 29524	1.29		WHY CARO	,
Title REGISTERED PROFESSIONAL LAND SURVEYOR	V		111	Blace 2	
Company Name ROBERT A. WARNER & ASSOCIATES, INC. Address			111111	Nota29524 K	
726 8TH AVENUE NORTH			1	1100	1111
City MYRTLE BEACH	State South Carolina	ZIP Code 29577		MIC N. WILSON	
Signature	Date 10/4/17	Telephone (843) 626-6662	•		
Copy all pages of this Elevation Certificate and all attachme		fficial, (2) insurance	agent/co	mpany, and (3) building	ow
Comments (including type of equipment and location, per HVAC IS THE LOWEST EQUIPMENT SERVICING THE					

ELEVATION CERTIF	ICATE				1660-0008 Date: November 30, 201
MPORTANT: In these spa	ces, copy the corresponding	g information from Sect	tion A.	FOR INSU	JRANCE COMPANY US
	cluding Apt., Unit, Suite, and/o			o. Policy Nu	mber:
City MYRTLE BEACH	Sta So	ate ZIP C outh Carolina 2957		Company	NAIC Number
	CTION E - BUILDING ELEV	VATION INFORMATION	N (SURVEY HOUT BFE)	NOT REQUIRE	D)
For Zones AO and A (witho complete Sections A, B,and enter meters.	ut BFE), complete Items E1–E d C. For Items E1–E4, use nat	E5. If the Certificate is inte	ended to sup	port a LOMA or lasurement used.	LOMR-F request, In Puerto Rico only,
 E1. Provide elevation infor the highest adjacent gi a) Top of bottom floor 	mation for the following and cl rade (HAG) and the lowest ad (including basement,	heck the appropriate boxe jacent grade (LAG).	es to show wl		
crawlspace, or end b) Top of bottom floor	losure) is (including basement,		feet	_	ove or below the HAC
crawlspace, or end			feet		ove or \Box below the LAG
 For Building Diagrams the next higher floor (e the diagrams) of the b 	elevation C2.b in		feet		ove or \Box below the HAC
E3. Attached garage (top of			feet	meters abo	ove or below the HAC
E4. Top of platform of mac servicing the building			feet	meters ab	ove or 🗌 below the HAC
E5. Zone AU only: If no fic	ood depth number is available,	, is the top of the bottom i	noor elevated	in dooordanie i	A CALL THE CONTRACT OF THE OWNER
floodplain management SEC The property owner or own community-issued BFE) or	ood depth number is available, nt ordinance? Yes CTION F – PROPERTY OWNI ner's authorized representative Zone AO must sign here. The	No Unknown. The ER (OR OWNER'S REPF who completes Sections e statements in Sections	RESENTATIV	must certify this	Information in Section G.
floodplain management SEC The property owner or own community-issued BFE) or		No Unknown. The ER (OR OWNER'S REPF who completes Sections e statements in Sections	RESENTATIV	must certify this	Information in Section G. FION out a FEMA-issued or best of my knowledge.
floodplain managemen SEC The property owner or owr community-issued BFE) or Property Owner or Owner's	nt ordinance? Yes H CTION F – PROPERTY OWNI her's authorized representative Zone AO must sign here. The	No Unknown. The ER (OR OWNER'S REPF who completes Sections e statements in Sections	RESENTATIV	must certify this	Information in Section G.
floodplain management SEC The property owner or own community-issued BFE) or Property Owner or Owner's Address	nt ordinance? Yes H CTION F – PROPERTY OWNI her's authorized representative Zone AO must sign here. The	No Unknown. The ER (OR OWNER'S REPF who completes Sections e statements in Sections Name	RESENTATIV	must certify this /E) CERTIFICAT for Zone A (with re correct to the	Information in Section G. FION out a FEMA-issued or best of my knowledge.
floodplain managemen SEC The property owner or owr community-issued BFE) or Property Owner or Owner's	nt ordinance? Yes H CTION F – PROPERTY OWNI her's authorized representative Zone AO must sign here. The	No Unknown. The ER (OR OWNER'S REPF e who completes Sections e statements in Sections / Name City	RESENTATIV	must certify this /E) CERTIFICAT for Zone A (with re correct to the State	Information in Section G. FION out a FEMA-issued or best of my knowledge.
floodplain managemen SEC The property owner or owr community-issued BFE) or Property Owner or Owner's Address Signature	nt ordinance? Yes Yes CTION F – PROPERTY OWNI her's authorized representative Zone AO must sign here. The	No Unknown. The ER (OR OWNER'S REPF e who completes Sections e statements in Sections / Name City	RESENTATIV	must certify this /E) CERTIFICAT for Zone A (with re correct to the State	Information in Section G. FION out a FEMA-issued or best of my knowledge.
floodplain managemen SEC The property owner or owr community-issued BFE) or Property Owner or Owner's Address Signature	nt ordinance? Yes Yes CTION F – PROPERTY OWNI her's authorized representative Zone AO must sign here. The	No Unknown. The ER (OR OWNER'S REPF e who completes Sections e statements in Sections / Name City	RESENTATIV	must certify this /E) CERTIFICAT for Zone A (with re correct to the State	Information in Section G. FION out a FEMA-issued or best of my knowledge.
floodplain managemen SEC The property owner or owr community-issued BFE) or Property Owner or Owner's Address Signature	nt ordinance? Yes Yes CTION F – PROPERTY OWNI her's authorized representative Zone AO must sign here. The	No Unknown. The ER (OR OWNER'S REPF e who completes Sections e statements in Sections / Name City	RESENTATIV	must certify this /E) CERTIFICAT for Zone A (with re correct to the State	Information in Section G. FION out a FEMA-issued or best of my knowledge.
floodplain managemen SEC The property owner or owr community-issued BFE) or Property Owner or Owner's Address Signature	nt ordinance? Yes Yes CTION F – PROPERTY OWNI her's authorized representative Zone AO must sign here. The	No Unknown. The ER (OR OWNER'S REPF e who completes Sections e statements in Sections / Name City	RESENTATIV	must certify this /E) CERTIFICAT for Zone A (with re correct to the State	Information in Section G. FION out a FEMA-issued or best of my knowledge.
floodplain managemen SEC The property owner or owr community-issued BFE) or Property Owner or Owner's Address Signature	nt ordinance? Yes Yes CTION F – PROPERTY OWNI her's authorized representative Zone AO must sign here. The	No Unknown. The ER (OR OWNER'S REPF e who completes Sections e statements in Sections / Name City	RESENTATIV	must certify this /E) CERTIFICAT for Zone A (with re correct to the State	Information in Section G. FION out a FEMA-issued or best of my knowledge.
floodplain managemen SEC The property owner or owr community-issued BFE) or Property Owner or Owner's Address Signature	nt ordinance? Yes Yes CTION F – PROPERTY OWNI her's authorized representative Zone AO must sign here. The	No Unknown. The ER (OR OWNER'S REPF e who completes Sections e statements in Sections / Name City	RESENTATIV	must certify this /E) CERTIFICAT for Zone A (with re correct to the State	Information in Section G. FION out a FEMA-issued or best of my knowledge.
floodplain managemen SEC The property owner or owr community-issued BFE) or Property Owner or Owner's Address Signature	nt ordinance? Yes Yes CTION F – PROPERTY OWNI her's authorized representative Zone AO must sign here. The	No Unknown. The ER (OR OWNER'S REPF e who completes Sections e statements in Sections / Name City	RESENTATIV	must certify this /E) CERTIFICAT for Zone A (with re correct to the State	Information in Section G. FION out a FEMA-issued or best of my knowledge.
floodplain managemen SEC The property owner or owr community-issued BFE) or Property Owner or Owner's Address Signature	nt ordinance? Yes Yes CTION F – PROPERTY OWNI her's authorized representative Zone AO must sign here. The	No Unknown. The ER (OR OWNER'S REPF e who completes Sections e statements in Sections / Name City	RESENTATIV	must certify this /E) CERTIFICAT for Zone A (with re correct to the State	Information in Section G. FION out a FEMA-issued or best of my knowledge.
floodplain managemen SEC The property owner or owr community-issued BFE) or Property Owner or Owner's Address Signature	nt ordinance? Yes Yes CTION F – PROPERTY OWNI her's authorized representative Zone AO must sign here. The	No Unknown. The ER (OR OWNER'S REPF e who completes Sections e statements in Sections / Name City	RESENTATIV	must certify this /E) CERTIFICAT for Zone A (with re correct to the State	Information in Section G. FION out a FEMA-issued or best of my knowledge.
floodplain managemen SEC The property owner or owr community-issued BFE) or Property Owner or Owner's Address Signature	nt ordinance? Yes Yes CTION F – PROPERTY OWNI her's authorized representative Zone AO must sign here. The	No Unknown. The ER (OR OWNER'S REPF e who completes Sections e statements in Sections / Name City	RESENTATIV	must certify this /E) CERTIFICAT for Zone A (with re correct to the State	Information in Section G. FION out a FEMA-issued or best of my knowledge.
floodplain managemen SEC The property owner or owr community-issued BFE) or Property Owner or Owner's Address Signature	nt ordinance? Yes Yes CTION F – PROPERTY OWNI her's authorized representative Zone AO must sign here. The	No Unknown. The ER (OR OWNER'S REPF e who completes Sections e statements in Sections / Name City	RESENTATIV	must certify this /E) CERTIFICAT for Zone A (with re correct to the State	Information in Section G. FION out a FEMA-issued or best of my knowledge.
floodplain management SEC The property owner or own community-issued BFE) or Property Owner or Owner's Address Signature	nt ordinance? Yes H CTION F – PROPERTY OWNI her's authorized representative Zone AO must sign here. The	No Unknown. The ER (OR OWNER'S REPF e who completes Sections e statements in Sections / Name City	RESENTATIV	must certify this /E) CERTIFICAT for Zone A (with re correct to the State	Information in Section G. FION out a FEMA-issued or best of my knowledge.

		OMB No. 1660-0008
ELEVATION CERTIFICATE		Expiration Date: November 30, 201
	orresponding information from Section A. t, Suite, and/or Bldg. No.) or P.O. Route and Box	FOR INSURANCE COMPANY US x No. Policy Number:
1048 MISTLETOE COURT	, suite, and blog. No. / OFF .C. Notice and bos	roley Humber.
City	State ZIP Code	Company NAIC Number
MYRTLE BEACH	South Carolina 29579	
	TION G – COMMUNITY INFORMATION (OPTI	
	or ordinance to administer the community's flood tion Certificate. Complete the applicable item(s) , enter meters.	
G1. The information in Section C was engineer, or architect who is auth data in the Comments area below	taken from other documentation that has been a orized by law to certify elevation information. (In v.)	signed and sealed by a licensed surveyor, dicate the source and date of the elevation
G2. A community official completed S or Zone AO.	Section E for a building located in Zone A (withou	a FEMA-issued or community-issued BFE)
G3. The following information (Items	G4–G10) is provided for community floodplain m	nanagement purp <mark>o</mark> ses.
G4. Permit Number	G5. Date Permit Issued	G6. Date Certificate of Compliance/Occupancy Issued
38. Elevation of as-built lowest floor (inclu of the building:39. BFE or (in Zone AO) depth of flooding		feet meters Datum feet meters Datum Datum
G10. Community's design flood elevation:		feet meters Datum
Local Official's Name	Title	
Community Name	Telephone	
Signature	Date	
2		land
Comments (including type of equipment and	d location, per C2(e), if applicable)	
		5.82
		- A.
		Check here if attachment

67193

10/10/17

ELEVATION CERTIFICATE

BUILDING PHOTOGRAPHS See Instructions for Item A6.


OMB No. 1660-0008 Expiration Date: November 30, 2018

IMPORTANT: In these spaces, copy the corresponding information from Section A. Building Street Address (including Apt., Unit, Suite, and/or Bldg. No.) or P.O. Route and Box No. 1048 MISTLETOE COURT			FOR INSURANCE COMPANY USE Policy Number:	
City	State	ZIP Code	Company NAIC Number	
MYRTLE BEACH	South Carolina	29579		

If using the Elevation Certificate to obtain NFIP flood insurance, affix at least 2 building photographs below according to the instructions for Item A6. Identify all photographs with date taken; "Front View" and "Rear View"; and, if required, "Right Side View" and "Left Side View." When applicable, photographs must show the foundation with representative examples of the flood openings or vents, as indicated in Section A8. If submitting more photographs than will fit on this page, use the Continuation Page.



Photo One Caption FRONT



FEMA Form 086-0-33 (7/15)

Replaces all previous editions.

67193 58 10/10/17

ELEVATION CERTIFICATE

BUILDING PHOTOGRAPHS Continuation Page

OMB No. 1660-0008 Expiration Date: November 30, 2018

MPORTANT: In these spaces, cop	FOR INSURANCE COMPANY USE Policy Number:		
Building Street Address (including A 1048 MISTLETOE COURT			
City	State	ZIP Code	Company NAIC Number
MYRTLE BEACH	South Carolina	29579	

If submitting more photographs than will fit on the preceding page, affix the additional photographs below. Identify all photographs with: date taken; "Front View" and "Rear View"; and, if required, "Right Side View" and "Left Side View." When applicable, photographs must show the foundation with representative examples of the flood openings or vents, as indicated in Section A8.





Photo One Caption LEFT SIDE



FEMA Form 086-0-33 (7/15)

Replaces all previous editions.