U.S. DEPARTMENT OF HOMELAND SECURITY Federal Emergency Management Agency National Flood Insurance Program



OMB No. 1660-0008 Expiration Date: November 30, 2022

ELEVATION CERTIFICATE

Important: Follow the instructions on pages 1-9.

Copy all pages of this Elevation Certificate and all attachments for (1) community official, (2) insurance agent/company, and (3) building owner.

	SECT	TION A - PROPERT	Y INFOR	MATION		FOR INSUF	RANCE COMPANY USE
A1. Building Owner's Mabel Hansen	Name					Policy Num	ber:
A2. Building Street A Box No. 1573 Sharkstooth Tra		cluding Apt., Unit, Sui	te, and/o	r Bldg. No.) o	r P.O. Route and	Company N	IAIC Number:
City Surfside Beach	/			State South C	arolina	ZIP Code 29575	
A3. Property Descrip					gal Description, etc	c.)	
A4. Building Use (e.g	g., Residen	tial, Non-Residential,	Addition	, Accessory,	etc.) Residentia	al	
A5. Latitude/Longitude	de: Lat. 33	3-37-26.6"	Long. 7	8-57-48.7"	Horizonta	Datum: NAD	1927 × NAD 1983
A6. Attach at least 2	photograp	hs of the building if th	e Certific	cate is being u	used to obtain floor	d insurance.	
A7. Building Diagram	Number	5					
A8. For a building wi							
		space or enclosure(s			N/A sq ft		
		ood openings in the c				above adjacent gra	ade N/A
c) Total net area	of flood of	penings in A8.b		N/A sq ir			
d) Engineered fl	ood openin	gs? Yes 🗵	No				
A9. For a building wit	h an attach	ned garage:					
.a) Square footag	ge of attach	ed garage		N/A sq fi			
b) Number of pe	rmanent flo	ood openings in the a	ttached g	garage within	1.0 foot above adj	acent grade N/A	
c) Total net area	of flood or	penings in A9.b		N/A so	in		
		gs? Yes 🗵	No -				
				NOE DATE	SAAD (EIDSS) INC	OPMATION	
B1. NFIP Community		CTION B - FLOOD	INSURA	B2. County		ORMATION	B3. State
Horry Col		450104		Horry	/		South Carolina
Number	B5. Suffix	B6. FIRM Index Date	Eff Re	RM Panel fective/ evised Date	B8. Flood Zone(s)		Elevation(s) e Base Flood Depth)
45051C-0752	H /	09-17-2003	08-23-	1999	AE	14.0'	
The second secon		Base Flood Elevation Community Dete				in Item B9:	
					□ NAVD 1988	Other/Source:	
		used for BFE in Item					
		a Coastal Barrier Res			s) area or Otherwis	se Protected Area (OPA)? ☐ Yes ⊠ No
Designation Da	ate:		CBRS	OPA	7		
			MA	Amil		JoBa	¥ 29919

ELEVATION CERTIFICATE

OMB No. 1660-0008
Expiration Date: November 30, 2022

IMPORTANT: In these spaces, copy the corresponding information from Section A.					FOR INSURANCE COMPANY US		
1573 Sharkstooth Trail					Policy Number:		
City State ZIP Code			Comp	any NAIC	Number		
rfside Beach	South Carolina	29575					
SECTION C - I	BUILDING ELEVATION INFOR	MATION (SURVEY F	REQUIR	ED)			
 Building elevations are based on: *A new Elevation Certificate will be re 	Construction Drawings*		ruction*	⊠ Finis	hed Construction		
 Elevations – Zones A1–A30, AE, AH. Complete Items C2.a–h below accom Benchmark Utilized: SC VRS Network 	ding to the building diagram speci	th BFE), AR, AR/A, AF fied in Item A7. In Puer tum: NAVD 88	R/AE, AF	R/A1–A30, only, enter	AR/AH, AR/AO. meters.		
Indicate elevation datum used for the		below.					
NGVD 1929 □ NAVD 19							
Datum used for building elevations m		the BFE.	Ch	nak tha m	easurement used		
a) Top of bottom floor (including bas	ament crawlenace of enclosure	floor)	16.6	feet	meters		
	emont, oramopade, or enclosure		N/A	x feet	☐ meters		
b) Top of the next higher floor	wateral mambar 0/ Zanas anko		N/A	⊠ feet	meters		
c) Bottom of the lowest horizontal str d) Attached garage (top of slab)	ructural member (v Zones only)		N/A	x feet	meters		
	equipment conjoins the huilding						
e) Lowest elevation of machinery or equipment servicing the building (Describe type of equipment and location in Comments)			15.2	★ feet	meters		
Lowest adjacent (finished) grade next to building (LAG)			14.6	× feet	meters		
g) Highest adjacent (finished) grade next to building (HAG)				× feet	meters		
 Lowest adjacent grade at lowest e structural support 	elevation of deck or stairs, including	ng	N/A		meters		
SECTION D -	SURVEYOR, ENGINEER, OR	ARCHITECT CERTIF	FICATIO	ON			
This certification is to be signed and sealed certify that the information on this Certificatement may be punishable by fine or in	cate represents my best efforts to mprisonment under 18 U.S. Code,	interpret the data avail Section 1001.	y law to lable. I u	certify elevenderstand	vation information that any false		
Nere latitude and longitude in Section A p	provided by a licensed land survey	ror? ⊠Yes □No		Check her	e if attachments		
Certifier's Name William Bryan Huntley III	License Number 8809			200 8 8 8 8 8 8 8 8 8 8 8 8 8 8 8 8 8 8	HOARO TH		
Fitte Land Surveyor				10	I PORT		
Company Name Huntley & Associates, Inc.	<u> </u>			16	HIN CA		
Address 7760 Fallan Timber Dr.				Unana B	lere		
City Myrtle Beach	State South Carolina	ZIP Code 29588		" Allen	TURILLE STATE		
Signature WS Hundard	Date 07-03-2020	Telephone (843) 238-8745	Ext.	68井2	24419		
Copy all pages of this Elevation Certificate a	and all attachments for (1) commun	ity official, (2) insurance	e agent/c	company, ar	nd (3) building ow		
Comments (including type of equipment a Machinery servicing building in C2(e) is ai		e)					

103111 7/7/20 BU32

FLEVATION CERTIFICATE

OMB No. 1660-0008
Expiration Date: November 30, 2022

Building Street Address (including Apt., Unit, Suite	ponding information fi	rom Section A.		FOR INSURAN	ICE COMPANY USE
1573 Sharkstooth Trail		THE R. P. LEWIS CO., LANSING MICHIGAN PRINCIPLE STREET, THE P. LEWIS CO., LANSING MICHIGAN PRINCIPLE STREET, THE PRINCIPLE STREET, T	and the second second second	Policy Number:	
City	State	ZIP Code		Company NAIC	Number
Surfside Beach	South Carolina	29575			
SECTION E - BUILDING	G ELEVATION INFOR	RMATION (SUR A (WITHOUT E	VEY NOT F	EQUIRED)	
For Zones AO and A (without BFE), complete Iten complete Sections A, B, and C. For Items E1–E4, enter meters.	ns E1–E5. If the Certific use natural grade, if ava	cate is intended to ailable. Check the	support a L measurem	OMA or LOMF ent used. In Pu	R-F request, lerto Rico only,
E1. Provide elevation information for the following the highest adjacent grade (HAG) and the low	g and check the appropried and check the appropried and accent grade (LA	riate boxes to sho NG).	w whether	the elevation is	above or below
 Top of bottom floor (including basement, crawlspace, or enclosure) is 		feet	meters	☐ above or	below the HAG.
b) Top of bottom floor (including basement,				above or	_ below the rine.
crawlspace, or enclosure) is		feet	meters	above or	below the LAG.
E2. For Building Diagrams 6–9 with permanent flo the next higher floor (elevation C2.b in	ood openings provided i	in Section A Item	s 8 and/or 9	(see pages 1-	2 of Instructions),
the diagrams) of the building is		feet	meters	above or	below the HAG.
E3. Attached garage (top of slab) is		feet	meters	above or	below the HAG.
E4. Top of platform of machinery and/or equipme	nt .				
servicing the building is		feet	meters	above or	below the HAG.
E5. Zone AO only: If no flood depth number is av floodplain management ordinance? Yes	ailable, is the top of the	bottom floor elev vn. The local off	rated in acco	ordance with the ortify this inform	e community's action in Section G.
SECTION F - PROPERTY	OWNED TOD OWNED	'e DEDDESENT	ATIVE) CEE	TIEICATION	
The property owner or owner's authorized represe community-issued BFE) or Zone AO must sign he	re. The statements in S	Sections A, B, ar Sections A, B, and	nd E for Zon I E are corre	e A (without a left to the best of	FEMA-issued or of my knowledge.
The property owner or owner's authorized represe community-issued BFE) or Zone AO must sign he Property Owner or Owner's Authorized Represent	re. The statements in S	Sections A, B, are Sections A, B, and	nd E for Zon I E are corre	e A (without a loct to the best of	FEMA-issued or of my knowledge.
community-issued BFE) or Zone AO must sign he Property Owner or Owner's Authorized Represent	re. The statements in Stative's Name	Sections A, B, and sections A, B, and sections A, B, and sity	nd E for Zon I E are corre	ct to the best o	FEMA-issued or of my knowledge.
community-issued BFE) or Zone AO must sign he	re. The statements in Stative's Name	Sections A, B, and	I E are corre	ct to the best o	of my knowledge.
community-issued BFE) or Zone AO must sign he Property Owner or Owner's Authorized Represent Address	re. The statements in Stative's Name	ity	I E are corre	e	of my knowledge.
community-issued BFE) or Zone AO must sign he Property Owner or Owner's Authorized Represent Address Signature	re. The statements in Stative's Name	ity	I E are corre	e	of my knowledge.
community-issued BFE) or Zone AO must sign he Property Owner or Owner's Authorized Represent Address Signature	re. The statements in Stative's Name	ity	I E are corre	e	of my knowledge.
community-issued BFE) or Zone AO must sign he Property Owner or Owner's Authorized Represent Address Signature	re. The statements in Stative's Name	ity	I E are corre	e	of my knowledge.
community-issued BFE) or Zone AO must sign he Property Owner or Owner's Authorized Represent Address Signature	re. The statements in Stative's Name	ity	I E are corre	e	f my knowledge.
community-issued BFE) or Zone AO must sign he Property Owner or Owner's Authorized Represent Address Signature	re. The statements in Stative's Name	ity	I E are corre	e	f my knowledge.
community-issued BFE) or Zone AO must sign he Property Owner or Owner's Authorized Represent Address Signature	re. The statements in Stative's Name	ity	I E are corre	e	of my knowledge.
community-issued BFE) or Zone AO must sign he Property Owner or Owner's Authorized Represent Address Signature	re. The statements in Stative's Name	ity	I E are corre	e	of my knowledge.
community-issued BFE) or Zone AO must sign he Property Owner or Owner's Authorized Represent Address Signature	re. The statements in Stative's Name	ity	I E are corre	e	of my knowledge.
community-issued BFE) or Zone AO must sign he Property Owner or Owner's Authorized Represent Address Signature	re. The statements in Stative's Name	ity	I E are corre	e	of my knowledge.
community-issued BFE) or Zone AO must sign he Property Owner or Owner's Authorized Represent Address Signature	re. The statements in Stative's Name	ity	I E are corre	e	of my knowledge.
community-issued BFE) or Zone AO must sign he Property Owner or Owner's Authorized Represent Address Signature	re. The statements in Stative's Name	ity	I E are corre	e	of my knowledge.
community-issued BFE) or Zone AO must sign he Property Owner or Owner's Authorized Represent Address Signature	re. The statements in Stative's Name	ity	I E are corre	e	of my knowledge.
community-issued BFE) or Zone AO must sign he Property Owner or Owner's Authorized Represent Address Signature	re. The statements in Stative's Name	ity	I E are corre	e	of my knowledge.

103111

ELEVATION CERTIFICATE

OMB No. 1660-0008 Expiration Date: November 30, 2022

IMPORTANT: In these spaces, copy the	corresponding information f	rom Section A.	FOR INSURANCE COMPANY USE	
Building Street Address (including Apt., U 1573 Sharkstooth Trail			Policy Number:	
City	State	ZIP Code	Company NAIC Number	
Surfside Beach	29575			
SI	ECTION G - COMMUNITY INF	ORMATION (OPTION	AL)	
The local official who is authorized by law Sections A, B, C (or E), and G of this Elev used in Items G8–G10. In Puerto Rico on	ration Certificate. Complete the	community's floodplair applicable item(s) and	n management ordinance can complete sign below. Check the measurement	
G1. The information in Section C was engineer, or architect who is au data in the Comments area below	thorized by law to certify elevat	tion that has been signion information. (Indica	ed and sealed by a licensed surveyor, te the source and date of the elevation	
G2. A community official completed or Zone AO.	Section E for a building located	d in Zone A (without a l	FEMA-issued or community-issued BFE)	
G3. The following information (Items	s G4-G10) is provided for comm	nunity floodplain mana	gement purposes.	
G4. Permit Number	G5. Date Permit Issued		66. Date Certificate of Compliance/Occupancy Issued	
G7. This permit has been issued for:	☐ New Construction ☐ S	ubstantial Improvemen	t .	
G8. Elevation of as-built lowest floor (incof the building:	luding basement)		feet meters Datum	
G9. BFE or (in Zone AO) depth of flooding	ng at the building site:		feet meters Datum	
G10. Community's design flood elevation			feet meters Datum	
Local Official's Name		Title		
Community Name		Telephone		
Signature		Date		
Comments (including type of equipment a	nd location, per C2(e), if applic	able)		
			Check here if attachments.	

BUILDING PHOTOGRAPHS

OMB No. 1660-0008 Expiration Date: November 30, 2022

103/11 7/7/20 BU 32

ELEVATION CERTIFICATE

See Instructions for Item A6.

IMPORTANT: In these spaces, copy	the corresponding information for	rom Section A.	FOR INSURANCE COMPANY USE
Building Street Address (including Apr 1573 Sharkstooth Trail	t., Unit, Suite, and/or Bldg. No.) or F	P.O. Route and Box No.	Policy Number:
City	State	ZIP Code	Company NAIC Number
Surfside Beach	South Carolina	29575	

If using the Elevation Certificate to obtain NFIP flood insurance, affix at least 2 building photographs below according to the instructions for Item A6. Identify all photographs with date taken; "Front View" and "Rear View"; and, if required, "Right Side View" and "Left Side View." When applicable, photographs must show the foundation with representative examples of the flood openings or vents, as indicated in Section A8. If submitting more photographs than will fit on this page, use the Continuation Page.




Photo One

Photo One Caption

Front

07-02-2020

#24419

Clear Photo One




Photo Two Caption

Side

07-02-2020

#24419

Clear Photo Two

BUILDING PHOTOGRAPHS

Continuation Page


OMB No. 1660-0008 Expiration Date: November 30, 2022

IMPORTANT: In these spaces, copy t	FOR INSURANCE COMPANY USE		
Building Street Address (including Apt., 1573 Sharkstooth Trail	Unit, Suite, and/or Bldg. No.)	or P.O. Route and Box No.	Policy Number:
Cibi	State	7IP Code	Company NAIC Number

29575

If submitting more photographs than will fit on the preceding page, affix the additional photographs below. Identify all photographs with: date taken; "Front View" and "Rear View"; and, if required, "Right Side View" and "Left Side View." When applicable, photographs must show the foundation with representative examples of the flood openings or vents, as indicated in Section A8.

South Carolina



07-02-2020 #24419 Clear Photo Three Photo Three Caption

Photo Four

Photo Four

Photo Four Caption

Clear Photo Four

ELEVATION CERTIFICATE

Surfside Beach