66859 3/2/10 CKS

U.S. DEPARTMENT OF HOMELAND SECURITY Federal Emergency Management Agency National Flood Insurance Program

OMB No. 1660-0008

Expiration Date: November 30, 2018

ELEVATION CERTIFICATE

Important: Follow the instructions on pages 1-9.



Copy all pages of this Elevation Certificate and all attachments for (1) community official, (2) insurance agent/company, and (3) building owner. FOR INSURANCE COMPANY USE SECTION A - PROPERTY INFORMATION Policy Number: A1. Building Owner's Name Linsey Debruhl A2. Building Street Address (including Apt., Unit, Suite, and/or Bldg. No.) or P.O. Route and Company NAIC Number: 6001 South Kings Hwy, Site #B-24 ZIP Code State City South Carolina 29575 Myrtle Beach A3. Property Description (Lot and Block Numbers, Tax Parcel Number, Legal Description, etc.) Site #B-24 Ocean Lakes Campground A4. Building Use (e.g., Residential, Non-Residential, Addition, Accessory, etc.) Residential A5. Latitude/Longitude: Lat. 33° 37' 07.5" N Long. 78° 57' 35.7" W Horizontal Datum: ☐ NAD 1927 💢 NAD 1983 A6. Attach at least 2 photographs of the building if the Certificate is being used to obtain flood insurance. A7. Building Diagram Number 6 A8. For a building with a crawlspace or enclosure(s): a) Square footage of crawlspace or enclosure(s) b) Number of permanent flood openings in the crawlspace or enclosure(s) within 1.0 foot above adjacent grade c) Total net area of flood openings in A8.b 220 sq in d) Engineered flood openings? Yes X No A9. For a building with an attached garage: NIA /sqft a) Square footage of attached garage b) Number of permanent flood openings in the attached garage within 1.0 foot above adjacent grade c) Total net area of flood openings in A9.b N/A d) Engineered flood openings? Yes No SECTION B - FLOOD INSURANCE RATE MAP (FIRM) INFORMATION B3. State B1. NFIP Community Name & Community Number B2. County Name South Carolina Horry Horry County 450104 B8. Flood Zone(s) B9. Base Flood Elevation(s) B7. FIRM Panel B5. Suffix B6. FIRM Index B4. Map/Panel (Zone AO, use Base Effective/ Number Date Flood Depth) Revised Date 08/23/1999 45051C0752 B19. Indicate the source of the Base Flood Elevation (BFE) data or base flood depth entered in Item B9: FIS Profile X FIRM Community Determined Other/Source: № 11. Indicate elevation datum used for BFE in Item B9: X NGVD 1929 NAVD 1988 Other/Source:

Designation Date:

CBRS OPA

B12. Is the building located in a Coastal Barrier Resources System (CBRS) area or Otherwise Protected Area (OPA)? Yes X No

ELEVATION CERTIFICATE

OMB No. 1660-0008 Expiration Date: November 30, 2018

			FOR INSURANCE COMPANY USE		
Building Street Address (including Apt., Unit, Suite, and/or Bldg. No.) or P.O. Route and Box No. 6001 South Kings Hwy, Site #B-24			Policy Number:		
City State ZIP Code Myrtle Beach South Carolina 29575			Company NAIC Number		
SECTION C – BUILDING ELE	EVATION INFORMA	TION (SURVEY RE	EQUIRED)		
C1. Building elevations are based on: Construction	n Drawings*	lding Under Constru		Finished Construction	on
*A new Elevation Certificate will be required when co				TO ADIAN ADIAO	
 Elevations – Zones A1–A30, AE, AH, A (with BFE), V Complete Items C2.a–h below according to the build 	ing diagram specified	in Item A7. In Puert	AE, AR/A1-P o Rico only, e	A30, AR/AH, AR/AU. enter meters.	KC.
Benchmark Utilized: SCCC 5200B	Vertical Datum:			-	
Indicate elevation datum used for the elevations in ite	ource:			<u> </u>	_
Datum used for building elevations must be the same	e as that used for the E	BFE.	Check th	ne measurement use	he
a) Top of bottom floor (including basement, crawlspa	ace, or enclosure floor	10. 2	× 1		
b) Top of the next higher floor		20 6	×	feet meters	
c) Bottom of the lowest horizontal structural member	r (V Zones only)	N/A.	× i	feet meters	
d) Attached garage (top of slab)		N/A	×	feet meters	
Lowest elevation of machinery or equipment serv (Describe type of equipment and location in Comi	icing the building ments)	18, 5	X f	feet meters	
1) Lowest adjacent (finished) grade next to building	(LAG)	9.7	× f	feet meters	
g) Highest adjacent (finished) grade next to building	(HAG)	8,5	× 1	feet meters	
h) Lowest adjacent grade at lowest elevation of decl structural support		N/A _.	× f	feet meters	
SECTION D - SURVEYOR,	ENGINEER OR ARC	CHITECT CERTIFI	CATION		-
This certification is to be signed and sealed by a land sun I certify that the information on this Certificate represents statement may be punishable by fine or imprisonment und Were latitude and longitude in Section A provided by a lice	my best efforts to inter der 18 U.S. Code, Sec	rpret the data availa tion 1001.	ble. I underst	r elevation information that any false k here if attachments	
Certifier's Name	License Number			AMMININE.	
Ira Hardwick	25085	Manufallian Manufallian	7070	H CAROL Y	
Title Professional Engineer	STATE OF	30/11 301/1/2	11 500	OLESSIONA . IS A	
Company Name		NELSON L.	Wisk.	N. Places	
Nelson L. Hardwick & Associates, Inc.		HARDWICK & ASSOCIATES	2007	Beal	
Address	国	No. 1033 /		No. 29985	
PO Box 15909	EACO.	Via Via	E Thinks		
City Surfside Beach	State South Carolina	ZIP Code THO	77/11	MARDY MAR	
Signature	Date 02/17/2018	Telephone (843) 238-1142			
Copy all pages of this Elevation Certificate and all attachmen	nts for (1) community of	fficial, (2) insurance a	agent/compan	ny, and (3) building ov	wner.
Comments (including type of equipment and location, per 1) A8 & C2a refer to the unfinished storage enclosure. 2) C2e refers to the A/C unit.			107		

ELEVATION CERTIFICATE

OMB No. 1660-0008 Expiration Date: November 30, 2018

		corresponding inform			FOR INSUR	ANCE COMPANY USE
Building Street A		nit, Suite, and/or Bldg. N			Policy Numb	er:
City Myrtle Beach		State South Caro	ZIP Code 29575		Company NA	AIC Number
	SECTION E - B	UILDING ELEVATION FOR ZONE AO AND	INFORMATION (SIZONE A (WITHOU	JRVEY NOT T BFE)	REQUIRED)	
For Zones AO an complete Section enter meters.	nd A (without BFE), comp ns A, B,and C. For Items	olete Items E1–E5. If the E1–E4, use natural grad	Certificate is intende e, if available. Check	d to support the measure	a LOMA or LOI ement used. In	MR-F request, Puerto Rico only,
the highest a	adjacent grade (HAG) ar	following and check the d the lowest adjacent granest	appropriate boxes to ade (LAG).	show whether	er the elevation	is above or below
crawlspa	ottom floor (including bas ace, or enclosure) is		🗆 f	eet mete	ers above	or Delow the HAG.
	ottom floor (including bas ice, or enclosure) is	ement,	f	eet mete	ers above	or below the LAG.
the next high	Diagrams 6–9 with pern ner floor (elevation C2.b s) of the building is	nanent flood openings pri in		ems 8 and/o		1–2 of Instructions), or ☐ below the HAG.
	rage (top of slab) is	·	_, 🗆 f	eet mete	ers above	or below the HAG.
E4. Top of platfo servicing the	orm of machinery and/or building is	equipment	fe	eet mete	ers above	or below the HAG.
E5. Zone AO on floodplain m	ly: If no flood depth num anagement ordinance?	ber is available, is the to	o of the bottom floor of Unknown. The local	elevated in a official must	ccordance with certify this info	the community's rmation in Section G.
	SECTION F - PRO	OPERTY OWNER (OR C	WNER'S REPRESE	NTATIVE) C	ERTIFICATIO	N
The property owr community-issue	per or owner's authorized	representative who cont sign here. The stateme	poletes Sections A B	and F for Z	one A (without	a FEMA-issued or
Property Owner of	or Owner's Authorized R	epresentative's Name	_			
Address	Part of the second		City	S	tate	ZIP Code
Signature			Date	T	elephone	, Y*
Comments						
	1907					
				*		
N-19k						
100						
					Chec	k here if attachments.

ELEVATION CERTIFICATE

OMB No. 1660-0008 Expiration Date: November 30, 2018

IMPORTANT: In these spaces, copy the corr	FOR INSURANCE COMPANY USE	
Building Street Address (including Apt., Unit, S 6001 South Kings Hwy, Site #B-24	ox No. Policy Number:	
City Myrtle Beach	State ZIP Code South Carolina 29575	Company NAIC Number
SECTION	ON G - COMMUNITY INFORMATION (OP	TIONAL)
engineer, or architect who is authorized data in the Comments area below.) G2	n Certificate. Complete the applicable item(s nter meters. ken from other documentation that has been zed by law to certify elevation information. (I	and sign below. Check the measurement
or Zone AO.	–G10) is provided for community floodplain r	management purposes.
G4. Permit Number	G5. Date Permit Issued	G6. Date Certificate of Compliance/Occupancy Issued
G7. This permit has been issued for: G8. Elevation of as-built lowest floor (includin	New Construction Substantial Improve	ement
of the building:	g basement)	feet meters Datum
G9. BFE or (in Zone AO) depth of flooding at	the building site:	feet meters Datum
G10. Community's design flood elevation:		feet meters Datum
Local Official's Name	Title	
Community Name	Telephone	
Signature	Date	
Comments (including type of equipment and lo	ecation, per C2(e), if applicable)	☐ Check here if attachments.

BUILDING PHOTOGRAPHS

ELEVATION CERTIFICATE

See Instructions for Item A6.

OMB No. 1660-0008

Expiration Date: November 30, 2018

IMPORTANT: In these spaces, copy the corresponding information from Section A.			FOR INSURANCE COMPANY USE Policy Number:	
Building Street Address (including Apt., Unit, Suite, and/or Bldg. No.) or P.O. Route and Box No. 6001 South Kings Hwy, Site #B-24				
City	/	State	ZIP Code	Company NAIC Number

If using the Elevation Certificate to obtain NFIP flood insurance, affix at least 2 building photographs below according to the instructions for Item A6. Identify all photographs with date taken; "Front View" and "Rear View"; and, if required, "Right Side View" and "Left Side View." When applicable, photographs must show the foundation with representative examples of the flood openings or vents, as indicated in Section A8. If submitting more photographs than will fit on this page, use the Continuation Page.




Photo One Caption Front View

2/17/18



Photo Two

Photo Two Caption Rear View

2/17/18

BUILDING PHOTOGRAPHS


ELEVATION CERTIFICATE

Continuation Page

OMB No. 1660-0008 Expiration Date: November 30, 2018


IMPORTANT: In these spaces, copy the corresponding information from Section A.			FOR INSURANCE COMPANY USE		
Building Street Address (including Apt., Unit, Suite, and/or Bldg. No.) or P.O. Route and Box No. 6001 South Kings Hwy, Site #B-24				Policy Number:	
City Myrtle Beach		State South Carolina	ZIP Code 29575	Company NAIC Number	

If submitting more photographs than will fit on the preceding page, affix the additional photographs below. Identify all photographs with: date taken; "Front View" and "Rear View"; and, if required, "Right Side View" and "Left Side View." When applicable, photographs must show the foundation with representative examples of the flood openings or vents, as indicated in Section A8.



2/17/18

Photo One Caption Front/Right Side View



2/17/18