Horry County Government

Code Enforcement Department www.horrycounty.org



Horry County Government & Justice Center 1301 Second Avenue / Suite 1D09 Conway, South Carolina 29526 Phone 843.915.5090 || Fax 843.915.6090

MEMO OF REVIEW FOR CORRECTNESS AND COMPLETION

In accordance with this community's participation in the National Flood Insurance Program's Community Rating System, all FEMA Elevation Certificates must be correct and complete. The attached Certificate has some incorrect items which are noted here.

SECTION A - PROPERTY INFORMATION	For Insurance Company Use:
A1. Building Owner's Name	Policy Number
A2. Building Street Address (including Apt., Unit, Suite, and/or Bldg. No.) or P.O. Route and Box No.	Company NAIC Number
City State ZIP Code	
A3. Property Description (Lot and Block Numbers, Tax Parcel Number, Legal Description, etc.)	
A4. Building Use (e.g., Residential, Non-Residential, Addition, Accessory, etc.) A5. Latitude/Longitude: Lat Long Horizontal Datur A6. Attach at least 2 photographs of the building if the Certificate is being used to obtain flood insurance. A7. Building Diagram Number A8. For-a-building with a crawl-space or-enclosure(s), provideA9. For a building with an attachment	
a) Square footage of crawl space or enclosure(s) sq ft a) Square footage of att	ached garage sq ft od openings in the attached garage bove adjacent grade d openings in A9.b sq in
SECTION B - FLOOD INSURANCE RATE MAP (FIRM) INFORMATION	
B1. NFIP Community Name & Community Number B2. County Name	B3. State
Horry County -450104	
B4. Map/Panel Number B5. Suffix B6. FIRM Index Date Effective/Revised Date Zone(s) B5. Suffix B6. FIRM Index Effective/Revised Date Zone(s)	B9. Base Flood Elevation(s) (Zon AO, use base flood depth)
D. Indicate the source of the Base Flood Elevation (BFE) data or base flood depth entered in Item B9. ☐ FIS Profile ☐ FIRM ☐ Community Determined ☐ Other (Describe) ☐ 1. Indicate elevation datum used for BFE in Item B9: ☐ NGVD 1929 ☐ NAVD 1988 ☐ Other/Source: 2. Is the building located in a Coastal Barrier Resources System (CBRS) area or Otherwise Protected Area (OPA)? ☐ Designation Date ☐ CBRS ☐ OPA	
SECTION C - BUILDING ELEVATION INFORMATION (SURVEY REQU	IRED)
Building elevations are based on: Construction Drawings* Building Under Construction* *A new Elevation Certificate will be required when construction of the building is complete. Elevations – Zones A1-A30, AE, AH, A (with BFE), VE, V1-V30, V (with BFE), AR, AR/A, AR/AE, AR/A1-A30, AR/A Items C2.a-h below according to the building diagram specified in Item A7. Benchmark Utilized Vertical Datum	☐ Finished . H, AR/AO. Complete
Indicate elevation datum used for the elevations in items a) through h) below. NGVD 1929 NAVD 1988 C	Other/Source:
Corrected Section Berrors.	
A	

OMB No. 1660-0008 Expiration Date: November 30, 2022

ELEVATION CERTIFICATE

Important: Follow the instructions on pages 1-9.

Copy all pages of this Elevation Certificate and all attachments for (1) community official, (2) insurance agent/company, and (3) building owner,

A1. Building Owner's Name COLONIAL FUEL AND LUBRICANT SERVICE A2. Building Street Address (including Apt., Unit, Suite, and/or Bidg. No.) or P.O. Route and Box No. 10 Park St. Ext. City City State South Carolina 29566 3. Property Description (Lct and Block Numbers, Tax Parcel Number, Legal Description, etc.) PIN# 350-04-01-0018 Williard Subdivision Lot 12 A4. Building Use (e.g., Residential, Non-Residential, Addition, Accessory, etc.) NON-RESIDENTIAL A5. Letitude/Longitude: Lat. 33°51'16" Long. 78'29'28" Horizontal Datum: □ NAD 1927 ☑ NAD A6. Attach at least 2 photographs of the building if the Certificate is being used to obtain flood insurance. A7. Building Diagrem Number 1A. A8. For a building with a crawlspace or enclosure(s): a) Square footage of crawlspace or enclosure(s): b) Number of permanent flood openings in the crawlspace or enclosure(s) within 1.0 foot above adjacent grade N/A c) Total net area of flood openings in A8.b N/A sq ft b) Number of permanent flood openings in the attached garage within 1.0 foot above adjacent grade N/A c) Total net area of flood openings in the attached garage within 1.0 foot above adjacent grade N/A c) Total net area of flood openings in the attached garage within 1.0 foot above adjacent grade N/A c) Total net area of flood openings in the attached garage within 1.0 foot above adjacent grade N/A c) Total net area of flood openings in the attached garage within 1.0 foot above adjacent grade N/A c) Total net area of flood openings in the attached garage within 1.0 foot above adjacent grade N/A c) Total net area of flood openings in the attached garage within 1.0 foot above adjacent grade N/A c) Total net area of flood openings in N/A d) Engineered flood openings in A8.b N/A sq ft b) Number of permanent flood openings in the attached garage within 1.0 foot above adjacent grade N/A c) Total net area of flood openings in N/A d) Engineered flood openings in A8.b N/A sq ft b) N/A sq ft b) N/A sq ft c) Total net area of flood openings in N/A d) Engineered flood openings in A	PANY USE	FOR INSURANCE COM		ORMATION	A - PROPERTY	SECTIO	
Box No. 10 Park St. Ext. City State South Carolina 29565 A3. Property Description (Lot and Block Numbers, Tax Parcel Number, Legal Description, etc.) PIN# 350-04-01-0018 Willard Subdivision Lot 12 A4. Building Use (e.g., Residential, Non-Residential, Addition; Accessory, etc.) NON-RESIDENTIAL A5. Latitude/Longitude: Lat. 33°51'16" Long. 78°29'28" Horizontal Datum: NAD 1927 NAD A6. Attach at least 2 photographs of the building if the Certificate is being used to obtain flood insurance. A7. Building Diagram Number 14 A8. For a building with a crawispace or enclosure(s): a) Square footage of crawispace or enclosure(s): b) Number of permanent flood openings in the crawispace or enclosure(s) within 1.0 foot above adjacent grade N/A c) Total net area of flood openings in A8.b N/A sq in d) Engineered flood openings? Yes No A9. For a building with an attached garage: a) Square footage of attached garage: b) Number of permanent flood openings in the attached garage within 1.0 foot above adjacent grade N/A c) Total net area of flood openings in the attached garage within 1.0 foot above adjacent grade N/A c) Total net area of flood openings in the attached garage within 1.0 foot above adjacent grade N/A c) Total net area of flood openings in the attached garage within 1.0 foot above adjacent grade N/A c) Total net area of flood openings in the attached garage within 1.0 foot above adjacent grade N/A c) Total net area of flood openings in N9.b N/A sq in d) Engineered flood openings? Yes No SECTION B – FLOOD INSURANCE RATE MAP (FIRM) INFORMATION B1, NFIP Community Name & Community Number HORRY CO. UNINCORPORATED/ 450104 B4. Map/Panel Namber B5. Suffix Date R6-cluve/ Revised Date Revised		Policy Number:			SERVICE		
Little River South Carolina 29568 A3. Property Description (Lot and Block Numbers, Tax Parcel Number, Legal Description, etc.) PIN# 350-04-01-0018 Willard Subdivision Lot 12 A4. Building Use (e.g., Residential, Non-Residential, Addition, Accessory, etc.) NON-RESIDENTIAL A5. Latitude/Longitude: Lat, 33°51'16" Long, 78°29'28" Horizontal Datum: □ NAD 1927 ☒ NAD A6. Attach at least 2 photographs of the building if the Certificate is being used to obtain flood insurance. A7. Building Diagram Number 1A A8. For a building with a crawlspace or enclosure(s): a) Square footage of crawlspace or enclosure(s): b) Number of permanent flood openings in the crawlspace or enclosure(s) within 1.0 foot above adjacent grade N/A c) Total net area of flood openings in A8.b N/A sq in d) Engineered flood openings? □ Yes ☒ No A9. For a building with an attached garage: a) Square footage of attached garage: b) Number of permanent flood openings in the attached garage within 1.0 foot above adjacent grade N/A c) Total net area of flood openings in the attached garage within 1.0 foot above adjacent grade N/A c) Total net area of flood openings in A8.b N/A sq in d) Engineered flood openings? □ Yes ☒ No SECTION B − FLOOD INSURANCE RATE MAP (FIRM) INFORMATION B1, NFIP Community Name & Community Number HORRY CO, UNINCORPORATED/ 450104 B4, Map/Panel B5, Suffix B6, FIRM Index Date Revised Date N/A B4, Map/Panel N/A B5, State South Caroling Revised Date South Caroling Revise	<i>r</i> .	Company NAIC Number	P.O. Route and	nd/or Bldg, No.) or	g Apt., Unit, Suite	dress (inclu	Box No.
PIN# 350-04-01-0018 Willard Subdivision Lot 12 A4. Building Use (e.g., Residential, Non-Residential, Addition; Accessory, etc.) NON-RESIDENTIAL. A5. Latitude/Longitude: Lat. 33°51'16" Long. 78°2928" Horizontal Datum: NAD 1927 NAD A6. Attach at least 2 photographs of the building if the Certificate is being used to obtain flood insurance. A7. Building Diagram Number 1A A8. For a building with a crawlspace or enclosure(s): a) Square footage of crawlspace or enclosure(s) b) Number of permanent flood openings in the crawlspace or enclosure(s) within 1.0 foot above adjacent grade N/A c) Total net area of flood openings? Yes No A9. For a building with an attached garage: a) Square footage of attached garage: b) Number of permanent flood openings in the attached garage within 1.0 foot above adjacent grade N/A c) Total net area of flood openings in the attached garage within 1.0 foot above adjacent grade N/A c) Total net area of flood openings in the attached garage within 1.0 foot above adjacent grade N/A c) Total net area of flood openings in A9.b N/A sq in d) Engineered flood openings? Yes No SECTION B - FLOOD INSURANCE RATE MAP (FIRM) INFORMATION B1. NFIP Community Name & Community Number HORRY CO. UNINCORPORATED/ 450104 B4. Map/Panel Number B5. Suffix B6. FIRM Index Date Effective/Revised Date Survey Revised Date Carolics (Zone AO, use Base Flood Elevation(s) Carolics (Zone AO, use Base Flood Elevation (BFE) data or base flood depth entered in Item B9:			rolina				
A5. Latitude/Longitude: Lat, 33*51*16*		.)	al Description, etc	arcel Number, Leg			
A6. Attach at least 2 photographs of the building if the Certificate is being used to obtain flood insurance. A7. Building Diagram Number		IDENTIAL	itc.) NON-RESI	ition; Accessory, e	Non-Residential, A	, Residentia	A4. Building Use (e.
A8. For a building Diagram Number 1A A8. For a building with a crawlspace or enclosure(s): a) Square footage of crawlspace or enclosure(s) N/A sq ft b) Number of permanent flood openings in the crawlspace or enclosure(s) within 1.0 foot above adjacent grade N/A c) Total net area of flood openings in A8.b N/A sq in d) Engineered flood openings? Yes No A9. For a building with an attached garage: a) Square footage of attached garage: b) Number of permanent flood openings in the attached garage within 1.0 foot above adjacent grade N/A c) Total net area of flood openings in A9.b N/A sq in d) Engineered flood openings in A9.b N/A sq in d) Engineered flood openings? Yes No SECTION B - FLOOD INSURANCE RATE MAP (FIRM) INFORMATION B1. NFIP Community Name & Community Number HORRY CO. UNINCORPORATED/ 450104 B4. Map/Panel Number B5. Suffix Date Note South Carolin Revised Date Revised Date Revised Date N/A B10. Indicate the source of the Base Flood Elevation (BFE) data or base flood depth entered in Item 89:	AD 1983	Datum: NAD 1927 N	Horizontal	ng 78°29'28"	16"	e: Lat. 33°5	A5, Latitude/Longitu
A8. For a building with a crawlspace or enclosure(s): a) Square footage of crawlspace or enclosure(s): b) Number of permanent flood openings in the crawlspace or enclosure(s) within 1.0 foot above adjacent grade. N/A c) Total net area of flood openings: d) Engineered flood openings?		I insurance.	sed to obtain flood	rtificate is being u	the building if the	 hotographs	A6. Attach at least 2
a) Square footage of crawispace or enclosure(s) N/A sq ft b) Number of permanent flood openings in the crawispace or enclosure(s) within 1.0 foot above adjacent grade N/A c) Total net area of flood openings in A8.b N/A sq in d) Engineered flood openings? Yes No A9. For a building with an attached garage a) Square footage of attached garage N/A sq ft b) Number of permanent flood openings in the attached garage within 1.0 foot above adjacent grade N/A c) Total net area of flood openings in A9.b N/A sq in d) Engineered flood openings? Yes No SECTION B - FLOOD INSURANCE RATE MAP (FIRM) INFORMATION B1, NFIP Community Name & Community Number HORRY CO, UNINCORPORATED/ 450104 B4. Map/Panel Number B5. Suffix B6. FIRM Index Date Carefulary Revised Date Number K 09-30-1988 B7. FIRM Panel Effective/ Revised Date X SHADED N/A B10. Indicate the source of the Base Flood Elevation (BFE) data or base flood depth entered in Item B9:							
b) Number of permanent flood openings in the crawlspace or enclosure(s) within 1.0 foot above adjacent grade N/A c) Total net area of flood openings in A8.b					or enclosure(s):	n a crawispa	A8. For a building w
b) Number of permanent flood openings in the crawlspace or enclosure(s) within 1.0 foot above adjacent grade N/A c) Total net area of flood openings in A8.b			N/A sq ft		e or enclosure(s)	e of crawisp	a) Square foota
c) Total net area of flood openings in A8.b N/A sq in d) Engineered flood openings? No A9. For a building with an attached garage: a) Square footage of attached garage: N/A sq ft b) Number of permanent flood openings in the attached garage within 1.0 foot above adjacent grade N/A c) Total net area of flood openings in A9.b N/A sq in d) Engineered flood openings? No SECTION B – FLOOD INSURANCE RATE MAP (FIRM) INFORMATION B1, NFIP Community Name & Community Number HORRY South Carolin HORRY South Carolin B4, Map/Panel Number B5, Suffix Date PIRM Index Date Pirective/Revised Date A50051/0606 K 09-30-1988 12-16-2021 X SHADED N/A B10. Indicate the source of the Base Flood Elevation (BFE) data or base flood depth entered in Item B9:		above adjacent grade N/A	(s) within 1.0 foot				
d) Engineered flood openings? No A9. For a building with an attached garage: a) Square footage of attached garage: N/A sq ft b) Number of permanent flood openings in the attached garage within 1.0 foot above adjacent grade N/A c) Total net area of flood openings in A9.b N/A sq in d) Engineered flood openings? Yes No SECTION B - FLOOD INSURANCE RATE MAP (FIRM) INFORMATION B1. NFIP Community Name & Community Number HORRY CO. UNINCORPORATED/ 450104 B2. County Name HORRY South Carolin Revised Date Number B5. Suffix B6. FIRM Index Date Effective/ Revised Date X SHADED N/A B10. Indicate the source of the Base Flood Elevation (BFE) data or base flood depth entered in Item 89:		· · · · · · · · · · · · · · · · · · ·					
A9. For a building with an attached garage: a) Square footage of attached garage N/A sq ft b) Number of permanent flood openings in the attached garage within 1.0 foot above adjacent grade N/A c) Total net area of flood openings in A9 b N/A sq in d) Engineered flood openings? Yes No SECTION B – FLOOD INSURANCE RATE MAP (FIRM) INFORMATION B1, NFIP Community Name & Community Number HORRY B2. County Name B3. State HORRY South Carolin B4. Map/Panel Number B5. Suffix B6. FIRM Index Date Effective/Revised Date Sufficient Revised Revised Date Sufficien							
a) Square footage of attached garage							
b) Number of permanent flood openings in the attached garage within 1.0 foot above adjacent grade N/A c) Total net area of flood openings in A9.b N/A sq in d) Engineered flood openings? Yes No SECTION B – FLOOD INSURANCE RATE MAP (FIRM) INFORMATION B1. NFIP Community Name & Community Number HORRY B2. County Name HORRY HORRY CO. UNINCORPORATED/ 450104 B4. Map/Panel Number Number Number HORRY B5. Suffix B6. FIRM Index Date Effective/Revised Date Superior (Zone AO, use Base Flood Elevation(S) (Zone AO, use Base Flood Elevation (BFE) data or base flood depth entered in Item B9:				N/A sq ft			process of the second second
c) Total net area of flood openings in A9.b N/A sq in d) Engineered flood openings? Yes No SECTION B - FLOOD INSURANCE RATE MAP (FIRM) INFORMATION B1. NFIP Community Name & Community Number HORRY CO. UNINCORPORATED/ 450104 B2. County Name HORRY B3. State South Carolin Revised Date B4. Map/Panel Number B5. Suffix B6. FIRM Index Date B7. FIRM Panel Effective/ Revised Date 450051/0606 K 09-30-1986 B7. FIRM Panel Revised Date 450051/0606 K 09-30-1986 B8. Flood Zone(s) Cone AO, use Base Flood Invited Panel Revised Date B7. FIRM Panel Revised Date B8. Flood Zone(s) Cone AO, use Base Flood Invited Panel Revised Date B8. Flood Zone(s) Cone AO, use Base Flood Invited Panel Revised Date B8. Flood Zone(s) Cone AO, use Base Flood Invited Panel Revised Date B8. Flood Zone(s) Cone AO, use Base Flood Invited Panel Revised Date B8. Flood Zone(s) Cone AO, use Base Flood Invited Panel Revised Date B8. Flood Zone(s) Cone AO, use Base Flood Invited Panel Revised Date B8. Flood Zone(s) Cone AO, use Base Flood Invited Panel Revised Date B8. Flood Zone(s) Cone AO, use Base Flood Invited Panel Revised Date B8. Flood Zone(s) Cone AO, use Base Flood Invited Panel Revised Date B8. Flood Zone(s) Cone AO, use Base Flood Invited Panel Revised Date B8. Flood Zone(s) Cone AO, use Base Flood Invited Panel Revised Date B8. Flood Zone(s) Cone AO, use Base Flood Invited Panel Revised Date B8. Flood Zone(s) Cone AO, use Base Flood Invited Panel Revised Date B8. Flood Zone(s) Cone AO, use Base Flood Invited Panel Revised Date B8. Flood Zone(s) Cone AO, use Base Flood Invited Panel Revised Date B8. Flood Zone(s) Cone AO, use Base Flood Invited Panel Revised Date B8. Flood Zone(s) Cone AO, use Base Flood Elevation (BFE) Data or base flood depth entered in Item B9:		arent grade. N/A					
SECTION B - FLOOD INSURANCE RATE MAP (FIRM) INFORMATION B1. NFIP Community Name & Community Number HORRY CO. UNINCORPORATED/ 450104 B4. Map/Panel Number B5. Suffix B6. FIRM Index Date Cffective/ Revised Date C9-30-1986 B7. FIRM Panel Effective/ Revised Date C9-30-1986 B8. Flood Cane(s) (Zone AO, use Base Flood Elevation (S) X SHADED N/A B10. Indicate the source of the Base Flood Elevation (BFE) data or base flood depth entered in Item B9:					£ 1741		
SECTION B - FLOOD INSURANCE RATE MAP (FIRM) INFORMATION B1, NFIP Community Name & Community Number HORRY CO. UNINCORPORATED/ 450104 B2, County Name B2, County Name B3, State South Carolin B4, Map/Panel Number B5, Suffix B6, FIRM Index Date Effective/ Revised Date 12-16-2021 B3, State South Carolin B3, South Carolin B6, FIRM Index Prevised Date B6, Flood Panel Effective/ Revised Date B7, FIRM Panel Effective/ Revised Date B3, State South Carolin B7, FIRM Panel Effective/ Revised Date B3, State South Carolin B7, FIRM Panel Effective/ Revised Date B3, State South Carolin B7, FIRM Panel Effective/ Revised Date B3, Base Flood Elevation(s) Revised Date B3, Flood B4, State South Carolin B7, FIRM Panel Effective/ Revised Date B3, Base Flood Elevation B3, Flood B4, State South Carolin B7, FIRM Panel Effective/ Revised Date B4, State South Carolin B6, FIRM Panel Effective/ Revised Date B4, State South Carolin B8, Flood B4, State South Carolin B4, State South			in:	N/A sq			
B1, NFIP Community Name & Community Number HORRY CO. UNINCORPORATED/ 450104 B4. Map/Panel Number B5. Suffix B6. FIRM Index Date Date Ffective/ Revised Date T2-16-2021 B7. FIRM Panel Effective/ Revised Date X SHADED B9. Base Flood Elevation(s) (Zone AO, use Base Flood Elevation (BFE) data or base flood depth entered in Item B9:					□ res □ v	ou openings	n) cigmeeteur
HORRY CO. UNINCORPORATED/ 450104 B4. Map/Panel Number B5. Suffix B6. FIRM Index Date Effective/ Revised Date 12-16-2021 B7. FIRM Panel Effective/ Revised Date 12-16-2021 B8. Flood Zone(s) (Zone AO, use Base Flood Elevation (SFE) data or base flood depth entered in Item B9:		ORMATION	MAP (FIRM) INF	URANCE RATE	ON B - FLOOD I	SEC	
Number Date Effective/ Revised Date 450051/0606 K 09-30-1988 12-16-2021 X SHADED N/A B10. Indicate the source of the Base Flood Elevation (BFE) data or base flood depth entered in Item B9:			Name			al december and a control	
450051/0606 K 09-30-1988 12-16-2021 X SHADED N/A B10. Indicate the source of the Base Flood Elevation (BFE) data or base flood depth entered in Item 89:	xd Depth)	B9, Base Flood Elevation(s) (Zone AO, use Base Floo		Effective/		5. Suffix I	
		N/A `	X SHADED		30-1988		450051/0606
B11. Indicate elevation datum used for BFE in Item B9. NGVD 1929 X NAVD 1988 Other/Source			rice:	ed Other/Sou	Community Deter	⊠ FIRM [☐ FIS Profile
B12. Is the building located in a Coastal Barrier Resources System (CBRS) area or Otherwise Protected Area (OPA)? Yes	Yes ⊠ No	se Protected Area (OPA)?) area or Otherwis	es System (CBRS	astal Barrier Resc	ocated in a (B12 Is the building
Designation Date: CBRS OPA		****					
FEMA Form 086-0-33 (12/19) Replaces all previous editions. Form 1	rm Page 1 of	Par	editions	lance all previous	'n	* D/4D)	FEMA Com- 000 0 70

ELEVATION CERTIFICATE

OMB No. 1650-0008 Expiration Date: November 30, 2022

ZIP Code 29566 RMATION (SURVEY N A (WITHOUT BFE) rate is intended to support allable. Check the measurate boxes to show whe (G). feet	ort a LOMA or LOM surement used. In P ether the elevation is eters above o eters above o d/or 9 (see pages 1- eters above o	C Number R-F request, uerto Rico only, s above or below or below the HAC
29566 RMATION (SURVEY N A (WITHOUT BFE) rate is intended to supprailable. Check the measurate boxes to show who (G).	ort a LOMA or LOM surement used. In Platter the elevation is eters above o eters above o d/or 9 (see pages 1 eters above o	R-F request, uerto Rico only, s above or below or below the HAC below the LAG 2 of Instructions), or below the HAC
ate is intended to supprailable. Check the measurate boxes to show who is a feet measurate measurate feet feet measurate feet measur	ort a LOMA or LOM surement used. In P ether the elevation is eters above o eters above o d/or 9 (see pages 1- eters above o	uerto Rico only, s above or below below the HAC below the LAG of Instructions), below the HAG
ailable. Check the meastriate boxes to show whe (G). feet	eters above o	uerto Rico only, s above or below below the HAC below the LAG of Instructions), below the HAG
AG). feet m feet m feet m Section A Items 8 and feet m	eters above o	r below the HAC r below the LAG -2 of Instructions). r below the HAC
in Section A Items 8 and	eters above o	r ☐ below the LAG -2 of Instructions), r ☐ below the HAG
in Section A Items 8 and	d/or 9 (see pages 1 eters above o	-2 of Instructions). r ☐ below the HAC
feet m	eters above o	r □ below the HAC
		_
∐ feet ∐ m	eters Labove o	r L_I below the HAC
feet m	eters 🗌 above o	r ☐ below the HAC
bottom floor elevated in vn. The local official m		
Sections A, B, and E for		
ity	State	ZIP Code
ate	Telephone	
		1.4
		5. 1 A
		State of the state
		in the second of
		in the second of
		A · · · · · · · · · · · · · · · · · · ·
		, here if attachments

BUILDING PHOTOGRAPHS

ELEVATION CERTIFICATE

See Instructions for Item A6.

OMB No. 1660-0008 Expiration Date: November 30, 2022

IMPORTANT: In these spaces, o	copy the corresponding information fr	rom Section A.	FOR INSURANCE COMPANY USE
Building Street Address (includin 10 Park St. Ext.	Policy Number:		
City	State	ZIP Code	Company NAIC Number
Little River	South Carolina	29566	

If using the Elevation Certificate to obtain NFIP flood insurance, affix at least 2 building photographs below according to the instructions for Item A6. Identify all photographs with date taken; "Front View" and "Rear View"; and, if required, "Right Side View" and "Left Side View." When applicable, photographs must show the foundation with representative examples of the flood openings or vents, as indicated in Section A8. If submitting more photographs than will fit on this page, use the Continuation Page.




Photo One Caption FRONT VIEW OF BUILDING TAKEN 08/06/20

Clear Photo One




Photo Two Caption RIGHT VIEW OF BUILDING PHOTO TAKEN 8/6/21

Clear Photo Two

FEMA Form 086-0-33 (12/19)

Replaces all previous editions.

Form Page 5 of 6

BUILDING PHOTOGRAPHS

ELEVATION CERTIFICATE

Continuation Page

OMB No. 1660-0008 Expiration Date: November 30, 2022

IMPORTANT: In these spaces,	copy the corresponding information f	rom Section A.	FOR INSURANCE COMPANY USE	
Building Street Address (including Apt., Unit, Suite, and/or Bldg. No.) or P.O. Route and Box No. 10 Park St. Ext.			Policy Number:	
City	State	ZIP Code	Company NAIC Number	
Little River	South Carolina	29566		

If submitting more photographs than will fit on the preceding page, affix the additional photographs below, Identify all photographs with: date taken; "Front View" and "Rear View"; and, if required, "Right Side View" and "Left Side View." When applicable, photographs must show the foundation with representative examples of the flood openings or vents, as indicated in Section A8,




Photo Three Caption REAR RIGHT SIDE VIEW OF THE LOWEST MECHANICAL AC UNIT PHOTO TAKEN 8/6/21

Photo Four

Photo Four

Photo Four Caption

Clear Photo Four

Clear Photo Three

FEMA Form 086-0-33 (12/19)

Replaces all previous editions.

Form Page 6 of 6

ELEVATION CERTIFICATE

OMB No. 1660-0008 Expiration Date: November 30, 2022

IMPORTANT: In these spaces, copy the corresponding information from Section	n A. FOI	R INSURANCE COMPANY USE
Building Street Address (including Apt., Unit, Suite, and/or Bidg, No.) or P.O. Route 10 Park St. Ext.	and Box No. Poli	cy Number:
City State ZIP Co Little River South Carolina 29566		pany NAIC Number
SECTION G - COMMUNITY INFORMATION	L	
The local official who is authorized by law or ordinance to administer the community Sections A, B, C (or E), and G of this Elevation Certificate. Complete the applicable used in Items G8–G10. In Puerto Rico only, enter meters.		
G1. The information in Section C was taken from other documentation that he engineer, or architect who is authorized by law to certify elevation information that he Comments area below.)		
G2. A community official completed Section E for a building located in Zone A or Zone AO.	(without a FEMA-issu	red or community-issued BFE)
G3. The following information (Items G4–G10) is provided for community floor	iplain management p	urposes.
G4. Permit Number G5. Date Permit Issued		Dertificate of liance/Occupancy Issued
Comm-06-20-113881 01/27/2021		
G7. This permit has been issued for	mprovement	
GB. Elevation of as-built lowest floor (including basement) of the building:	[] feet []	meters Datum
G9. BFE or (in Zone AO) depth of flooding at the building site:	[] feet []	meters Datum
G10. Community's design flood elevation:	[feet [meters Datum
Laven Harvelson, CFM Float Community Name Telephone	tazard Redu	thon Control Officer
	15-6799	
Signature Date		
1000	12-22	
Comments (including type of equipment and location, per C2(e), if applicable)		
Building was permitted under FE	map map	45051C0581H
Building was permitted under FE dated 08-23-1999 as AE 12. A	+ time	of permitting
1ft freeboard was applied. N	GVD 29	datum.
1 ft freeboard was applied. N CZa Elevation is 13' per NGVD 13-1.	29 and	equipment
13-1.		
		Check here if attachments.
		Form Page 4 of

ELEVATION CERTIFICATE

OMB No. 1660-0008 Expiration Date; November 30, 2022

MPORTANT: In these spaces, copy the co			FOR INSURANCE COMPANY US
Building Street Address (Including Apt., Unit, 10 Park St. Ext.	Suite, and/or Bldg. No.) or P.O. Rou	te and Box No.	Policy Number:
ity	State ZIP	Code	Company NAIC Number
ittle River	South Carolina 2956	66	
SECTION C - BI	JILDING ELEVATION INFORMAT	TON (SURVEY R	EQUIRED)
C1. Building elevations are based on: *A new Elevation Certificate will be req	•	ding Under Construing is complete.	uction*
C2. Elevations – Zones A1–A30, AE, AH, A Complete Items C2,a–h below according Benchmark Utilized; 26 146 PID#1777	ng to the building diagram specified i	FE), AR, AR/A, AR, n liem A7, In Puerl NAVD88 EL =38.0	lo Rico only, enter meters.
Indicate elevation datum used for the e			ethorisatings his transpossing propagation and the state of the state
☐ NGVD 1929 🔀 NAVD 1986	∃ ∏ Other/Source:		
Datum used for building elevations mus	st be the same as that used for the B	FE.	
			Check the measurement used.
a) Top of bottom floor (including baser	nent, crawispace, or enclosure floor)		12.0 🗵 feet 🗌 meters
 b) Top of the next higher floor 			N/A let meters
c) Bottom of the lowest horizontal struc	ctural member (V Zones only)		N/A feet meters
d) Altached garage (lop of slab)			N/A ☐ feet ☐ meters
Lowest elevation of machinery or ea (Describe type of equipment and loc	quipment servicing the building cation in Comments)	<u> </u>	12.1 🗵 feet 🔲 meters
f) Lowest adjacent (finished) grade ne	ext to building (LAG)	<u></u>	11.2 X feet meters
g) Highest adjacent (finished) grade n	ext to building (HAG)		11.5 🛛 feet 🗌 meters
Lowest adjacent grade at lowest ele structural support	evation of deck or stairs, including		11.2 🛭 feet 🔲 meters
SECTION D - S	SURVEYOR, ENGINEER, OR ARC	HITECT CERTIF	ICATION
This certification is to be signed and sealed I certify that the information on this Certifica statement may be punishable by fine or imp	te represents my best efforts to inter	pret the data availa	y law to certify elevation information. able, I understand that any false
Were latitude and longitude in Section A pro	ovided by a licensed land surveyor?	□Yes □ No	Check here if attachments.
Certifier's Name	License Number		AND CARL
KENNETH R CRAWFORD	21227	·····	
Title LAND SURVEYOR			Place
Company Name			- 지호 No-21227 및 O
G3 ENGINEERING & SURVEYING, LLC			」型 Sear sign
Address			M. Here As
PO BOX 2666			P CAPIT
City PAWLEYS ISLAND	State South Carolina	ZIP Code 29585	Minaria V
Signature L. Tu	Date 02-02-2022	Telephone (843) 237-1001	Ext.
Copy all pages of this Elevation Certificate an	d all attachments for (1) community of	ficial, (2) însurance	agent/company, and (3) building own
Comments (including type of equipment and THIS CERTIFICATE REFERS TO SLAB OF ITEM CZE REFERS TO AN AIR CONDITION	N GRADE		
UPDATED 2-2-2022 TO SHOW NEW FLOO	OD MAP INFORMATION BASED OF	F OF NAVD88 DA	MUT
EMA Form 086-0-33 (12/19)	Replaces all previous edition	nr	Form Page 2