
U.S. DEPARTMENT OF HOMELAND SECURITY

Federal Emergency Management Agency National Flood Insurance Program OMB No. 1660-0008 Expiration Date: November 30, 2018

ELEVATION CERTIFICATE

CATE WYS-19



Important: Follow the instructions on pages 1–9.

SECTION A - PROPERTY INFORMATION					0 11	FOR INSURANCE COMPANY US		
A1. Building Owner's Name ERIC WILLIAM MITCHELL						Policy Num	ber:	
 A2. Building Street Address (including Apt., Unit, Suite, and/or Bldg. No.) or P.O. Route and Box No. 658 FERNWOOD ROAD 					d	Company NAIC Number:		
City MURRELLS II	NLET /		No.	State South C	arolina		ZIP Code 29576	-
THE RESIDENCE OF THE PARTY OF T	The second secon	nd Block Numbers, 7 7; TMS# 197-17-05-0		- Linky Commission (1)		etc.)		
A4. Building Use	e.g., Resider	ntial, Non-Residentia	I, Addition	Accessory,	etc.) RESIDE	ENTIAL		
A5. Latitude/Long	itude: Lat. 3	3.576157	Long7	9.016797	Horizon	ital Datun	n: NAD 1	927 × NAD 1983
A6. Attach at leas	t 2 photograp	hs of the building if t	he Certific	ate is being	used to obtain flo	ood insura	ance.	-
A7. Building Diagr	am Number	8						
A8. For a building	with a crawls	space or enclosure(s):					
a) Square foo	tage of craw	space or enclosure(s)		2062.00 sq ft			
b) Number of	permanent fl	ood openings in the	crawlspace	e or enclosur	e(s) within 1.0 fo	oot above	adjacent gra	nde 24
c) Total net a	rea of flood o	penings in A8.b	-2	900.00 sq i	n			
d) Engineered			No -					
A9. For a building								
a) Square foo	tage of attacl	ned garage		N/A sq f	t		_	
b) Number of	permanent fl	ood openings in the a	attached g	arage within	1.0 foot above a	adjacent g	rade N/A	n
c) Total net ar	ea of flood o	penings in A9.b		N/A so	in p			
d) Engineered	flood openir	igs? Yes 🗵	No					
	SI	ECTION B - FLOOD	INSURA	NCE RATE	MAP (FIRM) IN	NFORMA	TION	-
B1. NFIP Commur HORRY COUNTY	A Paragraphy and the second	Community Number	7 -	B2. County HORRY	Name			B3. State South Carolina
4 Man/Danal	DE CUIEN	De FIRM Index	D7 E15	M Donal	Do Flood	DO E	Paga Flood F	lougion(s)
 Map/Panel Number 	B5. Suffix	B6. FIRM Index Date	Effe	RM Panel ective/	B8. Flood Zone(s)		Base Flood E Zone AO, us	e Base Flood Depth)
5051C0734	H_	09-17-2003	08-23-1	Revised Date 23-1999 AE 11				
The state of the s		Base Flood Elevatio	and a second of the second		Charles All Sections of the Control	ed in Iten	n B9:	
FIS Profil	e 🔀 FIRM	Community Dete	ermined [_ Other/Sol	urce:			
311. Indicate elev	ation datum i	used for BFE in Item	B9: ⊠ N	GVD 1929	☐ NAVD 1988	Ot	her/Source:	
B12. Is the buildin	g located in a	a Coastal Barrier Res	sources Sy	stem (CBRS	S) area or Otherv	wise Prote	ected Area (0	DPA)? ☐ Yes ⊠ N
Designation	Date:		CBRS	OPA				
Designation			_					

ELEVATION CERTIFICATE

OMB No. 1660-0008 Expiration Date: November 30, 2018

IMPORTANT: In these spaces, copy the correspon	FOR INSURANCE COMPANY USE		
Building Street Address (including Apt., Unit, Suite, a 658 FERNWOOD ROAD	nd/or Bldg. No.) or P.O. Ro	ute and Box No.	Policy Number:
City	State / ZIP	Code	Company NAIC Number
MURRELLS INLET	South Carolina 295	576	
SECTION C - BUILDING	G ELEVATION INFORMA	TION (SURVEY F	REQUIRED)
C1. Building elevations are based on: Const *A new Elevation Certificate will be required wh e2. Elevations – Zones A1–A30, AE, AH, A (with B		ing is complete.	
Complete Items C2.a-h below according to the	building diagram specified	in Item A7. In Puer	rto Rico only, enter meters.
Benchmark Utilized: SC VRS		CONVERTED WI	TH VERTCON
Indicate elevation datum used for the elevation		ow.	
NGVD 1929 ☐ NAVD 1988 ☐ O		ore.	
Datum used for building elevations must be the	same as that used for the t	SFE.	Check the measurement used.
a) Top of bottom floor (including basement, cra	awlspace, or enclosure floor)	17.20 X feet meters
b) Top of the next higher floor			20.90 X feet meters
c) Bottom of the lowest horizontal structural me	ember (V Zones only)	- No Calvert	N/A feet meters
d) Attached garage (top of slab)			N/A feet meters
 Lowest elevation of machinery or equipmen (Describe type of equipment and location in 	t servicing the building Comments)		18.00 🗵 feet 🗌 meters
f) Lowest adjacent (finished) grade next to bui	Iding (LAG)		17.00 X feet meters
g) Highest adjacent (finished) grade next to bu	ilding (HAG)	1.68	17.80 X feet meters
b) Lowest adjacent grade at lowest elevation o structural support	f deck or stairs, including	n = 500	17.50 🗵 feet 🗌 meters
SECTION D - SURVEY	OR, ENGINEER, OR ARC	CHITECT CERTIF	ICATION
This certification is to be signed and sealed by a lan I certify that the information on this Certificate repress tatement may be punishable by fine or imprisonme. Were latitude and longitude in Section A provided by	sents my best efforts to inter nt under 18 U.S. Code, Sec	rpret the data availation 1001.	y law to certify elevation information. able. I understand that any false Check here if attachments.
Certifier's Name ERIC N. WILSON	License Number 29524		WITH CAROUND
Title REGISTERED PROFESSIONAL LAND SURVEYOR	2		O ONALLANO SA T
Company Name ROBERT A. WARNER & ASSOCIATES, INC.	V		No. 29524 7
Address 726 8TH AVENUE NORTH		ALC: N	THE TOWN OF THE
City MYRTLE BEACH	State South Carolina	ZIP Code 29577	N.WILSHIN
Signature 6 - 1/1	Date 4/3/2019	Telephone (843) 626-6662	Ext.
Copy all pages of this Elevation Certificate and all attack	chments for (1) community of	ficial, (2) insurance	agent/company, and (3) building owner.
Comments (including type of equipment and location A8. TOTAL CRAWLSPACE FOR RESIDENCE AND C2a. CRAWLSPACE ELEVATION C2b. FINISHED FLOOR ELEVATION C2e. PAD MOUNTED HVAC UNITS C2h. ELEVATION AT BASE OF FRONT STEPS JOB No. 190051			

ELEVATION CERTIFICATE

OMB No. 1660-0008 4/4/

LLLVATION CERTIFICATE				Expiration Date	e: November 30, 2018
IMPORTANT: In these spaces, copy the corresp	onding information from	m Section A.		FOR INSURA	NCE COMPANY USE
Building Street Address (including Apt., Unit, Suite 658 FERNWOOD ROAD	e, and/or Bldg. No.) or P.C). Route and Bo	x No.	Policy Number	r:
City	State	ZIP Code		Company NAI	C Number
MURRELLS INLET	South Carolina	29576	-		
SECTION E – BUILDING FOR 2	G ELEVATION INFORM ZONE AO AND ZONE A			REQUIRED)	
For Zones AO and A (without BFE), complete Item complete Sections A, B,and C. For Items E1–E4, tenter meters.	ns E1–E5. If the Certificat use natural grade, if avail	e is intended to able. Check the	support a measuren	LOMA or LOM nent used. In P	R-F request, ruerto Rico only,
E1. Provide elevation information for the following the highest adjacent grade (HAG) and the low			w whether	the elevation i	s above or below
 Top of bottom floor (including basement, crawlspace, or enclosure) is 		feet	meters	s Пabove o	or below the HAG.
b) Top of bottom floor (including basement,		leet	meters	, Danove o	below the riAd.
crawlspace, or enclosure) is		feet	meters	above o	or below the LAG.
E2. For Building Diagrams 6–9 with permanent flo the next higher floor (elevation C2.b in	ood openings provided in	Section A Items	8 and/or	9 (see pages 1	–2 of Instructions),
the diagrams) of the building is		feet	meters	s above o	or below the HAG.
E3. Attached garage (top of slab) is		feet	meters	s above o	or below the HAG.
E4. Top of platform of machinery and/or equipme servicing the building is	nt	feet	meters	s above c	or below the HAG.
E5. Zone AO only: If no flood depth number is avail floodplain management ordinance? Yes					he community's mation in Section G.
SECTION F - PROPERTY	OWNED (OR OWNED'S	DEDDESENT	TIVE) CE	PTIEICATION	
The property owner or owner's authorized represe community-issued BFE) or Zone AO must sign he	entative who completes Se	ections A. B. an	d E for Zor	ne A (without a	FEMA-issued or
Property Owner or Owner's Authorized Represent					
Address	City	- 1 The second	Sta	ate	ZIP Code
				NT-OTA	
Signature	Date	9	Tel	ephone	
Comments					
				Check	here if attachments.
				-	

ELEVATION CERTIFICATE

OMB No. 1660-0008 Expiration Date: November 30, 2018

IMPORTANT: In these spaces, copy the corre	esponding information from S	ection A.	FOR INSURANCE COMPANY USE
Building Street Address (including Apt., Unit, St 658 FERNWOOD ROAD	uite, and/or Bldg. No.) or P.O. R	oute and Box No.	Policy Number:
City MURRELLS INLET		P Code 9576	Company NAIC Number
SECTION	ON G - COMMUNITY INFORMA	ATION (OPTIONAL)	
The local official who is authorized by law or or Sections A, B, C (or E), and G of this Elevation used in Items G8–G10. In Puerto Rico only, en	Certificate. Complete the applic	nunity's floodplain ma cable item(s) and sign	nagement ordinance can complete n below. Check the measurement
G1. The information in Section C was tak engineer, or architect who is authoriz data in the Comments area below.)	ed by law to certify elevation info	ormation. (Indicate th	ne source and date of the elevation
G2. A community official completed Section or Zone AO.			
G3. The following information (Items G4-	G10) is provided for community	floodplain managem	ent purposes.
G4. Permit Number	G5. Date Permit Issued		Date Certificate of Compliance/Occupancy Issued
G7. This permit has been issued for:	New Construction Substar	ntial Improvement	
G8. Elevation of as-built lowest floor (including of the building:	g basement)	feet	t meters Datum
G9. BFE or (in Zone AO) depth of flooding at	the building site:	feet	t meters Datum
G10. Community's design flood elevation:		fee	t meters Datum
Local Official's Name	Title		
Community Name	Teleph	one	
Signature	Date		
Comments (including type of equipment and lo	cation, per C2(e), if applicable)		
			11.50P
			. v
			☐ Check here if attachments.

BUILDING PHOTOGRAPHS

See Instructions for Item A6.

OMB No. 1660-0008 Expiration Date: November 30, 2018

ELEVATION CERTIFICATE

IMPORTANT: In these	e spaces, copy the cor	FOR INSURANCE COMPANY USE		
Building Street Address 658 FERNWOOD RO	Policy Number:			
City MURRELLS INLET	/	State South Carolina	ZIP Code 29576	Company NAIC Number

If using the Elevation Certificate to obtain NFIP flood insurance, affix at least 2 building photographs below according to the instructions for Item A6. Identify all photographs with date taken; "Front View" and "Rear View"; and, if required, "Right Side View" and "Left Side View." When applicable, photographs must show the foundation with representative examples of the flood openings or vents, as indicated in Section A8. If submitting more photographs than will fit on this page, use the Continuation Page.



Photo One

FRONT RIGHT Photo One Caption

Clear Photo One




Photo Two

FRONT LEFT Photo Two Caption

FEMA Form 086-0-33 (7/15)

Clear Photo Two

BUILDING PHOTOGRAPHS

ELEVATION CERTIFICATE

Continuation Page

OMB No. 1660-0008

Expiration Date: November 30, 2018

IMPORTANT: In these spa	FOR INSURANCE COMPANY USE			
Building Street Address (including Apt., Unit, Suite, and/or Bldg. No.) or P.O. Route and Box No. 658 FERNWOOD ROAD				Policy Number:
City MURRELLS INLET		State South Carolina	ZIP Code	Company NAIC Number

If submitting more photographs than will fit on the preceding page, affix the additional photographs below. Identify all photographs with: date taken; "Front View" and "Rear View"; and, if required, "Right Side View" and "Left Side View." When applicable, photographs must show the foundation with representative examples of the flood openings or vents, as indicated in Section A8.




Photo Three Caption LEFT SIDE

Clear Photo Three




Photo Four

Photo Four Caption REAR OF ADDITION

Clear Photo Four