128142

OMB No. 1660-0008 Expiration Date: November 30, 2022

U.S. DEPARTMENT OF HOMELAND SECURITY Federal Emergency Management Agency National Flood Insurance Program

## **ELEVATION CERTIFICATE**

Important: Follow the instructions on pages 1-9.

Copy all pages of th	is Elevation Ce	ertificate and all attaching	ments for (1) commun	ity official, (2) insu	rance agent/compar	iy, and (3) building owner
	SEC	TION A - PROPERTY	INFORMATION		FOR INSU	RANCE COMPANY USE
A1. Building Owner's Name D.R. HORTON, INC.					Policy Num	ber:
A2. Building Stre Box No. 2044 AINSLEY D	2	cluding Apt., Unit, Suit	te, and/or Bldg. No.)	or P.O. Route and	Company N	IAIC Number:
City			State		ZIP Code	
LITTLE RIVE			100000	Carolina	29566	
and the second	and the second second second	nd Block Numbers, Ta N # 307-10-04-0001	ax Parcel Number, Le	gal Description, e	tc.)	
A4. Building Use	(e.g., Resider	ntial, Non-Residential,	Addition, Accessory,	etc.) RESIDE	NTIAL	
A5. Latitude/Lon	gitude: Lat. 3	3-53-27.99	Long. 78-36-24.08	Horizonta	al Datum: 🗌 NAD	1927 🗶 NAD 1983
A6. Attach at lea	st 2 photograp	hs of the building if th	e Certificate is being	used to obtain floo	od insurance.	
A7. Building Diag	gram Number	1A				
A8. For a buildin	g with a crawls	space or enclosure(s):				
a) Square fo	otage of craw	space or enclosure(s)	1	N/A sq ft		
b) Number o	f permanent flo	ood openings in the cr	awlspace or enclosu	re(s) within 1.0 foo	t above adjacent gr	ade N/A
		penings in A8.b	N/A sqi			
122	ed flood openir					
A9. For a building	y with an attack	ned garage:				
a) Square fo	otage of attact	ned garage	429.00 sq	t		
b) Number o	f permanent fle	ood openings in the at	tached garage within	1.0 foot above ad	jacent grade N/A	
c) Total net a	area of flood o	penings in A9.b	N/A s	a in		
d) Engineere	ed flood openir	ngs? 🗌 Yes 🕱 I	No			
	SI	ECTION B - FLOOD	INSURANCE RATE	MAP (FIRM) INI	FORMATION	
B1. NFIP Commu	unity Name & 0	Community Number	B2. County	Name		B3. State
HORRY 450104			HORRY			South Carolina
B4. Map/Panel Number	B5. Suffix	B6. FIRM Index Date	B7. FIRM Panel Effective/ Revised Date	B8. Flood Zone(s)	B9. Base Flood E (Zone AO, us	Elevation(s) se Base Flood Depth)
45051C0438	н	09-17-2003	08-23-1999	AE	12	
FIS Pro B11. Indicate ele B12. Is the build	file X FIRM	Base Flood Elevation Community Deter Used for BFE in Item E a Coastal Barrier Rese	mined 🗌 Other/So 39: 🗶 NGVD 1929	urce:	Other/Source:	OPA)? [] Yes 🕱 No
Designatio	n Date:			NI	10/28/2	21
EMA Form 086-0-	33 (12/19)	F	Replaces all previous			Form Page 1 of

		Expire	ation Date: November 30, 202	
PORTANT: In these spaces, copy the corre	FOR	FOR INSURANCE COMPANY US		
uilding Street Address (including Apt., Unit, Su 044 AINSLEY DRIVE	uite, and/or Bldg. No.) or P.O. Route and E	3ox No. Polic	y Number:	
ity	State ZIP Code	Com	pany NAIC Number	
LITTLE RIVER South Carolina 29566				
SECTION C - BUIL	LDING ELEVATION INFORMATION (S	URVEY REQUIR	RED)	
가 Marine New York New York New York New York New York		der Construction*	X Finished Construction	
	ed when construction of the building is co			
<ol> <li>Elevations – Zones A1–A30, AE, AH, A ( Complete Items C2.a–h below according</li> </ol>	with BFE), VE, V1–V30, V (with BFE), AR to the building diagram specified in Item A	, AR/A, AR/AE, A A7. In Puerto Rico	R/A1–A30, AR/AH, AR/AO. only, enter meters.	
Benchmark Utilized: SITE CONTROL	Vertical Datum: NAVD	88		
Indicate elevation datum used for the elev	vations in items a) through h) below.			
🗶 NGVD 1929 🗌 NAVD 1988				
Datum used for building elevations must	be the same as that used for the BFE.	0	heck the measurement used.	
a) Top of bottom floor (including baseme	ant crawlenace, or anglesure floor)	25.1	<b>x</b> feet meters	
	and, crawispace, or enclosure noory	N/A	feet meters	
b) Top of the next higher floor		5765772		
c) Bottom of the lowest horizontal structu	ural member (V Zones only)	N/A		
d) Attached garage (top of slab)	<	24.8	x feet meters	
<ul> <li>e) Lowest elevation of machinery or equ (Describe type of equipment and loca)</li> </ul>	ipment servicing the building tion in Comments)	25.2	x feet meters	
f) Lowest adjacent (finished) grade next	to building (LAG)	24.1	x feet meters	
g) Highest adjacent (finished) grade nex	t to building (HAG)	24.9	x feet meters	
<ul> <li>h) Lowest adjacent grade at lowest eleva structural support</li> </ul>	ation of deck or stairs, including	N/A	ifeet imeters	
A STATUTE AND A ST	IRVEYOR, ENGINEER, OR ARCHITED	TCERTIFICATI	ON	
This certification is to be signed and sealed by I certify that the information on this Certificate statement may be punishable by fine or imprise	y a land surveyor, engineer, or architect and represents my best efforts to interpret the	uthorized by law t	o certify elevation information.	
Were latitude and longitude in Section A prov			Check here if attachments.	
Certifier's Name	License Number		annonininin.	
Certifier's Name MATTHEW D. SVEJKOVSKY	License Number 21233		WITH CAROLIN	
MATTHEW D. SVEJKOVSKY			UNUTH CARO	
MATTHEW D. SVEJKOVSKY		31	THE REPORT OF THE PARTY OF THE	
MATTHEW D. SVEJKOVSKY Title SURVEY DEPARTMENT MANAGER Company Name		3)	NO 21233	
MATTHEW D. SVEJKOVSKY Title SURVEY DEPARTMENT MANAGER Company Name THOMAS & HUTTON		3	NO 21233 10/28/2021	
MATTHEW D. SVEJKOVSKY Title SURVEY DEPARTMENT MANAGER Company Name THOMAS & HUTTON Address	21233		MA NO 21233	
MATTHEW D. SVEJKOVSKY Title SURVEY DEPARTMENT MANAGER Company Name THOMAS & HUTTON Address 611 BURROUGHS & CHAPIN BLVD. SUITE	21233 202	7	MAN 21233 10/28/2021 MAN SURVE O	
MATTHEW D. SVEJKOVSKY Title SURVEY DEPARTMENT MANAGER Company Name THOMAS & HUTTON Address 611 BURROUGHS & CHAPIN BLVD. SUITE City	21233 202 State ZIP C	PER AVAILA	NO 21233	
MATTHEW D. SVEJKOVSKY Title SURVEY DEPARTMENT MANAGER Company Name THOMAS & HUTTON Address 611 BURROUGHS & CHAPIN BLVD. SUITE City MYRTLE BEACH	21233 202 State ZIP C South Carolina 2957	7	NO 21233	
MATTHEW D. SVEJKOVSKY Title SURVEY DEPARTMENT MANAGER Company Name THOMAS & HUTTON Address 611 BURROUGHS & CHAPIN BLVD. SUITE City MYRTLE BEACH	21233 202 State ZIP C South Carolina 2957 Date Telep	7 hone Ex	NO 21233	
MATTHEW D. SVEJKOVSKY Title SURVEY DEPARTMENT MANAGER Company Name THOMAS & HUTTON Address 611 BURROUGHS & CHAPIN BLVD. SUITE City MYRTLE BEACH Signature	21233 202 State ZIP C South Carolina 2957 Date Telep 10-28-2021 (843)	7 hone Ex ) 839-8463	NO 21233 10/28/2021 NO SURVE O	
MATTHEW D. SVEJKOVSKY Title SURVEY DEPARTMENT MANAGER Company Name THOMAS & HUTTON Address 611 BURROUGHS & CHAPIN BLVD. SUITE City MYRTLE BEACH Signature MUTTON Copy all pages of this Elevation Certificate and	21233 202 State ZIP C South Carolina 2957 Date Telep 10-28-2021 (843) all attachments for (1) community official, (2	7 hone Ex ) 839-8463	NO 21233 10/28/2021 NO SURVE O	
MATTHEW D. SVEJKOVSKY Title SURVEY DEPARTMENT MANAGER Company Name THOMAS & HUTTON Address 611 BURROUGHS & CHAPIN BLVD. SUITE City MYRTLE BEACH Signature MUTTON Copy all pages of this Elevation Certificate and	21233 202 State ZIP C South Carolina 2957 Date Telep 10-28-2021 (843) all attachments for (1) community official, (2 location, per C2(e), if applicable) CONSTRUTION AT DATE OF SURVEY.	7 hone Ex 339-8463 2) insurance agent	t.	
MATTHEW D. SVEJKOVSKY Title SURVEY DEPARTMENT MANAGER Company Name THOMAS & HUTTON Address 611 BURROUGHS & CHAPIN BLVD. SUITE City MYRTLE BEACH Signature MUTTON Copy all pages of this Elevation Certificate and Comments (including type of equipment and I ELEVATIONS SHOWN ARE OF FINISHED 0	21233 202 State ZIP C South Carolina 2957 Date Telep 10-28-2021 (843) all attachments for (1) community official, (2 location, per C2(e), if applicable) CONSTRUTION AT DATE OF SURVEY.	7 hone Ex 339-8463 2) insurance agent	t.	
MATTHEW D. SVEJKOVSKY Title SURVEY DEPARTMENT MANAGER Company Name THOMAS & HUTTON Address 611 BURROUGHS & CHAPIN BLVD. SUITE City MYRTLE BEACH Signature MUTTON Copy all pages of this Elevation Certificate and Comments (including type of equipment and I ELEVATIONS SHOWN ARE OF FINISHED 0	21233 202 State ZIP C South Carolina 2957 Date Telep 10-28-2021 (843) all attachments for (1) community official, (2 location, per C2(e), if applicable) CONSTRUTION AT DATE OF SURVEY.	7 hone Ex 339-8463 2) insurance agent	t.	

OMB No. 1660-0008 Expiration Date: November 30, 202

ELEVATION CERTIFICATE				Expiration Date	e: November 30, 2022		
IMPORTANT: In these spaces, copy the corresponding information from Section A.					FOR INSURA	NCE COMPANY USE	
(server)	ding Street Address (including Apt., Unit, Suite, an 44 AINSLEY DRIVE	nd/or Bldg. No.) or P	.O. Route and Bo	ox No.	Policy Numbe	Ē.	
City		State	ZIP Code		Company NAI	C Number	
LII	TLE RIVER	South Carolina	29566				
	SECTION E – BUILDING ELEVATION INFORMATION (SURVEY NOT REQUIRED) FOR ZONE AO AND ZONE A (WITHOUT BFE)						
con	For Zones AO and A (without BFE), complete Items E1–E5. If the Certificate is intended to support a LOMA or LOMR-F request, complete Sections A, B,and C. For Items E1–E4, use natural grade, if available. Check the measurement used. In Puerto Rico only, enter meters.						
E1.	Provide elevation information for the following and the highest adjacent grade (HAG) and the lowest a) Top of bottom floor (including basement,	d check the appropr adjacent grade (LA	iate boxes to sho G).	w whethe	r the elevation i	s above or below	
	crawlspace, or enclosure) is		feet	🗌 meter	s 🗌 above o	r 🔲 below the HAG.	
	<li>b) Top of bottom floor (including basement, crawlspace, or enclosure) is</li>	1 <del></del>	[] feet	🗌 meter	s 🗌 above o	r 🗌 below the LAG.	
E2.	For Building Diagrams 6-9 with permanent flood	openings provided i	n Section A Item	s 8 and/or	9 (see pages 1	-2 of Instructions),	
	the next higher floor (elevation C2.b in the diagrams) of the building is	1	[] feet	meter	s 🗌 above o	r Delow the HAG.	
E3.	Attached garage (top of slab) is		feet	meter	s 🗌 above o	r Delow the HAG.	
E4.	Top of platform of machinery and/or equipment servicing the building is		feet	🗌 meter	s 🗌 above o	r Delow the HAG.	
E5.	Zone AO only: If no flood depth number is availab floodplain management ordinance?					ne community's nation in Section G.	
	SECTION F - PROPERTY OW	NER (OR OWNER	S REPRESENT	ATIVE) CE	RTIFICATION		
The con	property owner or owner's authorized representat munity-issued BFE) or Zone AO must sign here. T	ive who completes S The statements in Se	Sections A, B, an ections A, B, and	d E for Zo E are cor	ne A (without a rect to the best	FEMA-issued or of my knowledge.	
Property Owner or Owner's Authorized Representative's Name							
Add	iress	Ci	ty	Sta	ate	ZIP Code	
Sig	nature	Da	ate	Te	lephone		
Cor	nments					here if attachments.	
			12				
FEN	IA Form 086-0-33 (12/19)	Replaces all previou	us editions.			Form Page 3 of 6	

OMB No. 1660-0008


ELEVATION CERTIFICATE	Expiration Date: November 30, 2022
MPORTANT: In these spaces, copy the corresponding information from Section A.	FOR INSURANCE COMPANY USE
Building Street Address (including Apt., Unit, Suite, and/or Bldg. No.) or P.O. Route and Box No 2044 AINSLEY DRIVE	o. Policy Number:
City State ZIP Code	Company NAIC Number
LITTLE RIVER South Carolina 29566	
SECTION G - COMMUNITY INFORMATION (OPTION	AL)
The local official who is authorized by law or ordinance to administer the community's floodplain Sections A, B, C (or E), and G of this Elevation Certificate. Complete the applicable item(s) and used in Items G8–G10. In Puerto Rico only, enter meters.	n management ordinance can complete d sign below. Check the measurement
G1. The information in Section C was taken from other documentation that has been sign engineer, or architect who is authorized by law to certify elevation information. (Indica data in the Comments area below.)	ed and sealed by a licensed surveyor, ate the source and date of the elevation
G2. A community official completed Section E for a building located in Zone A (without a or Zone AO.	FEMA-issued or community-issued BFE)
G3. The following information (Items G4–G10) is provided for community floodplain mana	agement purposes.
G4. Permit Number G5. Date Permit Issued	G6. Date Certificate of Compliance/Occupancy Issued
G7. This permit has been issued for:	nt
G8. Elevation of as-built lowest floor (including basement)	] feet 🗌 meters Datum
G9. BFE or (in Zone AO) depth of flooding at the building site:	] feet [] meters Datum
G10. Community's design flood elevation:	] feet [] meters Datum
Local Official's Name Title	
Community Name Telephone	
Signature Date	
Comments (including type of equipment and location, per C2(e), if applicable)	
	Check here if attachments.
FEMA Form 086-0-33 (12/19) Replaces all previous editions.	Form Page 4 of

## **BUILDING PHOTOGRAPHS ELEVATION CERTIFICATE** See Instructions for Item A6.

OMB No. 1660-0008 Expiration Date: November 30, 2022


IMPORTANT: In these spaces, copy the corresponding information from Section A. Building Street Address (including Apt., Unit, Suite, and/or Bldg. No.) or P.O. Route and Box No. 2044 AINSLEY DRIVE			FOR INSURANCE COMPANY USE	
			Policy Number:	
City	State	ZIP Code	Company NAIC Number	
LITTLE RIVER	South Carolina	29566		

If using the Elevation Certificate to obtain NFIP flood insurance, affix at least 2 building photographs below according to the instructions for Item A6. Identify all photographs with date taken; "Front View" and "Rear View"; and, if required, "Right Side View" and "Left Side View." When applicable, photographs must show the foundation with representative examples of the flood openings or vents, as indicated in Section A8. If submitting more photographs than will fit on this page, use the Continuation Page.



FRONT ELEVATION (10/28/2021) FFE: 25.1' GARAGE EL.: 24.8' Photo One Caption

Clear Photo One



1115 10/20/4 LEFT ELEVATION (10/28/2021) HEAT PUMP PAD EL.: 25.2' Clear Photo Two Photo Two Caption

FEMA Form 086-0-33 (12/19)

Replaces all previous editions.

Form Page 5 of 6

## **ELEVATION CERTIFICATE**

## **BUILDING PHOTOGRAPHS**

Continuation Page

OMB No. 1660-0008 r 30 2022

LEEVATION OLIVITI TOATE	Continuation	rage	Expiration Date: November 30, 2022	
IMPORTANT: In these spaces, copy the	FOR INSURANCE COMPANY USE			
Building Street Address (including Apt., Unit, Suite, and/or Bldg. No.) or P.O. Route and Box No. 2044 AINSLEY DRIVE			Policy Number:	
City	State	ZIP Code	Company NAIC Number	
LITTLE RIVER	South Carolina 29566			

If submitting more photographs than will fit on the preceding page, affix the additional photographs below. Identify all photographs with: date taken; "Front View" and "Rear View"; and, if required, "Right Side View" and "Left Side View." When applicable, photographs must show the foundation with representative examples of the flood openings or vents, as indicated in Section A8.




Photo Three Caption RIGHT ELEVATION (10/28/2021)

**Clear Photo Three** 



FEMA Form 086-0-33 (12/19)

Replaces all previous editions.

Form Page 6 of 6