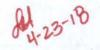
U.S. DEPARTMENT OF HOMELAND SECURITY Federal Emergency Management Agency National Flood Insurance Program



OMB No. 1660-0008 Expiration Date: November 30, 2018

ELEVATION CERTIFICATE Important: Follow the instructions on pages 1–9.

Copy all pages of this Elevation Certificate and all attachments for (1) community official. (2) insurance agent/company, and (3) building owner

		Y INFORMATION		FOR INSURANCE COMPANY U
A1. Building Owner's Name KARONDA J. COLLINS	Policy Number:			
A2. Building Street Address (in Box No. 304 RUM GULLY ROAD	Company NAIC Number:			
City MURRELLS INLET		State South	n Carolina	ZIP Code 29576
A3. Property Description (Lot a MOUNT GILEAD LOT 112 TA)	A second		Legal Description, et	c.)
A4. Building Use (e.g., Reside	ntial, Non-Residential,	Addition, Accessor	ry, etc.) RESIDEN	ITIAL
A5. Latitude/Longitude: Lat. N	N-33-34-21	Long. W-79-01-10) Horizonta	Il Datum: NAD 1927 X NAD 1983
A6. Attach at least 2 photograp	ohs of the building if th	ne Certificate is bein	ng used to obtain floo	d insurance.
A7. Building Diagram Number	1B			
A8. For a building with a crawle				
a) Square footage of craw			N/A sq ft	
				t above adjacent grade N/A
c) Total net area of flood of	ppenings in A8.b	N/A s	q in	
d) Engineered flood openi	ngs? Yes X	No		
A9. For a building with an attac	hed garage:			
A9. For a building with an attac		698.00 s	a ft	
a) Square footage of attac	hed garage	698.00 s		accept grade, N/A
a) Square footage of attact b) Number of permanent fi	hed garage	ttached garage with	nin 1.0 foot above ad	acent grade N/A
a) Square footage of attact b) Number of permanent fl c) Total net area of flood of	hed garagelood openings in the at	ttached garage with		acent grade N/A
a) Square footage of attact b) Number of permanent fi	hed garagelood openings in the at	ttached garage with	nin 1.0 foot above ad	acent grade N/A
a) Square footage of attact b) Number of permanent flic) Total net area of flood of d) Engineered flood opening	hed garagelood openings in the at	ttached garage with // N/A	nin 1.0 foot above ad	ORMATION
a) Square footage of attact b) Number of permanent flic c) Total net area of flood of d) Engineered flood opening S B1. NFIP Community Name &	hed garagelood openings in the all penings in A9.b Yes	ttached garage with N/A	nin 1.0 foot above ad	
a) Square footage of attact b) Number of permanent flood of the control of the co	hed garage	INSURANCE RATE B2. Cour HORRY B7. FIRM Panel Effective/ Revised Date	sq in TE MAP (FIRM) INF nty Name B8. Flood Zone(s)	B3: State South Carolina B9. Base Flood Elevation(s) (Zone AO, use Base Flood Depth)
a) Square footage of attact b) Number of permanent file c) Total net area of flood of d) Engineered flood opening S B1. NFIP Community Name & HORRY COUNTY 450104 44. Map/Panel B5. Suffix	hed garage	INSURANCE RATE B2. Cour HORRY B7. FIRM Panel Effective/	sq in TE MAP (FIRM) INF nty Name B8. Flood Zone(s)	B3: State South Carolina B9. Base Flood Elevation(s)
a) Square footage of attact b) Number of permanent fl c) Total net area of flood of d) Engineered flood opening S B1. NFIP Community Name & HORRY COUNTY 450104 4. Map/Panel Number B5. Suffix	hed garage	INSURANCE RATE B2, Cour HORRY B7. FIRM Panel Effective/ Revised Date 08-23-1999	sq in TE MAP (FIRM) INF Ty Name B8. Flood Zone(s) AE e flood depth entered	B9. Base Flood Elevation(s) (Zone AO, use Base Flood Depth)
a) Square footage of attact b) Number of permanent file c) Total net area of flood of d) Engineered flood opening SB1. NFIP Community Name & HORRY COUNTY 450104 4. Map/Panel Number 5051 C 0734 H B10. Indicate the source of the	hed garage	B7. FIRM Panel Effective/ Revised Date 08-23-1999	sq in TE MAP (FIRM) INF THE MAP (FIRM) INF	B9. Base Flood Elevation(s) (Zone AO, use Base Flood Depth)
a) Square footage of attact b) Number of permanent file c) Total net area of flood of d) Engineered flood opening S B1. NFIP Community Name & HORRY COUNTY 450104 4. Map/Panel Number 5051 C 0734 H B10. Indicate the source of the	hed garage	B7. FIRM Panel Effective/ Revised Date 08-23-1999 INSURANCE RA B2. Cour HORRY B7. FIRM Panel Effective/ Revised Date 08-23-1999 In (BFE) data or bas mined Other/S	sq in TE MAP (FIRM) INF The map (FIRM) INF	B3: State South Carolina B9. Base Flood Elevation(s) (Zone AO, use Base Flood Depth) 11

ELEVATION CERTIFICATE

OMB No. 1660-0008 Expiration Date: November 30, 2018

MPORTANT: In these spaces, copy the c	orresponding information from Section A.	FOR INSURANCE COMPANY	/ USE
Building Street Address (including Apt., Uni 304 RUM GULLY ROAD	No. Policy Number:	Policy Number: Company NAIC Number	
City MURRELLS INLET	Company NAIC Number		
SECTION C - E	BUILDING ELEVATION INFORMATION (SUF	RVEY REQUIRED)	
A new Elevation Certificate will be re C2_Elevations – Zones A1–A30, AE, AH,	Construction Drawings Building Under quired when construction of the building is comp A (with BFE), VE, V1–V30, V (with BFE), AR, A ding to the building diagram specified in Item A7. C RTN Vertical Datum: NGVD 192	lete. R/A, AR/AE, AR/A1–A30, AR/AH, AR/A0 In Puerto Rico only, enter meters.	
	elevations in items a) through h) below.	*	
□ NGVD 1929 □ NAVD 193 Datum used for building elevations may	88 Other/Source:ust be the same as that used for the BFE.		_
battan disca for building elevations in	ust be the same as that used for the DFE.	Check the measurement us	sed.
a) Top of bottom floor (including base	ement, crawlspace, or enclosure floor)	15.37 X feet meters	
_b) Top of the next higher floor		N/A feet meters	
c) Bottom of the lowest horizontal str	uctural member (V Zones only)	N/A feet meters	
d) Attached garage (top of slab)		13.37 X feet meters	
e) Lowest elevation of machinery or (Describe type of equipment and le	13.08 🗵 feet 🗌 meters		
f) Lowest adjacent (finished) grade r	next to building (LAG)	12.12 X feet meters	
g) Highest adjacent (finished) grade	next to building (HAG)	13.77 X feet meters	
 Lowest adjacent grade at lowest e structural support 	elevation of deck or stairs, including	12.12 X feet meters	
SECTION D -	SURVEYOR, ENGINEER, OR ARCHITECT	CERTIFICATION	
I certify that the information on this Certific statement may be punishable by fine or in	d by a land surveyor, engineer, or architect authorate represents my best efforts to interpret the data prisonment under 18 U.S. Code, Section 1001. wrovided by a licensed land surveyor?	ta available. I understand that any false	
Certifier's Name	License Number SC PLS 27446		
F. WILLIAM FAIREY, IV Title LICENSED LAND SURVEYOR	a Riage		
Company Name SPARTINA LAND SURVEYING	V	Seal	
Address 602 MAIN STREET		Here	S
CONWAY	State ZIP Code South Carolina 29526	September 1	
Signature Alle Man I	Date Telephor 04-23-2018 (843) 340		
Copy all pages of this Elevation Certificate a	and all attachments for (1) community official, (2) in	surance agent/company, and (3) building	owner
FLOOD PANEL 45051 C 0784K PLACES FROM NGVD 1929 DATUM TO NAVD 19 (NGVD 1929 ELEVATION) - 1' = (NAVD 1	IN FLOOD ZONE AE-11 (NGVD 1929 DATUM) F SUBJECT PROPERTY IN FLOOD ZONE AE-13 83 DATUM IS AS FOLLOWS: 983 ELEVATION) CONSTRUCTION MEETS BOTH CURRENT AN	3 (NAVD 1983 DATUM). CONVERSION	

BUILDING PHOTOGRAPHS

ELEVATION CERTIFICATE

See Instructions for Item A6.

OMB No. 1660-0008 Expiration Date: November 30, 2018

IMPORTANT: In these spaces, copy the corresponding information from Section A. Building Street Address (including Apt., Unit, Suite, and/or Bldg. No.) or P.O. Route and Box No. 304 RUM GULLY ROAD			FOR INSURANCE COMPANY USE Policy Number:	
City MURRELLS INLET	1	State South Carolina	ZIP Code 29576	Company NAIC Number

If using the Elevation Certificate to obtain NFIP flood insurance, affix at least 2 building photographs below according to the instructions for Item A6. Identify all photographs with date taken; "Front View" and "Rear View"; and, if required, "Right Side View" and "Left Side View." When applicable, photographs must show the foundation with representative examples of the flood openings or vents, as indicated in Section A8. If submitting more photographs than will fit on this page, use the Continuation Page.



Photo One

FRONT VIEW 1 Photo One Caption

Clear Photo One



Photo Two Caption FRONT VIEW 2

Clear Photo Two

BUILDING PHOTOGRAPHS

ELEVATION CERTIFICATE

Continuation Page

OMB No. 1660-0008 Expiration Date: November 30, 2018

IMPORTANT: In these spaces, copy	FOR INSURANCE COMPANY USE Policy Number:		
Building Street Address (including Apt., Unit, Suite, and/or Bldg. No.) or P.O. Route and Box No. 304 RUM GULLY ROAD			
City	State	ZIP Code	Company NAIC Number
MURRELLS INLET	South Carolina	29576	

If submitting more photographs than will fit on the preceding page, affix the additional photographs below. Identify all photographs with: date taken; "Front View" and "Rear View"; and, if required, "Right Side View" and "Left Side View." When applicable, photographs must show the foundation with representative examples of the flood openings or vents, as indicated in Section A8.




Photo Three

Photo Three Caption REAR VIEW

Clear Photo Three




Photo Four Caption SIDE VIEW

Clear Photo Four