U.S. DEPARTMENT OF HOMELAND SECURITY Federal Emergency Management Agency National Flood Insurance Program

1

# **ELEVATION CERTIFICATE**

Important: Follow the instructions on pages 1-9.

OMB No. 1660-0008 Expiration Date: November 30, 2022

> 145794 12-12-22 M26

Copy all pages of this	Elevation Ce	rtificate and all attachn	nents for	(1) communit	y official, (2) insu	rance agent/compan	y, and (3) building owner	
SECTION A – PROPERTY INFORMATION					FOR INSUF	RANCE COMPANY USE		
A1. Building Owne DALE CHARLES E						Policy Num	ber:	
<ul> <li>A2. Building Street Address (including Apt., Unit, Suite, and/or Bldg. No.) or P.O. Route and Box No.</li> <li>UNIT 1109 OCEAN LAKES FAMILY CAMPGROUND</li> </ul>					Company N	AIC Number:		
	LAKES FAN	ILY CAMPGROUND		Ctata		ZID Code		
City MYRTLE BEAC					ZIP Code 29579			
A3. Property Desc PIN 459-13-01-031		nd Block Numbers, Ta	x Parcel	Number, Leg	jal Description, et	tc.)		
A4. Building Use (e	e.g., Residen	tial, Non-Residential,	Addition,	Accessory, e	etc.) RESIDEN	ITIAL		
A5. Latitude/Longit	A5. Latitude/Longitude: Lat. 33-37-08 N Long. 78-57-38 W Horizontal Datum: NAD 1927 🔀 NAD 1983						927 🛛 NAD 1983	
A6. Attach at least	2 photograp	hs of the building if the	e Certifica	ate is being u	sed to obtain floo	od insurance.		
A7. Building Diagra	m Number	6						
A8. For a building v	with a crawls	pace or enclosure(s):						
a) Square foot	age of crawl	space or enclosure(s)			120.00 sq ft			
b) Number of p	ermanent flo	od openings in the cra	awlspace	or enclosure	e(s) within 1.0 foo	t above adjacent gra	ade 2	
c) Total net are	ea of flood op	enings in A8.b		400.00 sq in				
d) Engineered	flood openin	gs? 🛛 Yes 🗌 N	lo					
A9. For a building w	vith an attach	ed garage:						
a) Square foot	age of attach	ed garage		N/A sq ft				
b) Number of p	ermanent flo	od openings in the att	tached g	arage within '	1.0 foot above ad	jacent grade N/A		
c) Total net are	ea of flood op	penings in A9.b		N/A sq	in			
d) Engineered	flood openin	gs? 🗌 Yes 🖂 N	10					
	SE	CTION B - FLOOD	NSURA	NCE RATE	MAP (FIRM) INI	FORMATION		
B1. NFIP Community Name & Community Number HORRY COUNTY 450104				B2. County Name HORRY COUNTY			B3. State South Carolina	
B4. Map/Panel Number	B5. Suffix	B6. FIRM Index Date	B7. FIRM Panel Effective/ Revised Date		B8. Flood Zone(s)	B9. Base Flood E (Zone AO, us	Base Flood Elevation(s) (Zone AO, use Base Flood Depth)	
45051C0802	к	12-16-2021	12-16-2	2021	AE	11		
		Base Flood Elevation				d in Item B9:		
B11. Indicate eleva	ation datum ı	used for BFE in Item B	89: 🗌 N	GVD 1929	🔀 NAVD 1988	Other/Source:		
Charles Person and		a Coastal Barrier Reso			) area or Otherw	ise Protected Area (	OPA)? 🗌 Yes 🖂 No	
Designation	Date:		CBRS					

ELEVATION CERTIFICATE	OMB No. 1660-0008 Expiration Date: November 30, 2022					
IMPORTANT: In these spaces, copy the correspond	FOR INSURANCE COMPANY USE					
Building Street Address (including Apt., Unit, Suite, and UNIT 1109 OCEAN LAKES FAMILY CAMPGROUND			Policy Nur			
CityStateZIP CodeMYRTLE BEACHSouth Carolina29579				Company NAIC Number		
SECTION C - BUILDING	ELEVATION INFORMAT	ION (SURVEY R	EQUIRED)			
C1. Building elevations are based on: Constru *A new Elevation Certificate will be required whe	<b>5</b>	ding Under Construng is complete.	uction* 🛛 🖂	S Finished Construction		
C2. Elevations – Zones A1–A30, AE, AH, A (with BF Complete Items C2.a–h below according to the b	ouilding diagram specified i	in Item A7. In Puert	AE, AR/A1-	–A30, AR/AH, AR/AO. , enter meters.		
Benchmark Utilized: VRS GPS	Vertical Datum:					
Indicate elevation datum used for the elevations i		w.				
☐ NGVD 1929 ⊠ NAVD 1988 ☐ Oth Datum used for building elevations must be the s		BFE.	Check	the measurement used.		
a) Top of bottom floor (including basement, craw	lspace, or enclosure floor)		10.4 🛛	feet meters		
b) Top of the next higher floor			21.8 ×	feet 🗌 meters		
c) Bottom of the lowest horizontal structural mer	nber (V Zones only)		N/A	] feet 🗌 meters		
d) Attached garage (top of slab)			N/A	] feet 🗌 meters		
<ul> <li>e) Lowest elevation of machinery or equipment (Describe type of equipment and location in C</li> </ul>	servicing the building comments)		20.3 🖂	] feet 🗌 meters		
f) Lowest adjacent (finished) grade next to build	ling (LAG)		10.2 🛛	] feet 🗌 meters		
g) Highest adjacent (finished) grade next to build	ding (HAG)		10.3 🛛	feet inters		
<ul> <li>h) Lowest adjacent grade at lowest elevation of structural support</li> </ul>	deck or stairs, including		10.2 ×	] feet 🗌 meters		
SECTION D - SURVEYO	DR, ENGINEER, OR ARC	CHITECT CERTIF	ICATION			
This certification is to be signed and sealed by a land I certify that the information on this Certificate represen- statement may be punishable by fine or imprisonmen	ents my best efforts to inter	pret the data availa	y law to cert able. I under	ify elevation information. rstand that any false		
Were latitude and longitude in Section A provided by	a licensed land surveyor?		Che	eck here if attachments.		
Certifier's Name EVERRETT T. JOHNSON II	License Number 30766			TH CAROL		
Title OWNER/PLS			and a second	ANAL LAND ANAL		
Company Name J & W PROFESSIONAL LAND SURVEYORS, LLC		=	IIIIIIIIIIIIIIIIIIIIIIIIIIIIIIIIIIIIII	No. 30766		
Address 3370 TRULUCK JOHNSON ROAD						
City AYNOR	State South Carolina	ZIP Code 29511		T. JUNIN		
Signature	Date 12-08-2022	Telephone (843) 241-3800	Ext.			
Copy all pages of this Elevation Certificate and all attac	hments for (1) community o	fficial, (2) insurance	agent/comp	any, and (3) building owner.		
Comments (including type of equipment and location, THE AC IS ON A RAISED PLATFORM AND IT IS TH	per C2(e), if applicable) IE LOWEST MACHINERY	ACCESSING THE	HOUSE.			

5

۲

#### **ELEVATION CERTIFICATE**

### **BUILDING PHOTOGRAPHS**

See Instructions for Item A6.

OMB No. 1660-0008 Expiration Date: November 30, 2022

IMPORTANT: In these spaces, copy the cor	FOR INSURANCE COMPANY USE		
Building Street Address (including Apt., Unit, S UNIT 1109 OCEAN LAKES FAMILY CAMPGR	Policy Number:		
City	State	ZIP Code	Company NAIC Number
MYRTLE BEACH	South Carolina	29579	

If using the Elevation Certificate to obtain NFIP flood insurance, affix at least 2 building photographs below according to the instructions for Item A6. Identify all photographs with date taken; "Front View" and "Rear View"; and, if required, "Right Side View" and "Left Side View." When applicable, photographs must show the foundation with representative examples of the flood openings or vents, as indicated in Section A8. If submitting more photographs than will fit on this page, use the Continuation Page.




Photo One Caption

Clear Photo One




Photo Two Caption

## **ELEVATION CERTIFICATE**

#### BUILDING PHOTOGRAPHS Continuation Page

OMB No. 1660-0008 Expiration Date: November 30, 2022

IMPORTANT: In these spaces, copy the corr	FOR INSURANCE COMPANY USE		
Building Street Address (including Apt., Unit, S UNIT 1109 OCEAN LAKES FAMILY CAMPGR	Policy Number:		
City	State	ZIP Code	Company NAIC Number
MYRTLE BEACH	South Carolina	29579	

If submitting more photographs than will fit on the preceding page, affix the additional photographs below. Identify all photographs with: date taken; "Front View" and "Rear View"; and, if required, "Right Side View" and "Left Side View." When applicable, photographs must show the foundation with representative examples of the flood openings or vents, as indicated in Section A8.




Photo Three Caption

Clear Photo Three




Photo Four Caption

Replaces all previous editions.