U.S. DEPARTMENT OF HOMELAND SECURITY

Federal Emergency Management Agency

National Flood Insurance Program



OMB No. 1660-0008 Expiration Date: November 30, 2022

4-28-21 M26

ELEVATION CERTIFICATE

Important: Follow the instructions on pages 1-9.

Copy all pages of this Elevation Certificate and all attachments for (1) community official, (2) insurance agent/company, and (3) building owner.

SECTION A - PROPERTY INFORMATION	FOR INSURANCE COMPANY USE	
A1. Building Owner's Name	Policy Number:	
H AND H CONTRUCTORS		
A2. Building Street Address (including Apt., Unit, Suite, and/or Bldg. No.) or P.O. Route and Box No.	Company NAIC Number:	
1759 SAPPHIRE DRIVE		
City State	ZIP Code	
LONGS South Carolina	29568	
A3. Property Description (Lot and Block Numbers, Tax Parcel Number, Legal Description, etc.) LOT 451 PLANTATION PINES PHASE 5C, PIN 304-15-01-0065, PLAT BOOK 285 PAGE 231		
A4. Building Use (e.g., Residential, Non-Residential, Addition, Accessory, etc.) RESIDENTIAL		
A5. Latitude/Longitude: Lat. 33 53'23.51" Long. 78 42'22.97" Horizontal Date	um: NAD 1927 🔀 NAD 1983	
A6. Attach at least 2 photographs of the building if the Certificate is being used to obtain flood inst	urance.	
A7. Building Diagram Number 1A	- 6	
A8. For a building with a crawlspace or enclosure(s):		
a) Square tootage of crawlspace or enclosure(s) NA sq ft	Commence of the second	
b) Number of permanent flood openings in the crawlspace or enclosure(s) within 1.0 foot above	ve adjacent grade NA	
c) Total net area of flood openings in A8.b NA sq in		
d) Enginee ed flood openings?		
A9. For a building with an attached garage:		
a) Square footage of attached garage sq ft		
b) Number of permanent flood openings in the attached garage within 1.0 foot above adjacent	t grade NA	
c) Total net area of flood openings in A9.b NA sq in		
d) Engineered flood openings?		
SECTION B - FLOOD INSURANCE RATE MAP (FIRM) INFORM	MATION	
B1. NFIP Community Name & Community Number B2. County Name	B3. State	
HORRY COUNTY 450104 HORRY	South Carolina	
B4. Map/Panel Number B5. Suffix Date B7. FIRM Panel Effective/ Revised Date B8. Flood Zone(s)	Base Flood Elevation(s) (Zone AO, use Base Flood Depth)	
45051C0415 J 9-17-2003 3-30-2006 AE 20	0.0	
B10. Indicate the source of the Base Flood Elevation (BFE) data or base flood depth entered in Ite	em B9;	
☐ FIS Profile ☐ FIRM ☐ Community Determined ☑ Other/Source: LOMR 06-04-B1:		
B11. Indicate elevation datum used for BFE in Item B9: ☑ NGVD 1929 ☐ NAVD 1988 ☐	Other/Source:	
P42 In the builty or hearted in a Country Day of the Company		
B12. Is the building located in a Coastal Barrier Resources System (CBRS) area or Otherwise Pro	otected Area (OPA)? Yes X No	
Designation Date: CBRS DPA	otected Area (OPA)? Yes X No	

ELEVATION CERTIFICATE

OMB No. 1660-0008 Expiration Date: November 30, 2022

IMPORTANT: In	In these spaces, copy the corresponding information from Section A.		FOR INSURANCE COMPANY USE	
Building Street A	dress (including Apt., Unit, Suite, and/or Bldg. No.) or P.O. Rout DRIVE	e and Box No.	Policy Number:	
City	State ZIP 0	Code	Company NAIC Number	
LONGS	South Carolina 2950		osinpany water italiasi	
	SECTION C - BUILDING ELEVATION INFORMAT	ION (SURVEY RE	EQUIRED)	
C1. Building el	vations are based on: Construction Drawings* Build	ling Under Constru	ction* Finished Construction	
*A new Ele	ation Certificate will be required when construction of the building	g is complete.		
Complete	 Zones A1–A30, AE, AH, A (with BFE), VE, V1–V30, V (with BF ems C2.a–h below according to the building diagram specified in Utilized: GPS Vertical Datum: 	ltem A7. In Puerto	AE, AR/A1–A30, AR/AH, AR/AO. o Rico only, enter meters.	
	vation datum used for the elevations in items a) through h) below	٧.		
-	GVD 1929 NAVD 1988 Other/Source:	FE		
Datum use	for building elevations must be the same as that used for the B	rE.	Check the measurement used.	
a) Top of	ottom floor (including basement, crawlspace, or enclosure floor)		26.8 feet meters	
	ne next higher floor		NA feet meters	
	of the lowest horizontal structural member (V Zones only)		NA feet meters	
	d garage (top of slab)		26.4 feet meters	
e) Lowest	elevation of machinery or equipment servicing the building type of equipment and location in Comments)	4.4	26.2 feet meters	
	adjacent (finished) grade next to building (LAG)		26.0 🔀 feet 🗌 meters	
	adjacent (finished) grade next to building (HAG)		26.1 Teet meters	
	adjacent grade at lowest elevation of deck or stairs, including al support		26.0 🔀 feet 🗌 meters	
	SECTION D - SURVEYOR, ENGINEER, OR ARC	HITECT CERTIFI	CATION	
I certify that the	is to be signed and sealed by a land surveyor, engineer, or archaformation on this Certificate represents my best efforts to interpretable by fine or imprisonment under 18 U.S. Code, Section 18 U.S. Code, Section 18 U.S.	pret the data availa	law to certify elevation information. lble. I understand that any false	
	d longitude in Section A provided by a licensed land surveyor?		☐ Check here if attachments.	
Certifier's Name				
JAN K. DALE	L-12236		TH CARO	
Title	AND OUR FVOR		OSOFESSION 1	
	AL LAND SURVEYOR		1 2 S	
Company Name			ば L-12236 ☆	
Address			1 5 8	
891 COPAS R	OAD		SURVEY	
City SHALLOTTE	State North Carolina	ZIP Code 28470	AN K. DAL	
Signature	Rale Date 4-13-21	Telephone 9107544477	Ext.	
Copy all pages of	this Elevation Certificate and all attachments for (1) community of		agent/company, and (3) building owner.	
_//	uding type of equipment and location, per C2(e), if applicable)	(E) modition	(-)	
Comments (incl	type of equipment and location, per C2(e), if applicable)			
			to the second second	

ELEVATION CERTIFICATE

OMB No. 1660-0008 Expiration Date: November 30, 2022

IMPORTANT: In th	ese spaces, copy the corr	responding information f	rom Section A.		FOR INSURANCE	CE COMPANY USE
The same of the sa	ress (including Apt., Unit, S				Policy Number:	IN TO WAR
1759 SAPPHIRE	DRIVE					
City		State	ZIP Code	1	Company NAIC	Number
LONGS		South Carolina	29568			STRUL A CALL
	SECTION E - BUILD	DING ELEVATION INFOR OR ZONE AO AND ZONE	RMATION (SURVEY A (WITHOUT BFE)	NOT F	REQUIRED)	
For Zones AO and complete Sections enter meters.	A (without BFE), complete A, B,and C. For Items E1-E	Items E1–E5. If the Certific E4, use natural grade, if av	cate is intended to sup ailable. Check the me	pport a L easurem	OMA or LOMR- nent used. In Pue	F request, erto Rico only,
the highest ad	tion information for the follow acent grade (HAG) and the tiom floor (including baseme	e lowest adjacent grade (LA		vhether t	the elevation is a	above or below
crawlspace	e, or enclosure) is		feet [meters	above or	below the HAG.
	tom floor (including baseme e, or enclosure) is	nt,	feet	meters	above or	below the LAG.
	agrams 6–9 with permaner	nt flood openings provided	in Section A Items 8 a	and/or 9	(see pages 1–2	of Instructions),
	of the building is		feet [meters	above or	below the HAG.
E3. Attached gara	e (top of slab) is		[] feet []	meters	above or	below the HAG.
E4. Top of platform servicing the b	of machinery and/or equipolitical	pment		meters	□ above or	below the HAG.
E5. Zone AO only	If no flood depth number is			d in acco	ordance with the	community's
				1-0		
71		RTY OWNER (OR OWNER				Takk insued on
community-issued	er or owner's authorized rep BFE) or Zone AO must sign	n here. The statements in S	Sections A, B, and E a	are corre	ect to the best of	my knowledge.
Property Owner or	wner's Authorized Repres	sentative's Name				
				21-1		77.7
Address		C	City	Stat	le	ZIP Code
Signature		D	Date	Tele	ephone	
						<u> </u>
Comments						
					Check he	ere if attachments.

ELEVATION CERTIFICATE

OMB No. 1660-0008 Expiration Date: November 30, 2022

IMPORTANT: In these space	ces, copy the corresponding informatio	n from Section A.	FOR INSURANCE COMPANY USE
Building Street Address (including Apt., Unit, Suite, and/or Bldg. No.) or P.O. Route and Box No.			Policy Number:
1759 SAPPHIRE DRIVE			
City	State	ZIP Code	Company NAIC Number
LONGS	South Carolina	29568	
	SECTION G - COMMUNITY I	NFORMATION (OPTIONAL)
Sections A, B, C (or E), and	horized by law or ordinance to administer to a dminister to a dmin	the community's floodplain m	nanagement ordinance can complete
G1. The information in engineer or archidata in the Comm	n Section C was taken from other documentect who is authorized by law to certify elements area below.)	evation information. (Indicate	the source and date of the elevation
or Zone AO.	cial completed Section E for a building local completed Section E for a building local complete section E for a building local		
G3		strained in occupion the inage	
G4. Permit Number	G5. Date Permit Issu	ued G6.	Date Certificate of Compliance/Occupancy Issued
G7. This permit has been i	issued for: New Construction] Substantial Improvement	
G8. Elevation of as-built lo of the building:	west floor (including basement)	fe	eet meters Datum
G9. BFE or (in Zone AO)	depth of flooding at the building site:	fe	et meters Datum
G10. Community's design fl	lood elevation:	fe	eet meters Datum
Local Official's Name		Title	
Community Name		Telephone	
Signature		Date	
Comments (including type of	of equipment and location, per C2(e), if app	plicable)	
			Check here if attachments.

BUILDING PHOTOGRAPHS

ELEVATION CERTIFICATE

See Instructions for Item A6.

OMB No. 1660-0008

Expiration Date: November 30, 2022

IMPORTANT: In these spaces, copy the corresponding information from Section A. Building Street Ad Iress (including Apt., Unit, Suite, and/or Bldg. No.) or P.O. Route and Box No. 1759 SAPPHIRE DRIVE			FOR INSURANCE COMPANY USE	
			Policy Number:	
City	State	ZIP Code	Company NAIC Number	
LONGS	South Carolina	29568		

If using the Elevation Certificate to obtain NFIP flood insurance, affix at least 2 building photographs below according to the instructions for Item A6. Identify all photographs with date taken; "Front View" and "Rear View"; and, if required, "Right Side View" and "Left Side View." When applicable, photographs must show the foundation with representative examples of the flood openings or vents, as indicated in Section A8. If submitting more photographs than will fit on this page, use the Continuation Page.




Photo One Captio FRONT VIEW 4-13-21



Photo Two Caption

REAR VIEW 4-13-21

BUILDING PHOTOGRAPHS

ELEVATION CERTIFICATE

Continuation Page

OMB No. 1660-0008

Expiration Date: November 30, 2022

IMPORTANT	In these spaces, copy the corresponding information from	FOR INSURANCE COMPANY USE	
Building Street Address (including Apt., Unit, Suite, and/or Bldg. No.) or P.O. Route and Box No. 1759 SAPPHIRE DRIVE		Policy Number:	
City	State	ZIP Code	Company NAIC Number
LONGS	South Carolina	29568	

If submitting more photographs than will fit on the preceding page, affix the additional photographs below. Identify all photographs with: date taken; "Front View" and "Rear View"; and, if required, "Right Side View" and "Left Side View." When applicable, photographs must show the foundation with representative examples of the flood openings or vents, as indicated in Section A8.




Photo Three Caption RIGHT VIEW 4-13-21




Photo Four Caption LEFT VIEW 4-13-21