U.S. DEPARTMENT OF HOMELAND SECURITY Federal Emergency Management Agency National Flood Insurance Program

OMB No. 1660-0008 Expiration Date: November 30, 2022

ELEVATION CERTIFICATE

Important: Follow the instructions on pages 1-9.

Copy all pages of this Elevation Certificate and all attachments for (1) community official, (2) insurance agent/company, and (3) building owner.

SECTION A - PROPERTY INFORMATION					FOR INSUF	RANCE COMPANY USE	
A1. Building Owner's Name Edwards Wood, Jr.				Policy Num	ber:		
A2. Building Street Address (including Apt., Unit, Suite, and/or Bldg. No.) or P.O. Route and Company 4464 Old Buck Creek Rd					Company N	IAIC Number:	
City Longs		State ZIP Code South Carolina 29568					
A3. Property Des Lot 1 Hawkins Cre	- 100 -	Block Numbers, Ta -08-04-0005	x Parcel	Number, Le	gal Description, e	etc.)	
A4. Building Use	(e.g., Residentia	al, Non-Residential,	Addition	Accessory,	etc.) Resident	tial	
A5. Latitude/Long	gitude: Lat. 34°	00'45.53"	Long. 7	8°44'32.48"	Horizont	al Datum: NAD	1927 X NAD 1983
A6. Attach at leas	st 2 photographs	s of the building if the	e Certific	ate is being u	used to obtain flo	od insurance.	
A7. Building Diag	ram Number _	5					
A8. For a building	with a crawlspa	ace or enclosure(s):					
a) Square fo	otage of crawlsp	pace or enclosure(s)			N/A sq ft		
b) Number of	f permanent floo	d openings in the cr	awlspace	e or enclosur	e(s) within 1.0 foo	ot above adjacent gra	ade N/A
c) Total net a	rea of flood ope	enings in A8.b		N/A sq ir	1		
d) Engineere	ed flood opening	s? Yes X	No				
A9. For a building	with an attache	d garage:					
ACCORDING OF DESCRIPTION OF THE PROPERTY OF TH		d garage		N/A sq f	ı		
		d openings in the at				diacent grade N/A	
5)		0 1/5				Jacon grado /iii	
		enings in A9.b		N/A SC	, m i		
d) Engineere	d flood opening	s? Yes X	10				
	SEC	TION B - FLOOD	INSURA	NCE RATE	MAP (FIRM) IN	FORMATION	
B1. NFIP Commu Horry County; 45		mmunity Number		B2. County Horry	Name		B3. State South Carolina
B4, Map/Panel Number	B5. Suffix	B6. FIRM Index Date	Eff	RM Panel ective/ vised Date	B8. Flood Zone(s)	B9. Base Flood B (Zone AO, us	Elevation(s) se Base Flood Depth)
45051C 0290	к	12-16-2021	12-16-		AE	32	
B10. Indicate the	source of the B	ase Flood Elevation	(BFE) d	ata or base f	ood depth entere	ed in Item B9:	
☐ FIS Prof	file X FIRM [Community Deter	mined	Other/Soi	ırce:		
B11. Indicate ele	vation datum us	sed for BFE in Item E	89: 🗌 N	IGVD 1929	X NAVD 1988	Other/Source:	
B12. Is the build	ing located in a	Coastal Barrier Reso	ources S	ystem (CBRS	S) area or Otherw	vise Protected Area (OPA)? Tyes X No
Designation	n Date:		CBRS	☐ OPA			
	Ş 						

ELEVATION CERTIFICATE

OMB No. 1660-0008 Expiration Date: November 30, 2022

FOR INSURANCE COMPANY USE		
Policy Number:		
Company NAIC Number		
Secretary (************************************		
OT REQUIRED)		
o i readines,		
ort a LOMA or LOMR-F request, surement used. In Puerto Rico only,		
ether the elevation is above or below		
eters above or below the HAG.		
eters above or below the LAG.		
d/or 9 (see pages 1–2 of Instructions),		
eters above or below the HAG.		
eters above or below the HAG.		
eters above or below the HAG.		
n accordance with the community's ust certify this information in Section G.		
) CERTIFICATION		
or Zone A (without a FEMA-issued or e correct to the best of my knowledge.		
State ZIP Code		
Telephone		

BUILDING PHOTOGRAPHS

ELEVATION CERTIFICATE

See Instructions for Item A6.

OMB No. 1660-0008 Expiration Date: November 30, 2022

IMPORTANT: In these spaces, copy the corresponding information from Section A.			FOR INSURANCE COMPANY USE Policy Number:	
Building Street Address (includin 4464 Old Buck Creek Rd				
City	State	ZIP Code	Company NAIC Number	
Longs	South Carolina	29568		

If using the Elevation Certificate to obtain NFIP flood insurance, affix at least 2 building photographs below according to the instructions for Item A6. Identify all photographs with date taken; "Front View" and "Rear View"; and, if required, "Right Side View" and "Left Side View." When applicable, photographs must show the foundation with representative examples of the flood openings or vents, as indicated in Section A8. If submitting more photographs than will fit on this page, use the Continuation Page.



Photo On

Photo One Caption Front View Photo Taken 07-19-2022


Clear Photo One



Photo Two

Photo Two Caption Rear View Photo Taken 07-26-2022

Clear Photo Two



THE PERSON NAMED IN

Physican are

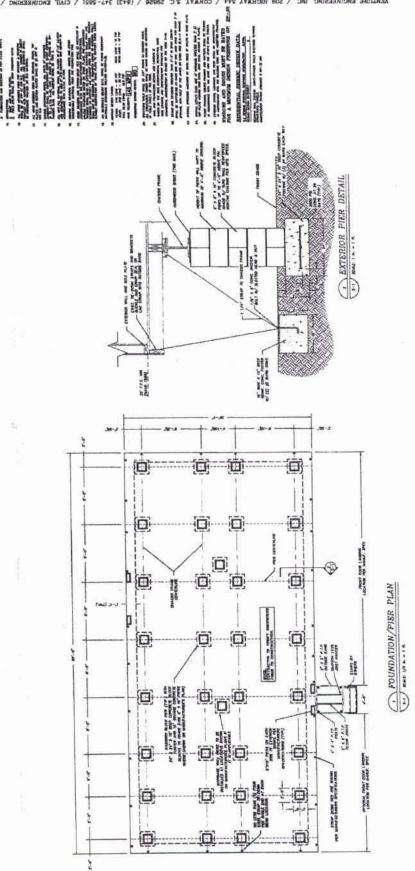
A CONTRACT OF THE CONTRACT OF

EDMYED MOOD 1E

SIXO80+0002 HOEEN COUNTY SC

MOOD RESIDENCE





ELEVATION CERTIFICATE

OMB No. 1660-0008 Expiration Date: November 30, 2022

MPORTANT: In these spaces, copy the corresponding information from Section A.			FOR INSURANCE COMPANY USE		
Building Street Address (including Apt., Unit, Suite, and/or I 4464 Old Buck Creek Rd	Bldg. No.) or P.O. Ro	oute and Box No.	Policy	Number:	
City State ZIP Code			Company NAIC Number		
Longs South	h Carolina 29	568			
SECTION C - BUILDING ELE	VATION INFORMA	TION (SURVEY R	EQUIR	ED)	
 C1. Building elevations are based on: Construction *A new Elevation Certificate will be required when concerning to the Service of C2. Elevations – Zones A1–A30, AE, AH, A (with BFE), V Complete Items C2.a–h below according to the building Benchmark Utilized: SC VRS 	nstruction of the build E, V1–V30, V (with I	BFE), AR, AR/A, AR d in Item A7. In Puerl	/AE, AR	/A1-A30,	AR/AH, AR/AO. meters.
Indicate elevation datum used for the elevations in ite					
☐ NGVD 1929 🕱 NAVD 1988 ☐ Other/So	ource:				
Datum used for building elevations must be the same	***************************************	BFE.	-		
a) Too of hotton floor (incl. din house out and discharge			35.0	eck the me	easurement used. meters
a) Top of bottom floor (including basement, crawlspa	ce, or enclosure floo	or)	377.59-5	65=25	
b) Top of the next higher floor			N/A	⊠ feet	meters
 Bottom of the lowest horizontal structural member 	(V Zones only)		N/A	✓ feet	meters
d) Attached garage (top of slab)		-	N/A	× feet	meters
 e) Lowest elevation of machinery or equipment services (Describe type of equipment and location in Common type) 	cing the building nents)		35.0		☐ meters
f) Lowest adjacent (finished) grade next to building (LAG)		30.6	× feet	meters
g) Highest adjacent (finished) grade next to building	(HAG)		32.3	× feet	meters
 h) Lowest adjacent grade at lowest elevation of deck structural support 	or stairs, including		31.0	⊠ feet	meters
SECTION D - SURVEYOR, E	NGINEER, OR AR	CHITECT CERTIF	ICATIO	N	
This certification is to be signed and sealed by a land surv I certify that the information on this Certificate represents in statement may be punishable by fine or imprisonment und	my best efforts to inte er 18 U.S. Code, Se	erpret the data availa ection 1001.	able. I u	nderstand	that any false .
Were latitude and longitude in Section A provided by a lice	ensed land surveyor	? ⊠Yes □No		Check her	e if attachments.
Certifier's Name	License Number				111111
Ray R. Eshelman	22753			Till.	White North
Title PLS		9	1	J. J. P.	SIL 104 115
Company Name			-	14	ace :
Palmetto Corp of Conway			1	0	eal SE
Address 3873 Hwy 701 N			1	17/	And 22
City	State	ZIP Code		11,8	Rill
Conway	South Carolina	29526	7	.7/1	111111111
Signature B_125	Date 07-27-2022	Telephone (843) 716-6021	Ext.	:	
Copy all pages of this Elevation Certificate and all attachmen	its for (1) community	official, (2) insurance	agent/c	ompany, ar	nd (3) building owner.
Comments (including type of equipment and location, per	C2(e), if applicable)				
C2(e). A/C Unit					
			-	-	Form Page 2 of

ELEVATION CERTIFICATE

OMB No. 1660-0008 Expiration Date: November 30, 2022

IMPORTANT: In these spaces, copy the cor	FOR INSURANCE COMPANY USE		
Building Street Address (including Apt., Unit, \$ 4464 Old Buck Creek Rd	Policy Number:		
City Longs	State South Carolina	ZIP Code 29568	Company NAIC Number
SECT	ION G - COMMUNITY IN	FORMATION (OPTIONAL)
data in the Comments area below.)	on Certificate. Complete the content meters. Siken from other document ized by law to certify elevation E for a building locate	ation that has been signed ation information. (Indicate ed in Zone A (without a FEI	and sealed by a licensed surveyor, the source and date of the elevation MA-issued or community-issued BFE)
G4. Permit Number	G5. Date Permit Issue	ed G6.	Date Certificate of Compliance/Occupancy Issued
 G7. This permit has been issued for: G8. Elevation of as-built lowest floor (including of the building: G9. BFE or (in Zone AO) depth of flooding and G10. Community's design flood elevation: 	ng basement)	fe	et
Local Official's Name		Title	Datum
Community Name		Telephone	
Signature		Date	
Comments (including type of equipment and	location, per C2(e), if appl	licable)	
			Check here if attachments.
525 - 52 4000020	B 1 1	vious aditions	Form Page 4 of 6

BUILDING PHOTOGRAPHS

ELEVATION CERTIFICATE

Continuation Page

OMB No. 1660-0008 Expiration Date: November 30, 2022

IMPORTANT: In these space	FOR INSURANCE COMPANY USE Policy Number:		
Building Street Address (including Apt., Unit, Suite, and/or Bldg. No.) or P.O. Route and Box No. 4464 Old Buck Creek Rd			
City	State	ZIP Code	Company NAIC Number
Longs	South Carolina	29568	

If submitting more photographs than will fit on the preceding page, affix the additional photographs below. Identify all photographs with: date taken; "Front View" and "Rear View"; and, if required, "Right Side View" and "Left Side View." When applicable, photographs must show the foundation with representative examples of the flood openings or vents, as indicated in Section A8.




Photo Three Caption Left View Photo Taken 07-19-2022

Clear Photo Three



Photo Four Caption Right View Photo Taken 07-19-2022

Clear Photo Four

FEMA Form 086-0-33 (12/19)

Replaces all previous editions.

Form Page 6 of 6