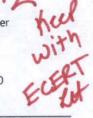
Horry County Government

Code Enforcement Department www.horrycounty.org



fermit 8691

Horry County Government & Justice Center 1301 Second Avenue / Suite 1D09 Conway, South Carolina 29526 Phone 843.915.5090 || Fax 843.915.6090



MEMO OF REVIEW FOR CORRECTNESS AND COMPLETION

In accordance with this community's participation in the National Flood Insurance Program's Community Rating System, all FEMA Elevation Certificates must be correct and complete. The attached Certificate has some incorrect items which are noted here.

	SECTION	A - PROPERT	Y INFORMA	ΓΙΟΝ	For Insurance Company Use:
A1. Building Owner's Name	Policy Number				
A2. Building Street Address (including Apt.,	Unit, Suite, and/or Bldg. N	No.) or P.O. Rou	e and Box No.		Company NAIC Number
City State ZIP Code					
A3. Property Description (Lot and Block Nur	nbers, Tax Parcel Numbe	er, Legal Descrip	ion, etc.)	the state	
A4. Building Use (e.g., Residential, Non-Res A5. Latitude/Longitude: Lat Long A6. Attach at least 2 photographs of the buil					□ NAD 1927 □ NAD 1983
 A7. Building Diagram Number A8. For a building with a crawl space or enc a) Square footage of crawl space or enc b) No. of permanent flood openings in enclosure(s) walls within 1.0 foot ab c) Total net area of flood openings in A d) Engineered flood openings? 	closure(s) he crawl space or ove adjacent grade	sq ft	a) Squa b) No. c walls c) Total	re footage of attac of permanent flood	openings in the attached garage ove adjacent grade openings in A9.b sq in
SECT	ION B - FLOOD INSU	RANCE RATE	MAP (FIRM)	INFORMATION	
B1. NFIP Community Name & Community N	umber B2. C	County Name			B3. State
B4. Map/Panel Number B5. Suffix	B6. FIRM Index Date	B7. FIRM Effective/Revi		B8. Flood Zone(s)	B9. Base Flood Elevation(s) (Zone AO, use base flood depth)
☐ FIS Profile ☐ FIRM ☐ 311. Indicate elevation datum used for BFE in 312. Is the building located in a Coastal Barrie Designation Date	Resources System (CBF	929 INAV RS) area or Othe		Other/Source: d Area (OPA)? []\	∕es □No
SECTIO	N C - BUILDING ELEV	ATION INFOR	MATION (SL	IRVEY REQUIR	ED)
 C1. Building elevations are based on: Construction *A new Elevation Certificate will be require C2. Elevations – Zones A1-A30, AE, AH, A (wind the second se	th BFE), VE, V1-V30, V (v ng diagram specified in Ite	e building is com with BFE), AR, A em A7. Vertical Datu	R/A, AR/AE, Al	R/A1-A30, AR/AH,	
COMMENTS: - LAG and HAG G	re above	the B	FE.	14	
Date of Review: 8-22-18 All elevation certificates shall be maintained		nmunity Offici	~		FM

U.S. DEPARTMENT OF HOMELAND SECURITY Federal Emergency Management Agency National Flood Insurance Program

.,

OMB No. 1660-0008 Expiration Date: November 30, 2018

0912

ELEVATION CERTIFICATE

Important: Follow the instructions on pages 1-9.

Copy all pages of this Elevation Certificate and all attachments for (1) community official, (2) insurance agent/company, and (3) building owner.

	SEC	TION A - PROPERTY	Y INFOR	MATION	Sector Sector	FOR INSU	RANCE COMPANY USE
A1. Building Owne 432 WOODLAND I		/				Policy Nur	nber:
A2. Building Street Box No. 501 SOUTHERN P		cluding Apt., Unit, Sui	te, and/o	r Bldg. No.) o	r P.O. Route and	Company	NAIC Number:
City MYRTLE BEA				State South C		ZIP Code 29579	
a second of the second second second second second		nd Block Numbers, Ta OREST; PIN# 418-01				c.)	
A4. Building Use (e.g., Resider	ntial, Non-Residential,	Addition	, Accessory,	etc.) RESIDEN	ITIAL	
A5 Latitude/Longi	tude: Lat. 3	3.7448266	Long7	78.945416	Horizonta	I Datum: 🗌 NAD	1927 🗙 NAD 1983
A6. Attach at least	2 photograp	hs of the building if th	e Certific	ate is being u	used to obtain floo	d insurance.	
AT. Building Diagr	am Number	5					
A8. For a building	with a crawls	pace or enclosure(s):			1		
a) Square foo	tage of craw	space or enclosure(s)		N/A sq ft		
b) Number of	permanent fle	ood openings in the c	rawlspace	e or enclosur	e(s) within 1.0 foo	t above adjacent g	rade N/A
c) Total net ar	ea of flood o	penings in A8.b	1	N/A sq ir	ı		
d) Engineered	l flood openii	ngs? 🗌 Yes 🗵 I	No				
A9. For a building	with an attacl	ned garage:		1			
a) Square foot			-	N/A sq f	1		
		ood openings in the a	ttached g	arage within	1.0 foot above ad	jacent grade N/A	-
		penings in A9.b		N/A so		A Real Property in	
d) Engineered			No				
u) Engineered	noou openii						
	SI	ECTION B - FLOOD	INSURA	NCE RATE	MAP (FIRM) INF	ORMATION	
B1. NFIP Commun HORRY COUNTY	and the second se	Community Number		B2. County HORRY	Name		B3. State South Carolina
B4. Map/Panel Number	B5. Suffix	B6. FIRM Index Date	Eff	RM Panel ective/ vised Date	B8. Flood Zone(s)	B9. Base Flood (Zone AO, u	Elevation(s) se Base Flood Depth)
45051C0680	н	08-23-1999	09-17-	2003	AE	24	
		Base Flood Elevation				d in Item B9:	<u> 139</u> 5
B11. Indicate elev	ation datum	used for BFE in Item I	B9: 🗙 N	IGVD 1929	NAVD 1988	Other/Source	:
B12. Is the buildin	g located in a	a Coastal Barrier Res	ources S	ystem (CBRS	6) area or Otherwi	se Protected Area	(OPA)? 🗌 Yes 🔀 No
Designation			CBRS				
S.C. S.S.							

ELEVATION CERTIFICATE				o. 1660-00 on Date: N)08 November 30, 201
MPORTANT: In these spaces, copy the c	orresponding information fro	om Section A.	FOR IN	SURANC	E COMPANY US
Building Street Address (including Apt., Unit 501 SOUTHERN PINES DRIVE	, Suite, and/or Bldg. No.) or P.	O. Route and Box No.	Policy I	Number:	
City MYRTLE BEACH	State South Carolina	ZIP Code 29579	Compa	INY NAIC N	Number
SECTION C - E	UILDING ELEVATION INFO	RMATION (SURVEY	REQUIRE	D)	
C1. Building elevations are based on: [*A new Elevation Certificate will be read		X Building Under Cons e building is complete.	truction*	- Finist	ned Construction
C2. Elevations – Zones A1–A30, AE, AH, Complete Items C2.a–h below accord	ing to the building diagram spe	ecified in Item A7. In Pue	erto Rico o	nly, enter	AR/AH, AR/AO. meters.
Benchmark Utilized: SC VRS	Vertical	Datum: CONVERTED W	ITH VERT	CON	
Indicate elevation datum used for the	38 Other/Source:				
Datum used for building elevations mu	ist be the same as that used to	or the BFE.	Che	eck the me	asurement used.
 Top of bottom floor (including base 	ement, crawlspace, or enclosu	re floor)	30.89	X feet	meters
b) Top of the next higher floor			N/A	feet	meters
6) Bottom of the lowest horizontal stru	uctural member (V Zones only		N/A	feet	meters
 Attached garage (top of slab) 			N/A	feet	meters
 Lowest elevation of machinery or e (Describe type of equipment and lo 	equipment servicing the buildin	g	27.50	🗙 feet	meters
1) Lowest adjacent (finished) grade n			27.66	X feet	meters
g) Highest adjacent (finished) grade			27.10	X feet	meters
h) Lowest adjacent grade at lowest e		dina			
structural support			N/A	feet	meters
SECTION D -	SURVEYOR, ENGINEER, C	R ARCHITECT CERT	IFICATIO	N	
This certification is to be signed and sealed I certify that the information on this Certific statement may be punishable by fine or im	ate represents my best efforts prisonment under 18 U.S. Coo	to interpret the data ava le, Section 1001.	ilable. I un	certify elev	ation information. that any false
Were latitude and longitude in Section A p	rovided by a licensed land sur	veyor? ⊠Yes □No		Check her	e if attachments.
Certifier's Name	License Numb	ber			MID11.
ERIC N. WILSON	29524		_	HY	CARO
Title REGISTERED PROFESSIONAL LAND SU	JRVEYOR		111	S	ACEL T
Company Name ROBERT A. WARNER & ASSOCIATES, II	NC.		HIIII	NO	COST OF
Address 726 8TH AVENUE NORTH				H	ere
City MYRTLE BEACH	State South Carolin	ZIP Code a 29577		1111	V. WILLIN
Signature	Date 7/17	18 Telephone (843) 626-6662	Ext.		
Copy all pages of this Elevation Certificate a	nd all attachments for (1) comm	unity official, (2) insurance	e agent/co	mpany, an	d (3) building own
Comments (including type of equipment an C2.e IS BASED ON THE PROPOSED HV					
JOB No. 180363					
			-	-	Form Page 2

ELEVATION CER	TIFICATE				. 1660-0008 n Date: November 30, 2018
		rresponding information fro			SURANCE COMPANY USE
Building Street Address 501 SOUTHERN PINE		Suite, and/or Bldg. No.) or P.C). Route and Box No		
City MYRTLE BEACH	/	State South Carolina	ZIP Code 29579	Compan	y NAIC Number
	SECTION E - BUILT	DING ELEVATION INFORM OR ZONE AO AND ZONE A	ATION (SURVEY (WITHOUT BFE)	NOT REQUIR	ED)
For Zones AO and A (w complete Sections A, B enter meters.	vithout BFE), complete 3,and C. For Items E1-	e Items E1–E5. If the Certificat E4, use natural grade, if avail	e is intended to suppable. Check the mea	port a LOMA or asurement user	r LOMR-F request, d. In Puerto Rico only,
the highest adjace a) Top of bottom f	ent grade (HAG) and the floor (including baseme	owing and check the appropria le lowest adjacent grade (LAG ent,	i).		
	floor (including baseme	ent,	[feet []		bove or below the HAG.
crawlspace, or	r enclosure) is		[feet []	_	bove or below the LAG.
E2. For Building Diagra the next higher floo the diagrams) of th	or (elevation C2.b in	ent flood openings provided in	Section A Items 8 a		ages 1–2 of Instructions), bove or \Box below the HAG.
E3. Attached garage (t					bove or below the HAG.
E4. Top of platform of servicing the build	machinery and/or equi	ipment	[feet]	meters 🗌 at	bove or below the HAG.
E5. Zone AO only: If n	no flood depth number i	is available, is the top of the b	ottom floor elevated	in accordance	with the community's
	SECTION F - PROPE	RTY OWNER (OR OWNER'S	REPRESENTATIV	E) CERTIFICA	TION
The property owner or community-issued BFE	owner's authorized rep E) or Zone AO must sig	presentative who completes S on here. The statements in Se	ections A, B, and E t ctions A, B, and E a	for Zone A (with re correct to the	hout a FEMA-issued or e best of my knowledge.
Property Owner or Own	mer's Authorized Repre	esentative's Name		And the	
Address		City	'	State	ZIP Code
Signature		Dat	e	Telephone	State State
Comments					
					Check here if attachments.

p

ELEVATION CERTIFICATE		OMB No. 1660-0008 Expiration Date: November 30, 2018				
IMPORTANT: In these spaces, copy the	FOR INSU	FOR INSURANCE COMPANY USE				
Building Street Address (including Apt., Ur 501 SOUTHERN PINES DRIVE	nit, Suite, and/or Bldg. No.) or P.O. F	Route and Box No.	Policy Num	iber:		
City MYRTLE BEACH	Company N	NAIC Number				
SE	ECTION G - COMMUNITY INFORM	ATION (OPTIONAL	_)			
The local official who is authorized by law Sections A, B, C (or E), and G of this Elev used in Items G8–G10. In Puerto Rico onl G1.	vation Certificate. Complete the appli	icable item(s) and si	ign below. Cheo	ck the measurement		
engineer, or architect who is aut data in the Comments area belo	thorized by law to certify elevation in ow.)	formation. (Indicate	the source and	date of the elevation		
G2. A community official completed or Zone AO.	Section E for a building located in Ze	one A (without a FE	MA-issued or c	ommunity-issued BFE)		
G3. The following information (Items	s G4–G10) is provided for community	y floodplain manage	ment purposes	i.		
G4. Permit Number	G5. Date Permit Issued	G6.		Date Certificate of Compliance/Occupancy Issued		
 G7. This permit has been issued for: G8. Elevation of as-built lowest floor (inclosing) G9. BFE or (in Zone AO) depth of flooding G10. Community's design flood elevation: 	ng at the building site:	[] fe	eet meters eet meters eet meters	Datum Datum Datum		
Local Official's Name	Title		3			
Community Name	Telepi	hone		Sec. or		
Signature	Date					
Comments (including type of equipment a	nd location, per C2(e), if applicable)					
			Cr	neck here if attachments		

ELEVATION CERTIFICATE

BUILDING PHOTOGRAPHS

See Instructions for Item A6.

OMB No. 1660-0008 Expiration Date: November 30, 2018

IMPORTANT: In these	spaces, copy the	corresponding information fr	om Section A		FOR INSURANCE COMPANY USE
Building Street Addres 501 SOUTHERN PINE		it, Suite, and/or Bldg. No.) or P	.O. Route and	Box No.	Policy Number:
City MYRTLE BEACH	1	State South Carolina	ZIP Code 29579	/	Company NAIC Number

If using the Elevation Certificate to obtain NFIP flood insurance, affix at least 2 building photographs below according to the instructions for Item A6. Identify all photographs with date taken; "Front View" and "Rear View"; and, if required, "Right Side View" and "Left Side View." When applicable, photographs must show the foundation with representative examples of the flood openings or vents, as indicated in Section A8. If submitting more photographs than will fit on this page, use the Continuation Page.




Photo One Caption FRONT

Clear Photo One




Photo Two Caption REAR

FEMA Form 086-0-33 (7/15)

Replaces all previous editions.

Clear Photo Two

Form Page 5 of 6

Building Street Address (including Apr., Unit, Suite, and/or Bidg, No.) or P.O. Route and Box No. Policy Number: City SOUTHERN PINES DRIVE State 21P Code Company NAIC Number: City MTRTLE BEACH State 23P 79 Company NAIC Number: If submitting more pholographs than will fill on the preceding page, aftic the additional pholographs below. Here, the opplead property and "Rear View" and	Building Street Address (in		esponding information f	0	FOR INCURATION CONDUCTION			
	501 SOUTHERN PINES D City	cluding Apt., Unit, S	IMPORTANT: In these spaces, copy the corresponding information from Section A.					
<text></text>		Building Street Address (including Apt., Unit, Suite, and/or Bldg. No.) or P.O. Route and Box No. 501 SOUTHERN PINES DRIVE						
<text><image/><image/><image/></text>	WINTEL DEACH	1			Company NAIC Number			
Photo Three Caption LEFT Clear Photo Image: Clear Photo Image: Clear Photo Image: Clear Photo Image: Clear Photo Image: Photo Photo Pioner Image: Clear Photo	with date taken "Front	View" and "Rear	View": and, if required,	"Right Side View" and	"Left Side View." When applicable			
Photo Three Caption LEFT Clear Photo Image: Clear Photo Image: Clear Photo Image: Clear Photo Image: Clear Photo Image: Photo Photo Pioner Image: Clear Photo								
Photo Three Caption LEFT Clear Photo Image: Clear Photo Image: Clear Photo Image: Clear Photo Image: Clear Photo Image: Photo Photo Pioner Image: Clear Photo		R						
Photo Foor Caption RGHT	Photo Three Caption LEF	r	Photo Three	e 07	/13/2018 Clear Photo T			
Photo Four Caption RIGHT Clear Photo		and the second	See . w.	Nor Park 1				
Photo Four Caption RIGHT Clear Photo								
Photo Four Caption RIGHT Clear Photo				07	/13/2018			
		and the second s	Photo Fou	ır				
	Photo Four Caption RIGI	нт			Clear Photo I			