#### Horry County Government

Code Enforcer ant Department www horrycounty.org



Horry County Government & Justice Center 1301 Second Avenue / Suite 1D09 Conway, South Carolina 29526

Phone 843.915.5090 || Fax 843.915.6090

board Landing

#### MEMO OF REVIEW FOR CORRECTNESS AND COMPLETION

In accordance with this community's participation in the National Flood Insurance Program's Community Rating System, all FEMA Elevation Certificates must be correct and complete. The attached Certificate has some incorrect items which are noted here.

	SECTION A - PROPERTY INFORMATION	For Insurance Company Use:	
A1. Building Owner's	ame	Policy Number	
A2. Building Street A	ress (including Apt., Unit, Suite, and/or Bldg. No.) or P.O. Route and Box No.	Company NAIC Number	
Onway S	ate ZIP Code		
A3. Property Descript	n (Lot and Block Numbers, Tax Parcel Number, Legal Description, etc.)		
A5. Latitude/Longitud A6. Attach at least 2 : A7. Building Diagram A8. For a building with	otographs of the building if the Certificate is being used to obtain flood insurance.    umber a crawl space or enclosure(s), provide A9. For a building with an attached	ed garage, provide:	
b) No. of permai enclosure(s)	b) No. of permanent flood openings in the crawl space or alls within 1.0 foot above adjacent grade walls within 1.0 foot above of flood openings in A8.b sq in c) Total net area of flood openings in A8.b	penings in the attached garage ve adjacent grade sq in	
- Linguiscorea ii	SECTION B - FLOOD INSURANCE RATE MAP (FIRM) INFORMATION	ga: Lifes Life	
B1. NFIP Community		33. State	
B4. Map/Panel Num	B5. Suffix B6. FIRM Index B7. FIRM Panel B8. Flood Effective/Revised Date Zone(s)	B9. Base Flood Elevation(s) (Zone AO, use base flood depth)	
☐ FIS Profile	of the Base Flood Elevation (BFE) data or base flood depth entered in Item B9.    FIRM		
12. Is the building locallo  Designation Date	d in a Coastal Barrier Resources System (CBRS) area or Otherwise Protected Area (OPA)?	□Yes □	
Designation Date			
	SECTION C - BUILDING ELEVATION INFORMATION (SURVEY REQUIRE	ED)	
C2. Elevations – Zones Items C2.a-h below Benchmark Utilized	tificate will be required when construction of the building is complete.  1-A30, AE, AH, A (with BFE), VE, V1-V30, V (with BFE), AR, AR/A, AR/AE, AR/A1-A30, AR/AH, according to the building diagram specified in Item A7.  Vertical Datum  um used for the elevations in items a) through h) below.   NGVD 1929  NAVD 1988  O		
COMMENTS:	toldress Zip code in Section A, pg 1 did 3 p code. Corrected B7 date.	not	
Date of Review:	4-20 Community Official: CFI	M	

U.S. DEPARTMENT OF HOMELAND SECURITY

Federal Emergency Management Agency National Flood Insurance Program

11354 7H33 12/10/2

OMB No. 1660-0008

Expiration Date: November 30, 2022

# **ELEVATION CERTIFICATE**

Important: Follow the instructions on pages 1-9.

Copy all pages of this Elevation Certificate and all attachments for (1) community official, (2) insurance agent/company, and (3) building owner.

	SEC	TION A - PROPERT	YINFORMATION		FOR INSU	RANCE COMPANY USE
A1. Building Corner's Name					Policy Num	iber:
H AND H CONS		Laurence de la constitución de l				
A2. Building Sine Box No. 173 BOARD LAN		cluding Apt., Unit, Su	ite, and/or Bldg. No.	) or P.O. Route an	Company N	NAIC Number:
City	IDING CIRCLI	-	State		710 0-4-	
CONWAY				Carolina	ZIP Code 29529	
A3. Property Des	cription (Lot a	and Block Numbers, 1				
the second second second second		ATES, PIN 298-10-03		The state of the s		
A4. Building Use	(e.g., Resider	ntial, Non-Residential	, Addition, Accessor	y, etc.) RESIDEN	TIAL	
A5. Latitude/Long	gitude: Lat. 3	33.53'49.71"	Long. 78.53'49.52	" Horizon	tal Datum: NAD	1927 NAD 1983
A6. Attach at lea	st 2 photograp	hs of the building if t	he Certificate is being	g used to obtain flo	ood insurance.	
A7. Building Diag	ram Number	1B				
A8. For a building	with a crawls	space or enclosure(s)	:			. 115 6 7 7
a) Square to	otage of craw	space or enclosure(s	3)	NA sq ft		
b) Number o	permanent flo	ood openings in the	crawlspace or enclos	ure(s) within 1.0 fo	oot above adjacent gra	ade NA
c) Total ne	erea of flood o	penings in A8.b	NA SO	in		
d) Engineers	ed flood openia	ngs? 🗌 Yes 🔯	No			
A9. For a building	with an attack	hed garage:				
a) Square to	tage of attack	ned garage	734+- S0	ft		
		ood openings in the a			diacent grade, NA	
		penings in A9.b			MA MA	
			NA 1	ed in		
d) Engineere	d flood openin	ngs? 🗌 Yes 🔀	No			
	SE	ECTION B - FLOOD	INSURANCE RAT	E MAP (FIRM) IN	FORMATION	
B1. NFIP Comm		Community Number	B2. Coun			B3. State
HORRY COUNT	Y 450104		HORRY			South Carolina
B4. Map/Panel Number	B5. Suffix	B6. FIRM Index Date	B7. FIRM Panel Effective/ Revised Date	B8. Flood Zone(s)	B9. Base Flood E (Zone AO, us	levation(s) e Base Flood Depth)
45051C0370	н	9-17-2003	3-30-2006	AE	17	
FIS Prof	e 🔀 FIRM	Base Flood Elevation Community Dete	rmined Other/Se	ource:		
DIT. INDICATE 818	auon datum u	ised for BFE in Item I	89: X NGVD 1929	☐ NAVD 1988	Other/Source:	
B12. Is the build	g located in a	Coastal Barrier Res	ources System (CBF	(S) area or Otherw	rise Protected Area (C	OPA)? ☐ Yes ☑ No
Designation	Date:		CBRS OPA			- 1
EMA Form 086.0	7 (42)40)			- America		

111354

# **ELEVATION CERTIFICATE**

OMB No. 1660-0008 Expiration Date: November 30, 2022

IMPORTANT: In these spaces, copy the corresponding information from Section A.			FOR INSURANCE COMPANY USE			
Building Street / 173 BOARD LA		Suite, and/or Bldg. No.) or P.O. Ro	oute and Box No.	Policy N	umber;	
ity State ZIP Code			Compar	y NAIC	Number	
CONWAY South Carolina 29526						
	SECTION C - BU	ILDING ELEVATION INFORMA	TION (SURVEY R	REQUIRED	))	
*A new Ele	vation Certificate will be requ	ired when construction of the build				hed Construction
Complete	ems C2.a-h below according	(with BFE), VE, V1–V30, V (with E g to the building diagram specified	in Item A7. In Puer	R/AE, AR/A nto Rico on	1–A30, ly, enter	AR/AH, AR/AO. meters.
	Utilized: GPS	Vertical Datum				
		evations in items a) through h) belo	ow.			
	GVD 1929 NAVD 1988	Other/Source:	nee			
Datum use	noi building dievations mus	t be the same as that used for the	BrE.	Chec	k the me	easurement used.
a) Top of b	ottom floor (including basem	ent, crawispace, or enclosure floo	r)	33.1	<b>d</b> feet	meters
	e next higher floor			NA [	feet	meters
		tural member (V Zones only)		NA [	feet	meters
	garage (top of slab)	The state of the s			feet	meters
e) Lowest		uipment servicing the building			of feet	meters
	djacent (finished) grade ne			30.0	a feet	☐ meters
	adjacent (finished) grade ne				feet	☐ meters
h) Lowest		vation of deck or stairs, including			feet	☐ meters
		URVEYOR, ENGINEER, OR AR	OUTTOT OFFI		۵ ,۰۰۰	
statement may	a punishable by fine or impr	by a land surveyor, engineer, or are a represents my best efforts to inte isonment under 18 U.S. Code, Sec rided by a licensed land surveyor?	rpret the data availaction 1001.	able. I und	erstand	vation information. that any false se if attachments.
Certifier's Name		License Number				
JAN K. DALE		L-12236		1	TH	CARO
PROFESSIONA	LAND SURVEYOR			1/8	DOF!	SSIONE
Company Name				47		12236  ☆
Address			100 100 100	- 11	E	3/
891 COPAS RO	AD			1	X S	SURVE 4
City SHALLOTTE	, 0	State North Carolina	ZIP Code 28470		AN	r. DAL
Signature	K Wale	Date 12-8-20	Telephone 910 754 4477	Ext.		
Copy all pages of	this Elevation Certificate and	all attachments for (1) community of	fficial, (2) insurance	agent/com	pany, an	d (3) building owne
Comments (inclu	ing type of equipment and le	ocation, per C2(e), if applicable)				

111324

# **ELEVATION CERTIFICATE**

OMB No. 1660-0008 Expiration Date: November 30, 2022

MPORTANT: In these spaces, copy the corresponding information from Section A.				FOR INSURANCE COMPANY USE		
Building Street Andre	ess (including Apt., Unit, Suite, and/or Bldg. No.) or	ox No.	Policy Number:			
173 BOARD LANDI	NG CIRCLE					
City	State	ZIP Code		Company NAIC Number		
CONWAY	South Carolina	29526	-			
	SECTION E - BUILDING ELEVATION INFO FOR ZONE AO AND ZON			REQUIRED)		
For Zones AO and A complete Sections A, enter meters.	(without BFE), complete Items E1–E5. If the Certifi, B,and C. For Items E1–E4, use natural grade, if a	icate is intended to vailable. Check the	support a e measurer	LOMA or LOMR-F reques ment used. In Puerto Rico	et, only,	
the highest adjac	on information for the following and check the appro- cent grade (HAG) and the lowest adjacent grade (L on floor (including basement,	priate boxes to she .AG).	ow whether	the elevation is above or	below	
crawlspace,	or enclosure) is	[feet	meters	above or Delow	v the HAG.	
crawlspage,	m floor (including basement, or enclosure) is	[feet	meters	s above or below	v the LAG.	
E2. For Building Dia	grams 6–9 with permanent flood openings provided floor (elevation C2.b in	in Section A Item	s 8 and/or	9 (see pages 1-2 of Instru	uctions),	
the diagrams) of	f the building is	feet	meters	s above or below	the HAG.	
E3. Attached garage	(top of slab) is	[] feet	meters	above or below	the HAG.	
E4. Top of platform of servicing the but	of machinery and/or equipment	Teet	meters	s above or below	the HAG	
	f no flood depth number is available, is the top of th				Parties and the same	
floodplain mana	gement ordinance? Yes No Unkno	own. The local off	icial must c	ertify this information in S	ection G.	
*	SECTION F - PROPERTY OWNER (OR OWNE	R'S REPRESENT	ATIVE) CE	RTIFICATION		
The property owner (	or owner's authorized representative who completes				and or	
community-issued Bl	FE) or Zone AO must sign here. The statements in	Sections A. B. and	E are corr	ect to the best of my know	viedge.	
Property Owner O	wher's Authorized Representative's Name	- helphone				
Position and the constraint of						
Address		City	Sta	ate ZIP Co	ode	
Signature		Date	Tel	ephone		
Comments						
	E HEALTH A CONTRACTOR					
	F. LORDE C. C.					
	First Land Control of the Control of					
				Check here if atta	chments.	

111354 JH33

# **ELEVATION CERTIFICATE**

OMB No. 1660-0008 Expiration Date: November 30, 2022

IMPORTANT: In these spaces, copy the corre	FOR INSURANCE COMPANY USE		
Building Street Andress (including Apt., Unit, St 173 BOARD LANDING CIRCLE	uite, and/or Bldg. No.) or P.	O. Route and Box No.	Policy Number:
City	State	ZIP Code	Company NAIC Number
CONWAY	South Carolina	29526	04
SECTIO	N G - COMMUNITY INFO	RMATION (OPTIONAL)	
The local official who is authorized by law or or Sections A, B, C (or E), and G of this Elevation used in Items G8-G10. In Puerto Rico only, en G1.  The information in Section C was takengineer, or architect who is authorized the comments area below.)  G2. A community official completed Section Zone AO.  G3. The following information (Items G4-	Certificate. Complete the a ter meters.  en from other documentation ed by law to certify elevation on E for a building located	on that has been signed an information. (Indicate to	and sealed by a licensed surveyor, the source and date of the elevation  MA-issued or community-issued BFE)
G4. Permit Number	G5. Date Permit Issued		Date Certificate of Compliance/Occupancy Issued
G7. This permit has been issued for:  G8. Elevation of as-built lowest floor (including of the building):			t meters Datum
G9. BFE or (in Zone AO) depth of flooding at G10. Community's design flood elevation:  Local Official's Name	the building site:	fee	t meters Datum
Community Name	Te	lephone	
Signature	Da	ite	
Comments (including type of equipment and loc	ation, per C2(e), if applicab	ole)	☐ Check here if attachments.

#### **BUILDING PHOTOGRAPHS**

111354

**ELEVATION CERTIFICATE** 

See Instructions for Item A6.

OMB No. 1660-0008 Expiration Date: November 30, 2022

IMPORTANT: In these spaces,	FOR INSURANCE COMPANY USE Policy Number:		
Building Street Address (including 173 BOARD LANDING CIRCLE			
City	State	ZIP Code	Company NAIC Number
CONWAY	South Carolina	29526	

If using the Elevation Certificate to obtain NFIP flood insurance, affix at least 2 building photographs below according to the instructions for Item A6. Identify all photographs with date taken; "Front View" and "Rear View"; and, if required, "Right Side View" and "Left Side View" When applicable, photographs must show the foundation with representative examples of the flood openings or vents, as indicated in Section A8. If submitting more photographs than will fit on this page, use the Continuation Page.



Photo One Capt on FRONT VIEW 12-8-20




Photo Two Capt on REAR VIEW 12-8-20

#### **BUILDING PHOTOGRAPHS**

111350

**ELEVATION CERTIFICATE** 

Continuation Page

OMB No. 1660-0008 Expiration Date: November 30, 2022

IMPORTANT: In these spaces, co	FOR INSURANCE COMPANY USE		
Building Street Address (including 173 BOARD LANDING CIRCLE	Policy Number:		
City	State	ZIP Code	Company NAIC Number
CONWAY	South Carolina	29526	

If submitting more photographs than will fit on the preceding page, affix the additional photographs below. Identify all photographs with: date taken; "Front View" and "Rear View"; and, if required, "Right Side View" and "Left Side View." When applicable, photographs must show the foundation with representative examples of the flood openings or vents, as indicated in Section A8.




Photo Three Caption RIGHT SIDE VIEW 12-8-20




Photo Four Caption LEFT SIDE VIEW 12-8-20